November 2018

Environmental and Social Impact Assessment (ESIA) Report (Including ESMP)

West Bengal Major Irrigation and Flood Management Project (WBMIFMP)

(Funded by The World Bank)

SPMU- WBMIFMP Irrigation & Waterways Directorate Government of West Bengal India

Table of Contents

ABBREVIATIONSI		
EXECUTIV	E SUMMARY	I
CHAPTER	1: INTRODUCTION	1
1.1	Basin Features	1
1.2	SALIENT FEATURES OF DAMODAR VALLEY CORPORATION	2
1.3	DRAINAGE SYSTEM	3
1.4	RESERVOIRS ON DAMODAR RIVER	4
1.5	IRRIGATION SYSTEM	4
1.6	FLOOD IN LOWER DAMODAR	4
1.7	JUSTIFICATION OF THE PROJECT	4
1.7.1	Dilapidated Irrigation Structures	4
1.7.2	Affected Canal Lining	5
1.7.3	Occurrence of Flood	5
1.8	NEED OF THE PROJECT	6
1.9	OBJECTIVE OF THE ESIA REPORT	6
1.10	LEGAL AND PLANNING CONTEXT OF ESIA	7
1.11	GENERAL APPROACH TO ESIA PREPARATION	8
1.11.		
1.11.	2 ESIA Methodology	8
1.12	PROJECT AFFECTED AREA	
1.13	SCOPE OF ESMP OF THE PROJECT	
1.14	STRUCTURE OF THE REPORT	14
CHAPTER	2: BRIEF PROJECT DESCRIPTION	15
2.1	Project Background	15
2.2	HISTORY OF FLOOD EVENTS	15
2.3	IMPLEMENTATION OF FLOOD MANAGEMENT	16
2.4	PERFORMANCE OF DAMODAR VALLEY RESERVOIRS IN FLOOD MODERATION	16
2.5	FLOOD MANAGEMENT APPROACH IN THE LOWER VALLEY	16
2.6	LESSONS LEARNT FOR FLOOD MANAGEMENT	
2.7	DRAINAGE CONGESTION	
2.7.1	Congestion due to Heavy Flow	
2.7.2	Cross Bunds	
2.7.3	Water Logging in the Streams	
2.7.4	River Bank Erosion & its Control	
2.8	OBJECTIVE OF WBMIFMP	
2.9	PROJECT LOCATION	
2.10	PROJECT COMPONENTS	
2.11	PROJECT COST	
CHAPTER	3: LEGAL AND REGULATORY COMPLIANCE	27
3.1	SOCIAL POLICIES AND REGULATIONS	
3.1.1	Long d Association Delate d Ast (Delian	24
	Land Acquisition Related Act / Policy	
3.1.2		

3.2	World Bank Safeguard Policies	36
CHAPTER 4	4: ENVIRONMENTAL AND SOCIAL BASELINE	38
4.1	INTRODUCTION	. 38
4.2	DATA COLLECTION	. 38
4.3	PRIMARY BASELINE DATA	. 38
4.4	Physical Environment	. 38
4.4.1	1 Physiography	. 38
4.4.2	2 Agroclimatic Zone	. 42
4.4.3	3 Geology	. 43
4.4.4	1 Earthquake Zone	. 44
4.4.5		
4.5	GROUND WATER UTILIZATION	
4.6	Use of Drip and Sprinkler Irrigation Systems	
4.7	ENVIRONMENTAL FLOW	-
4.8	Land Use & Land Cover	
4.9	SOIL QUALITY	
4.10	SEDIMENT QUALITY	
4.10.		
4.10.		
4.10.		
4.11		
4.12	Ambient Noise Quality	
4.13		
4.14	GROUND WATER AVAILABILITY	
4.15	GROUND WATER QUALITY	
4.16	SENSITIVE RECEPTORS IN PROJECT AREA	
4.17 <i>4.17</i> .	BIOLOGICAL ENVIRONMENT	
4.17. 4.17.	,	
4.17.	-	
4.17.	-	
4.17.		
4.17.	,	
4.17.		
4.17.	5,	
4.17.		
	.10 Farming Practices	
	.11 Nutrient Management	
	.12 Pest Management	
4.18	Social Environment	
4.18.		
4.18.		
4.18.		
4.18.		
4.18.		
4.18.		
4.18.	-	
4.18.	.8 Livelihood	. 79

4.18	9 Operational Holding	79
4.18	10 Water User Association / Chalk Committee	
CHAPTER	5: ANALYSIS OF ALTERNATIVE	82
5.1	PROJECT DEVELOPMENT ALTERNATIVES.	
5.2	LOCATIONAL ALTERNATIVE	
5.3	TECHNICAL ALTERNATIVES	
5.4	POST IMPLEMENTATION BENEFIT	
CHAPTER	6: POTENTIAL ENVIRONMENTAL AND SOCIAL IMPACTS AND MITIGATION	96
6.1	INTRODUCTION	
6.2	APPROACH AND METHODOLOGY	
6.2.1	Criteria for Determining degree of Importance of Impacts	
6.2.2	Environmental Screening	
6.2.3	Categorization of Components	
6.2.4	Categorisation of Project Aspects	97
6.3	SCREENING OF ENVIRONMENTAL & SOCIAL IMPACTS	
6.4	AVOIDANCE PRINCIPLES	
6.5	IMPACTS AND MITIGATIONS	
6.5.1	Impacts During Design & Pre-Constructional Phase:	
6.5.2	Impact on National Parks/Wildlife Sanctuary	
6.5.3	Impacts During Construction Phase	
6.5.4	Impact on Fishers and Fishery Activity	
6.5.5	Impact on Environmental flow	
6.5.6	Generic Impact Mitigation Measures	
6.6	GENERIC MITIGATION MEASURES	
CHAPTER	7: ENVIRONMENTAL AND SOCIAL MANAGEMENT PLAN (ESMP)	
7.1	OVERVIEW OF ENVIRONMENTAL AND SOCIAL MANAGEMENT PLANS (ESMPS)	
7.2	MITIGATION MEASURES SPECIFIC TO EACH ACTIVITY TYPE	
7.3	WASTE MANAGEMENT PLAN	
7.3.1	Construction and Demolition Waste Management Plan	
7.3.2	P Hazardous Waste Management Plan	139
7.3.3	Desilted Waste Management Plan	141
7.4	GENERIC WASTE MANAGEMENT PLAN	
7.5	LABOUR INFLUX AND CONSTRUCTION WORKERS' CAMP MANAGEMENT PLAN	
7.5.1	Workers' Camp Management Plan	146
7.5.2	Gender based violence	151
7.6	MITIGATION MEASURES AND MANAGEMENT PLAN FOR CONSTRUCTION RELATED ISSUES	
CHAPTER	8: TRIBAL PEOPLE'S PLANS (TPP)	
8.1	INTRODUCTION	
8.2	ST POPULATION IN PROJECT LOCATIONS	
8.3	ECONOMIC CONDITION OF TRIBAL	
8.4	OBJECTIVE OF TPP	
8.5	KEY PRINCIPLES OF TRIBAL INCLUSION	
8.6	INCLUSION OF TRIBAL IN PROJECT ACTIVITIES	
8.7	IMPLEMENTATION ARRANGEMENT	
8.8	MONITORING AND EVALUATION	

9:	PEST MANAGEMENT PLAN	161
THE \	Vorld Bank Operational Guidelines	
OBJE	CTIVES OF IPM PLAN	162
SALIE	NT FEATURES OF THE PROJECT APPROACH	162
INTEG	RATED PEST MANAGEMENT APPROACH	162
IDENT	TFICATION PROCESS	163
Asses	SSMENT OF ECONOMIC THRESHOLD LEVEL	163
Pest	and Disease Surveillance	163
ΜΑΙΟ	PR ACTIVITIES UNDER IPM STRATEGY	164
Asso	ciated Risks and Mitigation Measures	164
CRITE	RIA FOR PESTICIDE SELECTION AND USE	165
Pesti	cide Storage, Handling and Disposal	165
.1	Precautionary Measures	165
.2	Storage	165
.3	Transportation	165
.4	Disposal System	165
Сара	CITY BUILDING ON IPM	166
PMP	IMPLEMENTATION ARRANGEMENT	166
Mon	itoring and Supervision	166
10:	ENVIRONMENTAL AND SOCIAL MONITORING PLAN	168
Mon	ITORING OF STATUTORY COMPLIANCES	
Envir	RONMENT AND SOCIAL ASPECTS TO BE MONITORED	168
.1	Water Quality	169
.2	Ambient Air Quality (AAQ) Monitoring	169
.3	Ambient Noise Level Monitoring	
.4	Soil Quality	169
.5	Sediment Quality	169
.6	Erosion Control Measures	170
.7	Flora and Fauna	170
.8	Compensatory Afforestation and Plant Survival Rate	170
.9	Construction Camp Management	
.10	Waste Management and Debris Removal	170
.11	Site Restoration	170
.12	Resettlement and Compensation for Asset Acquisition	170
.13	Livelihood Restoration of PAFs / PAPs	170
.14	Safety at Works	
.15	Living Standard of Workers	
.16	Employment of Local Population	
.17	Gender Participation in Works	171
.18	HIV/AIDS Awareness Program	171
.19	Dam Safety	
BUDG	ET FOR ENVIRONMENTAL MONITORING	187
Repo	RTING SYSTEM OF ENVIRONMENTAL AND SOCIAL MONITORING	
Mid-	TERM AND END-TERM AUDIT	
11:	STAKEHOLDER CONSULTATION	190
Appr	OACH	
.1		
	THE V OBJEC SALIE INTEG IDENT ASSES PEST. MAJC ASSO CRITE PESTI .1 .2 .3 .4 CAPA PMP MON 10: MON 10: .1 .2 .3 .4 .2 .3 .4 .2 .3 .4 .5 .6 .7 .8 .9 .10 .11 .12 .13 .12 .13 .14 .15 .16 .17 .18 .19 BUDG REPO MID- 11: APPR	THE WORLD BANK OPERATIONAL GUIDEUINES OBJECTIVES OF IPM PLAN SALIENT FEATURES OF THE PROJECT APPROACH IDENTIFICATION PEST MANAGEMENT APPROACH IDENTIFICATION PROCESS ASSESSMENT OF ECONOMIC THRESHOLD LEVEL. PEST AND DISEASE SURVEILLANCE. MAJOR ACTIVITIES UNDER IPM STRATEGY. ASSOCIATED RISKS AND MITIGATION MEASURES CATTERIA FOR PESTICIDE SELECTION AND USE PESTICIDE STORAGE, HANDLING AND DISPOSAL. PESTICIDE STORAGE, HANDLING AND DISPOSAL. PESTICIDE STORAGE, HANDLING AND DISPOSAL. <i>Thresportation</i> . <i>Capacity Bulloting of System</i> CAPACITY BULLDING ON IPM. PMP IMPLEMENTATION ARRANGEMENT MONITORING AND SUPERVISION. 10: ENVIRONMENTAL AND SOCIAL MONITORING PLAN MONITORING OF STATUTORY COMPLIANCES. ENVIRONMENT AND SOCIAL ASPECTS TO BE MONITORED <i>11: Water Quality</i> <i>23: Storage</i> <i>24: Solid Quality</i> <i>25: Sediment Quality (AAQ) Monitoring</i> <i>34: Ambient Air Quality (AAQ) Monitoring</i> <i>35: Sediment Quality</i> <i>36: Erosion Control Measures</i> <i>37: Flora and Fauna</i> <i>36: Compensatory Afforestation and Plant Survival Rate</i> . <i>37: Flora and Fauna</i> <i>38: Compensatory Afforestation of PAFs / PAPs</i> <i>39: Dam Sofety att Corel Population</i> <i>31: Site Restoration of PAFs / PAPs</i> <i>31: Site Restoration of PAFs / PAPs</i> <i>31: Livelihood Restoration of PAFs / PAPs</i> <i>31: Site Restoration in Works</i> <i>33: HUV/AIDS Awareness Program</i> <i>34: HUV/AIDS Awareness Program</i> <i>34: Dom Sofety</i> <i>34: Store Construction Computation</i> . <i>35: Living Standard of Workers</i> <i>35: Living Standard of Workers</i> <i>36: Living Standard of Workers</i> <i>37: Flora And END</i> <i>39: Dam Sofety</i> <i>30: Theory Prometer Consultation</i> . <i>31: StakeHOLDER CONSULTATION</i> <i>34: ApproACH</i>

11.1	1.2 Consultation with Potential PAFs / PAPs:	
11.1	1.3 Focus Group Discussion	
11.1	1.4 Consultation Meeting with Govt. Departments	
11.2	STAKEHOLDER'S CONCERNS / OPINION	
11.3	OPINION CATEGORIZATION	
11.4	ISSUES ADDRESSED IN ESMP	
11.5	INFORMATION DISCLOSURE	
CHAPTER	R 12: CAPACITY BUILDING	
12.1	Strategy for Capacity Building	
12.2	CAPACITY BUILDING PLAN	203
12.2		
CHAPTER		
	R 13: GRIEVANCE REDRESSAL MECHANISM	
CHAPTER	R 13: GRIEVANCE REDRESSAL MECHANISM	205 TION OF ESMP207
CHAPTER CHAPTER	R 13: GRIEVANCE REDRESSAL MECHANISM R 14: INSTITUTIONAL ARRANGEMENT FOR IMPLEMENTA PROJECT MANAGEMENT CONSULTANT (PMC)	205 TION OF ESMP
CHAPTER CHAPTER 14.1	R 13: GRIEVANCE REDRESSAL MECHANISM R 14: INSTITUTIONAL ARRANGEMENT FOR IMPLEMENTA PROJECT MANAGEMENT CONSULTANT (PMC)	205 TION OF ESMP
CHAPTER CHAPTER 14.1 <i>14.1</i>	R 13: GRIEVANCE REDRESSAL MECHANISM R 14: INSTITUTIONAL ARRANGEMENT FOR IMPLEMENTA PROJECT MANAGEMENT CONSULTANT (PMC)	205 TION OF ESMP
CHAPTER CHAPTER 14.1 14.1 14.1	R 13: GRIEVANCE REDRESSAL MECHANISM R 14: INSTITUTIONAL ARRANGEMENT FOR IMPLEMENTA PROJECT MANAGEMENT CONSULTANT (PMC)	205 TION OF ESMP
CHAPTER CHAPTER 14.1 14.1 14.1 14.2	R 13: GRIEVANCE REDRESSAL MECHANISM R 14: INSTITUTIONAL ARRANGEMENT FOR IMPLEMENTA PROJECT MANAGEMENT CONSULTANT (PMC)	205 TION OF ESMP

List of Table

Table 1: Basin Specification	2
Table 2: DVC and its Achievements	2
Table 3: Irrigation Structures	5
Table 4: Canal lining	5
Table 5: Surface irrigation potential and utilized in project districts (considering project blocks only)	6
Table 6: Project activity wise assessment area	13
Table 7: Flood Moderation from Upstream Dam of Damodar	16
Table 8: Sub-Components/Activities under Irrigation Management	20
Table 9: Sub-Components/Activities under Irrigation Modernization	21
Table 10: Sub-Components/Activities under Flood Management	23
Table 11: Applicable Relevant Acts, Policies, Legislations and Guidelines	28
Table 12: World Bank Safeguard Policies and its Applicability	36
Table 13: Physiography of Study Locations in Project Areas	39
Table 14: Districts by Agroclimatic Zone and Main Crops Grown	42
Table 15: Lithology of project area	43
Table 16: Project Districts Under Seismic Zone	45
Table 17: Mean Maximum and Minimum Temperature in Project Area for 2014	45
Table 18: Season wise average annual rainfall	46
Table 19: Total Seasonal Rainfall in different Rain-gauges during Monsoon, 2016	46
Table 20: Month wise rainfall from 2013-17 in Bankura	47
Table 21: Month wise rainfall from 2013-17 in Bardhhaman	47
Table 22: Month wise rainfall from 2013-17 in Hooghly	48
Table 23: Month wise rainfall from 2013-17 in Howrah	48
Table 24:Relative Humidity (in %) by station and month	48
Table 25: Flood Discharge and Sharing	49
Table 26: Land Use (LU) and land Cover (LC) of Project Locations	50
Table 27: Project district wise major soil class and area coverage	52
Table 28: Sampling location of silted material	55
Table 29: Quality of silted material of Mundeswari and other drainage canal considered for desiltation	56
Table 30: Ambient air quality of project sites	58
Table 31: Noise Quality in Project Locations	58
Table 32: Water Quality of Damodar River	59
Table 33: Physio-Chemical Characteristics of Channel Water	
Table 34: Ground Water Status in Project Districts (As on 31st March 2013)	
Table 35: Ground Water Quality Data of Project District	
Table 36: Avalability of School, Hospital, Park within 100 meter periphery of Embankment	
Table 37: Area under Forest in project district	
Table 38: List of common trees found in project area	
Table 39: Embankment wise tree required to be removed	
Table 40: fauna species present in project area	65
Table 41: Most Dominant Flora and Fauna of Wetland/ pond	
Table 42: Fish Diversity in the Lower Damodar under section of Mundeshwari Bifurcation	
Table 43: Fisherman Population in Project Blocks and Project Flood Plain Area	
Table 44: Crops Grown in Project District and Area under Different Crops	
Table 45: Cropping Pattern among Farmers in Project Districts	71

Table 16: Posticide concumption in the year of 2012	72
Table 46: Pesticide consumption in the year of 2012 Table 47: Key Pests by Crop Categories in Project Districts	
Table 47: Key Pests by Crop Categories in Project Districts Table 48: Chemical Pesticides in use by the Farmers in Project Districts	
Table 49: Demographic profile of whole project district	
Table 49: Demographic project of whole project district Table 50: Project district wise SC & ST population concentration	
Table 51: Distribution of Head of the Households by Age Group Table 52: Distribution of Head of Household by Say	
Table 52: Distribution of Head of Household by Sex	
Table 53: Structural Typology by Social Groups	
Table 54: Average Area of the Structures by Social Groups Table 55: Literary Parts in Project District	
Table 55: Literacy Rate in Project District	
Table 56: Worker and Non-Worker Population	
Table 57: Male Work Force (Main and Marginal)	
Table 58: Female Work Force (Main and Marginal)	
Table 59: Project district wise land holding status	
Table 60: Land Holding Pattern	
Table 61: Operational Holding Pattern among Farmers in Project Districts	
Table 62: Selection of project activities to meet project objectives	
Table 63: Locational Alternative	
Table 64: Technical Alternative	
Table 65: Alternative by Project Activity	90
Table 66: Categorization Criteria	
Table 67: Categorization of Project Activities based on Impact Category	97
Table 68: Categorization of Project Planned Activities	97
Table 69: Screening of Environmental and Social Impact	99
Table 70: Impact Areas Within Project Cycle	100
Table 71: Private Structure to be affected (in nos.) due to Flood wall and Embankment strengthening	102
Table 72: Project Affected Persons by Age and Sex	103
Table 73: Utilities / Facilities to be impacted due to flood wall and embankment strengthening work	104
Table 74: Embankment wise tree required to be removed	105
Table 75: Intervention wise generation quantity of excavated material	107
Table 76: Avalability of School, Hospital within 100 meter periphery	111
Table 77: Flood Discharge and Sharing	114
Table 78: Generic Mitigation Measures for All Project Activities	
Table 79: Overview of ESMP	116
Table 80: ESMP for Modernization of Irrigation Infrastructure	
Table 81: ESMP for Flood Management	
Table 82: Utilization plan for C&D waste	
Table 83: Re-utilization plan of desilted material	
Table 84: Waste Management Plan	
Table 85: Selection of Sites for Construction Camp Establishment	
Table 86: Camp Site Management Plan	
Table 87: Construction Related Issues and Mitigation Measures	
Table 88: Social Categories of the Affected Households	
Table 89: Average Income by Social Categories in Project Locations	
Table 90: Integrated Pest Management Approach	
Table 91: Adoption of IPM Methods and its Priority	
Table 92: IPM Strategy and Key Activities	
Table 93: Risks and Mitigation Measures	
Table 94: Monitoring of IPM	
	10/

Table 95: Monitoring of Impact Areas	169
table 96: Environmental and Social Monitoring Action Plan during different project stage	172
Table 97: Budget for Environmental Monitoring	187
Table 98: FGD with stakeholder community	191
Table 99: Environmental and social concern by different stakeholders	193
Table 100: Concerns / Opinion of Stakeholders	199
Table 101: Issues Addressed in ESMP	200
Table 102: Capacity Building Plan	203
Table 103: Grievance Redressal Plan	206
Table 104: Institutional Arrangement for ESMP Implementation	211

List of Figures

1
0
1
8
9
0
2
5
4
4
4
4
5
0
0
1
1
1
1
3
7
7
7
1
1
3
3
3
0
3
3
6
8

Abbreviations

AIIB	Asian Infrastructure Investment Bank
APD	Additional Project Director
APMC	Agricultural Produce Market Committees
ARG	Automated Rain Gauge
ASI	
	Archeological Survey of India
BDO	Block Development Officer
BL&LRO	Block Land and Land Reform Officer
BLC	Block Level Committee
BMP	Best Management Practices
BOCWA	Building and Other Construction Workers Act
C&D	Construction and Demolition
CCA	Certified Command Area
CEDAW	Convention on Elimination of All Forms of Discrimination against Women
CHC	Custom Hiring Centre
CIB & RC	Central Insecticides Board and Registration Committees
CITES	Convention on International Trade in Endangered Species
CMS	Convention on Migratory Species
COI	Corridor of Impact
CPCB	Central Pollution Control Board
CRIS	Customized Rainfall Information System
CRZMA	Coastal Regulation Zone Management Authority
CTE	Consent to Establish
CWC	Central Water Commission
DAP	Diammonium Phosphate
DG	Diesel Generator
DL&LRO	District Land and Land Reform Officer
DLC	District Land and Land Kerofin Officer District Level Committee
DLLR	Dept. of Land and Land Reforms
DoA	Department of Agriculture
DPIU	District Project Implementation Unit
DPMU	District Project Management Unit
DPR	Detail Project Report
DPSP	Directive Principles of State Policies
DRB	Damodar River Basin
DV	Damodar Valley
DVC	Damodar Valley Corporation
DVCA	Damodar Valley Corporation Area
E&W	East and West
EC	Electrical Conductivity
EC	Environment Clearance
ECoPs	Environmental Code of Practices
EE	Executive Engineer
EIA	Environment Impact Assessment
EHS	Environmental Health and Safety
EKW	East Kolkata Wetlands
ESIA	Environment and Social Impact Assessment
ESMF	Environment and Social Management Framework
ESMP	Environment and Social Management Plan
ESZ	Eco Sensitive Zones
ETL	Economic Threshold Level
FFS	Farmer's Field School
FGD	Focus Group Discussion
FPC	Farmer Producer Company
FPG	Farmer Producer Group
FPG	Farmer / Fishermen Producer Groups
FPO	Farmer Producer Organization

GAP	Gender Action Plan
GBH	Girth by Breast Height
GHG	Green House Gas
GoI	Government of India
GoWB	Government of West Bengal
GP	Gram Panchayat
GRC	Grievance Redressal Committee
GRC	Grievance Redressal Committee
GRM	Grievance Redressal Mechanism
HFL	High Flood Level
HTL	High Tide Line
IBRD	International Bank for Reconstruction and Development
IEC	Information Education and Communication
ILO	International Labour Organization
IMD	Indian Meteorological Department
INM	Integrated Nutrition Management
IP	Indigenous People
IP IPM	Integrated Pest Management
IPNM	Integrated Plant Nutrient Management
ITDP / ITDA	Integrated Tribal Development Project / Agency
	Integrated Titbal Development Project / Agency International Union for Conservation of Nature and Natural Resources
IUCN IWD/ I&WD	
	Irrigation and Waterways Department Land Acquisition Rehabilitation and Resettlement
LARR	1
LBMC	Left Bank Main Canal Low Tide Line
LTL LU & LC	
	Land Use and Land Cover
M&E M&E	Monitoring and Evaluation
MADA	Monitoring and Evaluation
	Modified Area Development Approach
MGNREGA/S	Mahatma Gandhi National Rural Employment Guarantee Act / Scheme
MIS Marrece	Management Information System
MoEFCC	Ministry of Environment, Forests and Climate Change Muriate of Potash
MOP	Maximum Permissible Limit
MPL	
MSW	Management of Solid Waste
MTR	Mid-Term Review
NDC	Nationally Determined Contributions
NEP	National Environment Policy
NGO	Non-Government Organization
NGO	Non-Government Organization
NGT	National Green Tribunal
NPK	Nitrogen, Phosphorous and Potash
O&M	Operation and Maintenance
OP	Operational Policy
ORG	Optimal Rain Gauge
PAF	Project Affected Family
PAP	Project Affected Person
PCR	Physical Cultural Resource
PCR	Physical Cultural Resources
PD	Project Director
PESA	Panchayat Extension to Scheduled Area
PIA	Project Implementing Agency
PIM	Project Implementation Manual
PIs PMAN (C)	Performance Indicators
PMAY (G)	Pradhan Mantri Awas Yojana (Gramin)
PMC	Project Management Consultant
PMU	Project Management Unit
PWD D & D	Public Works Department
R&R	Rehabilitation and Resettlement
RAP	Resettlement Action Plan

RBMC	Right Bank Main Canal
ROW	Right of Way
RPF	Resettlement Policy Framework
SARP	System of Assured Rice Production
SAU	State Agriculture University
SC	Scheduled Caste
SEAC	State Level Expert Appraisal Committee
SEIAA	State Environment Impact Assessment Authority
SHG	Self-Help Group
SIA	Social Impact Assessment
SLF	Scientific Land Filling
SPCB	State Pollution Control Board
SPMU	State Project Management Unit
SRI	System of Rice Intensification
ST	Scheduled Tribe
SWID	State Water Investigation Directorate
ToR	Terms of Reference
TPP	Tribal People's Plan
TPPF	Tribal People's Plan Framework
UNESCO	United Nations Educational, Scientific and Cultural Organization
UNFCCC	United Nations Framework Convention for Climate Change
WB	World Bank
WBMIFMP	West Bengal Major Irrigation and Flood Management Project
WBSLGWRDA	West Bengal State Level Ground Water Resource Development Authority
WBSPCB	West Bengal State Pollution Control Board
WHO	World Health Organization
WLS	Wild Life Sanctuary

Executive Summary

1.0 INTRODUCTION

Command area of the DVC served by canal network having total length of around 2734 km in the downstream of Durgapur Barrage and spread over 41 Administrative Development Blocks in the districts of Bankura, East Bardhhaman, West Bardhhaman, Hooghly and Howrah. The DVCA canals currently irrigate around 3,32,000 ha in the Kharif season (out of a design area of 3,93,800 hectares), 20,000 ha in the Rabi season on the basis of an earmarked allocation, and an average of 28,000 ha in the summer (Boro) season, depending on the amount of water remaining in upstream reservoirs and after meeting the priority needs. The total area irrigated (including all sources of water) is approximately 1,00,000 hectares in Rabi and Boro season each. The main sources of water of those parts that are not covered by canal water are ground water, and household and village ponds.

The DVCA was developed more than six decades ago and is now degraded. Numerous regulating structures including cross and tail regulators, outlet gates, distributaries and minors have been severely damaged. Cross drainage structures, including aqueducts are damaged and are leaking, resulting in a loss of irrigation water. Tail end farmers are not getting the required amount of water at the time of need as per the irrigation schedule, and are using groundwater, especially during Rabi and Boro seasons.

Dilapidated regulating structures, silted up canal network, seepage loss of water in some critical zones of unlined canals, led to reduction of efficiency of irrigation management and scanty irrigation, particularly in tail reaches. As a result, gap between irrigation potential created, vis-à-vis utilized by surface water is increasing, in spite of having adequate water availability at barrage point in normal monsoon years. Revamping of critically affected stretches of canal systems and structures and developing a suitable system for real-time operation and monitoring of irrigation by embracing latest technologies are the needs of the hour. Harnessing of post monsoon flow as well as tidal ingress in channels and rivers for irrigation during the lean season is also a major issue of development.

To improve the existing irrigation network, optimizing conjunctive and sustainable use of ground and surface water across in the project area and throughout the year, and to reduce flooding The Government of West Bengal (GoWB) has proposed "West Bengal Major Irrigation and Flood Management Project (WBMIFMP)".

The Environmental and Social Impact Assessment (ESIA) study has been carried out to identify potential adverse impacts due to implementation of proposed project and Environmental and Social Management Plan (ESMP) was designed to mitigate identified adverse impacts. Pest Management Plan (PMP) and Tribal People's Plan (TPP) is incorporated in this ESIA report. Standalone Resettlement Action Plan (RAP) has also been prepared for these planned interventions.

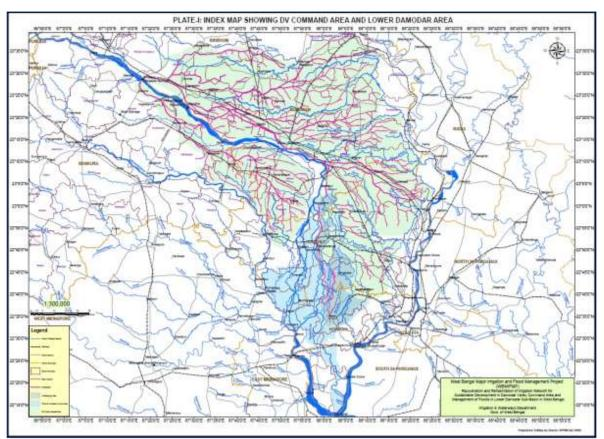
2.0 **Project Description**

Prime objective of proposed project is to rejuvenate and rehabilitate irrigation existing irrigation network for sustainable development in DVC area and management of floods in Lower Damodar Sub-Basin in West Bengal. Proposed project has mainly three broader objectives namely 1) *Irrigation Management, 2) Modernization of Irrigation Infrastructure and 3) Flood Management* along with project management component. Project will also promote conjunctive use of surface and ground water for agriculture. Proposed project will be implemented over a period of 5 years in 31 irrigated, 10 irrigated as well as flood affected and 10 non-irrigated flood affected blocks spread across five project districts. The expected results of the project are to improve irrigation in order to benefit agriculture in the DVCA, and to reduce annual flooding in the Lower Damodar sub-basin area.

1) Restoration and slope stabilization of canal, 2) rehabilitation and upgradation of regulating structure, 3) construction of gate/ shutters, water retaining structure, aggregation centre/ pack house is proposed under irrigation modernization component. Subsidy will be provided to farmers/ Farmers Producers Company (FPC)/ SHG/ Fishermen Producer Groups (FPG) for 1) for promotion of less water consuming fruits and vegetables, 2) infrastructure development for vermi composting, post-harvest management, 3) purchase of transportation vehicle. Cage with fish seed and feed will also be provided to promote cage based pisciculture on Damodar river water.

Ground water monitoring system will be established and a specialised study will be conducted to assess ground water situation in project area. MIS establishment, improve in service delivery and capacity strengthening of stakeholder's departments like IWD, RRI, FPI&H, Dept. of Agriculture, Agrimarketing and Fishery will be performed under Irrigation Management component. Infrastructure facilities of RRI will be up-graded and RRI will be transformed into a centre of excellence.

19.67 Km. stretch of Mundeswari river starting from Beguahana point to further downstream and another 41 drainage canal comprising 195.15 km length following in Howrah and Hooghly districts will be desilted under flood management component. Flood wall with sheet piling (71.93 km.), embankment strengthening (58.93 km.), armouring and river training (33.83 km.) work is planned to minimize flood occurrence and damage. 82 nos. sluice will be reconstructed with one new sluice construction. Activities under flood management component are concentrated at Howrah and Hooghly district against 5 project districts. Activities under irrigation components will majorly be implemented in other three district namely Bankura, Purba and Paschim Bardhhaman of West Bengal State in India.



Map showing DVC command area

Total project cost is 413 Million USD, of which 290 Million USD (70%) will be financed by the International Bank for Reconstruction and Development (IBRD) and remaining 123 Million USD (30%) by Govt. of West Bengal towards the implementation of WBMIFMP. Entire project will be implemented over a period of 5 years, starting from financial year 2019 to 2024.

3.0 Legal & Regulatory

A sets of environmental, social and labour lays laws and acts will be applicable for proposed project implementation. However, total 7 Operational Policy (OPs) of the World bank namely 1) OP- 4.01 Environmental Assessment, 2) OP- 4.04 Natural Habitat, 3) OP- 4.09 Pest Management, 4) OP- 4.10 Indigenous People, 5) OP- 4.11 Cultural property 6) OP- 4.12 Involuntary displacement and resettlement and 7) OP- 4.37 Safety of dams are triggered considering different kind of impacts. OP- 4.37 Safety of dams is triggered because of presence of 5 nos. dams in upstream region. Impact on 19 nos. ST household due to flood wall construction and embankment strengthening work has triggered OP- 4.10 Indigenous People. Presence of huge number encroachers/ squatter on left embankment of Damodar, Upper Rampur and Hurhura canal and Damodar right dwarf embankment has triggered OP- 4.11 Cultural property. A standalone document on RAP is prepared to deal with All encroachers/ / squatter, public utilities, community property resources live Mandir, Bedi, Burning ghat etc.

Implementing contractor as well as all agency involved in implementing any part of project activities shall follow applicable state and central government laid down laws/ acts/ regulation. Separate responsibility under each applicable law is detailed out to manage any environmental and social concerns. Prior permission like tree felling permission from Dept. of Forest, Govt. of West Bengal, Consent from WBPCB for establishment of Hot mixing plant, batching plant are to be obtained before commencement of implementation work. Contractor will also obtain approval of local government authority and SPMU-WBMIFMP for sites identified for camp establishment, temporary storage and disposal of waste materials including de-silted material, vegetation waste, C&D waste, etc.

4.0 Environmental and Social Baseline

A 5 m radius for flood wall and sheet pile construction is considered as zone of corridor and 500m, 3km. and 10km radios was considered for all remaining Category -1 and Category - 2 activities proposed under Flood Management components. Various environmental and social features present within delineated zones were captured by means of primary as well as secondary study. Total 703 House Hold (HH) sample were drawn from entire project area. 57 HH from 2 blocks of Bankura, 188 HH from 8 blocks of Purba Bardhhaman, 30 HH from 1 block of Paschim Bardhhaman, 197 HH from 8 blocks and 1 municipality of Howrah and 231 HH from 7 blocks and 1 municipality of Howrah and 231 HH from 7 blocks and 1 municipality of Howrah sample block were selected for HH sample collection. 28 HH sample from each sample block were collected taking 14 HH from each sample village. Thus, maximum 2 villages were considered from each sample blocks. Villages were selected randomly. However, proximity to Damodar river, Main canal and branch canal were considered for village selection. At least one FGD with local community were conducted at each sample village. DGPS survey of encroachers/ squatter followed by socio-economic study was conducted for development of Resettlement Action Plan (RAP).

MoEF&CC recognized environmental laboratory was engaged for collection and analysis of various environmental parameters of Ambient Air quality, River Water quality, soil quality of river bed, and ambient noise quality. River water quality of Damodar river was compared with regular real time monitoring and testing of Damador river water quality at project districts carried out by WBPCB. Ground water quality data of project districts were obtained from secondary sources- Ground Water Year Book of West Bengal & Andaman & Nicobar Islands (2014-15). In addition to these, water quality of Mundeswari and Damodar river tested by State Water Investigation and Directorate (SWID), GoWB was also considered. Sieve analysis of sediment of Mundeswari River bed was carried out by engaging State River Research Institute (RRI), Mohanpur.

Status of baseline social and environmental conditions were considered in three aspects, i.e., (1) physical, (2) biological and (3) social environment. Mariological data, presence of vulnerable flora & fauna was collected mainly from secondary sources whereas ground water utilization, use of sprinkler and drip irrigation system, ambient air, water, soil/ silt and noise were collected from primary study. A census study of probable impacted encroachers/ squatters/ utilities/ community resource and enumeration study of presence of tree species preset within active work zone was carried out. Primary study reveals that a total 788 large tree is required to be felled, 2637 nos. private structure like house, shop, boundary wall, toilet, cattle shop, shed, BEDI etc. is required to be evicted from active work zone where flood wall with sheet piling and embankment strengthening work is proposed. Any other trees are not anticipated to be felled due to any other project activities.

Utilities / Facilities to be impacted	Number	Impact
School (< 25 % Impact)	1	Portion of the building/ boundary wall likely to be
Anganwari (< 25 % Impact)	1	affected
Club (< 25 % Impact)	19	
Office of Political Parties (< 25 % Impact)	4	
Temple (< 25 % Impact)	31	
Bedi (< 25 % Impact)	46	Structure may be affected
Burning Ghat (< 25 % Impact)	3	Few areas will be covered by embankment strengthening
		work
Bus Stop	4	Shed may be affected
Bridge	6	Not expected to be affected
Transformer	9	Will require relocation
Tube well	12	Property loss
Electric Pole/EP	396	Will require relocation
Light Post	1	Will require relocation
RLI (Pump house)	9	Will require relocation
Pond	112	Impact is only during pond side bullah piling

Community Utilities / Facilities to be impacted due to flood wall and embankment strengthening work

Note: BEDI refers to cemented / non-cemented platforms used for individual / community purposes / socio-cultural use.

Pesticide use in entire project area is in very higher side and already reached saturation limit. Hence, further increase in consumption of pesticide and chemical fertilizer is anticipated due to promotion of advanced agricultural practices.

Availability of surface water for cultivation has not changed during Kharif in the studied villages in the command area of the project sites in last five years. But, in 35.7 percent cases, there is short supply of water during Rabi and 41.5 percent short supply in Boro season in comparison to the situation 5 years before. As a result, ground water extraction and utilization has increased in the nearby villages in the command area in last five years. Growth in utilization of ground water during kharif is less than that of Rabi and Boro. About 9 percent farmers have been extracting more ground water in Kharif in comparison to earlier years (5 years before) whereas 28.4 percent farmers extracting more ground water for irrigation during Rabi and 30.5 percent farmers in Boro season. Overall, it is evident that ground water extraction and its use for agricultural purposes has increased in the command area with the reduced supply of surface water.

Use of drip and sprinkler irrigation system in the command area is very less. Only about 11.8 percent farmers confirm using drip irrigation occasionally and 4.0 percent farmers using sprinkler irrigation. As surface water is most convenient way of irrigation, more numbers of farmers are also not interested in adopting these irrigation systems. Only 20.3 percent farmers expressed their interest with subsidy provision.

The land utilisation pattern of the project districts reflects that 61.59 percent of the total geographical area is the net sown area in Bankura whereas 74.29 percent of district geographical area is the net sown area in Bardhhaman (east), 43.83 percent in Bardhhaman (west) which is lowest among all the project

districts, 64.17 percent in Howrah and 68.45 percent in Hooghly. Among all the project districts, highest cropping intensity observed in Hooghly (244 percent) followed by Bardhhaman (east) with 193 percent. Lowest cropping intensity is in Bardhhaman (west) among all the project districts with 119 percent.

Water quality analysis of Lower Damodar indicates that water quality meets the acceptable and permissible limit for all the parameters for the drinking purposes except for lead and ferrous metal content, found for post monsoon water samples. The contamination of the lead and ferrous may be from upper reaches mines and industry.

EC of ground water ranges between 64 to 4540 μ S/cm, whereas average is 1061 μ S/cm. Maximum EC found in all project districts is above 4200 except in Hooghly block (1300). Iron (Fe) and SiO2 was found in very low concentration in all project district. Fluoride concentration of 1.60 mg/lt. has been found at Rampurdanga village of Barjora block of Bankura district. Three blocks of Bardhhaman, 1 block from both Howrah and Hooghly is affected by Arsenic. Almost all project blocks are Iron affected.

Some part of DVC command area in Bankura and Bardhhaman district intersect small patches of forest land. As it is evident from the land use and land cover map, there is no forest area in the identified working zone of the project in different sites. Further, none of the project activities under WBMIFMP is proposed in forest area or any part of forest is located adjacent to proposed work zone. Bankura district has maximum forest cover followed by Bardhhaman among all 5 project districts. Project district wise forest cover is tabulated below and shown in following figures:

Area Under Forest (in Sq. Km.)								
District	Reserved Forests	Protected Forests	Unclassed State Forests	Total Area				
Bankura	80	1311	91	1482				
Bardhhaman	3	192	82	277				
Howrah	-	-	-	-				
Hooghly	3	-	-	3				

Area under Forest in project district

Source: Annual Report 2014-15 of the Directorate of Forests, Government of West Bengal

As per the enumeration (physical counting), about 788 trees with more than 50cm GBH are to be uprooted for flood wall construction and embankment strengthening work. Many other small trees, shrubs, and aquatic plants (including weeds such as Water Hyacinth) located within the active work zone will be removed. The baseline study indicates that there is no threatened species of plant found in the project area except *Eclipta alba* (a medicinal plant) and *Ficus religiosa* (a culturally significant tree).

Biodiversity in the project area specially in Hooghly and Bardhhaman district is very rich. The significant faunal species in the project area include the Fishing Cat, Mongoose, Asian Small Clawed Otter, Fresh Water Turtles/Terrapins, Jungle Cat, Jackal, Monitor Lizard, etc., in addition to several species of birds including the White-eyed Pochard. There are also a few threatened fish species found in the Damodar river. These species are to be protected during the construction activities with proper awareness program.

No migratory path of animals / birds found in and around the project site. As proposed sites are having human settlements on both sides of the embankment, and because of the flow of river, it has not been a suitable crossing over or migratory path for animals. However, increase in number of birds during monsoon is reported in certain cases.

The proposed work side of each project activity and its influence area within 3 Km. radius does not form part of any National park, Wildlife Sanctuary, Biosphere Reserve, Tiger Reserve and Elephant Corridor except presence of Ramnabagan WLS (at Bardhhaman -1) at a distance of 2.5 km. away from DVC canal and 3.7 km away from Damodar river.

5.0 Environmental and Social Impact and Management Plan

Based on the social and environment parameters, taking all components and activities in to account, the project activities are placed in following three impact categories:

SN	Category 1 (High)	SN	Category 2 (Medium)	SN	Category 3 (Low)
1	De-siltation of	1	Irrigation Modernisation Activities	1	Establishment of MIS and
	Mundeswari River				Performance Monitoring
	and 41 drainage	2	Flood Management Activities excluding	2	Improving Service Delivery
	canal		De-siltation of Mundeswari River and		
			other 41 drainage canal		
		3	Agricultural Infrastructure creation	3	Aquifer Management
		4	Promotion of farm Activities like crop	4	Capacity Strengthening
			diversification.		
		5	Cage Culture		

Categorization of Project Activities based on Impact Category

There will be impact on environmental and social aspects mainly due to implementation of category 1 & 2 project activity. All impacts due to project activity proposed under irrigation modernization are reversible in nature. Positive impact will be much more than negative impact for irrigation modernization work. There exist Ramnabagan WLS which is some 2.5 Km. away from nearest work zone where canal side lining work is proposed. Few irrigation structures will also be renovated in this area. However, no such adverse impact is anticipated due proposed activities in this area. Canal sectioning work will help in increasing carrying capacity of canal system; which in turn will increase ground water recharge. However, soil and sediment transportation in downstream water will me main matter of concern. Removal of all constructed bund and proper cleaning of canal bed immediate after completion of work and before monsoon is proposed as mitigation measures to minimize impact. Dust pollution from piled up excavated material, storing of construction material on agricultural field, dewatering of active work zone (in case of presence of water) will be few of other concerns. Dust suppression measures, alternate material handling site is proposed to avoid or minimize any kind of environmental and social impact.

Impact due to implementation of all planned project activities are summarised below.

Natural Environment	Biological Environment	Pollution	Social Environment
 Changes in land use pattern Landscape degradation & soil erosion 	 Flora and Fauna (including aquatic fauna) Loss of Green Cover (Tree Felling) Environmental and Social Safeguard measures 	 Air Pollution due to construction and desiltation activities Noise Pollution (machineries) Water Pollution (Surface Water) Soil pollution (Including Sediment transport in river water) Pollution resulting from construction and demolition wastes 	 Eviction and Resettlement (temporary / permanent) of encroachers / squatters Temporary labour Camps Social infrastructure / public utilities Religious & cultural Properties Gender inclusion and equity issues Livelihood, local economy & employment Occupational Health and Safety Exposure Risks

Impact Areas Within Project Cycle

Total 14,87,004.00 cum. Concrete and 1,48,414 cum. reinforced material as C&D waste will be generated due to demolition of existing regulating structure/ sluice/ private, commercial and community structure. Entire quantum will be utilised for as per following plan:

Sl.	Type of structure	Total	C&D Wast	te (in Cum)	Reuse Plan	Reuse
No.			Cement	Reinforced		Quantity
			Concrete	material		
1	Fall cum Cross Regulator/	216	2,51,476	29,422	Backfilling for 15.89 Km. concrete	1,15,000
	Cross Regulator				road over DR embankment	
2	HP Syphon/ Syphon	112	33,555		Making haul road	80,000
3	Aqueduct	15	1,52,744	69,369	Distributing local people	1,00,000
4	Inlet & Big Outlet	102				
5	Re-construction of Sluice	82	4,029			
6	Demolition of Private,	449	10,45,200	31,356	Allow owner of structure to	3,92,004
	commercial and community				possess	
	structure				Restoration of village road	1,00,000
					Use in construction work for void	7,00,000
					filling	
	Total	976	14,87,004	1,48,414		14,87,004

Utilization plan for C&D waste

In flood management component, major area of concern is Mundeswari river, desiltation of 41 drainage canal, left embankment of Damodar, Hurhura, Upper Rampur, Lower Rampur, Damodar right embankment where desiltation, flood wall with sheet piling, armouring of embankment with concrete road construction on embankment, embankment strengthening work are proposed. Excavated material of 71,13,763 cum from Mundeswari river, 3,53,930 cum from undivided Damodar river desiltation, 35,96,509 cum from Madaria *khal* re-sectioning, 6,48,188 cum from Roner *khal* re-sectioning and 45,539 cum from desiltation of other 39 drainage canal will be generated due to proposed desiltation work.

As per the disposal plan of desilted material will be utilized for road construction works, building construction and filling of the low-lying areas. Desilted material will temporarily be stored in alongside available set-back zone. There are approx. 150 - 250 meter wide setback zone available alongside of Mundeswari river, Madaria and Roner khal. Desilted material of Mundeswari river is mainly sand in nature which are currently being excavated by almost 8 local sand miners. This sand material is suitable for filling as well as construction purpose. Sieve analysis carried out by engaging State RRI opined that, this sand material is suitable for construction as well as filling of low lying area. Study also reveals that excavated sand materials can be safely reused for different developmental purpose without any treatment.

SPMU- WBMIFMP has explored various options for reutilization of desilted material. Discussion was initiated with Public Work Department (PWD), local sand owners, local community in identifying probable users of desilted material. Local sand owners and building & road contractor has shown their interest in purchasing sand material directly from desiltation site. Eventually they assured to make all arrangement for temporary stocking of desilted material in nearby area. They will arrange land for stocking of desilted material at their effort. Sand miners and construction contractor will negotiate with land owners for temporary stocking of desilted materials.

Desilted material from other 41 drainage canals is mainly mixture of sand and clay. Entire quantity will be consumed by WBMIFM Project itself. It will be utilized mainly for embankment strengthening work proposed for 58.93 Km. long embankment of Damodar left & Right, Hurhura left, Upper & Lower Rampur left and Gaighata. Any excess material will be sold directly to local interested traders by excavating contractor. However, royalty amount will be deducted from contractor bill of payment.

SN.	Proposed Intervention	Generated Quantity in Cum)	Temporary Stocking	Possible Re-use	Quantity Re-used
A.	Desiltation of Mundeswari River	71,13,763	Alongside set- back zone (width varies between 150 to 250 m/	Re-use of sand in Construction of Flood wall, irrigation structure rehabilitation, armouring of DR	3%
	Desiltation of upstream channel	3,53,930	alongside)	Filling of nearby low-lying area within 5 km radius	10%
	in undivided Damodar		Govt. land within 5 Km. radius	Raising of nearby low-lying villages	10%
				Direct Selling to local sand miners	57%
			Private vacant land (Providing compensation and making agreement)	Backfilling of upcoming and ongoing road project by PWD/ NHAI	20%
	Sub Total	74,67,693.13			100%
B.			Alongside set- back zone	Left Embankment Strengthening of Damodar river, Upper & Lower Rampur, Hurhura channel, and Damodar right and Gaighta for a stretch of 58.93	70%
			Govt. land within		
	Desiltation of Roner Khal	6,48,188	5 Km. radius	Filling of nearby low-lying area within 5 km radius	15%
	4 nos. Drainage Khal	19,307	Private vacant	Direct Selling to local people and trader	15%
	7 nos. Drainage Khal	14,554	land (Providing compensation		
	28 nos. Drainage Khal	11,678	and making agreement)		
	Sub- Total	42,90,236			100%
	Total	1,17,57,929			100%

Re-utilization plan of desilted material

There will be common impact due to each construction related activities. A generic mitigation plan for all construction work along with plan to manage labour influx is proposed. Management plan also covers plan for pest management and indigenous people. Standalone Resettlement Action Plan (RAP) is also prepared for entire project.

6.0 Environmental and Social Monitoring Plan

Monitoring plan to evaluate effect after implementation of mitigation plan is developed and responsibility is given to project authority. Different parameters including air, water, soil/silt and noise quality will be observed on periodic basic. Sensitive locations where any kind of work is proposed are identified and earmarked in map for future monitoring of various environmental parameters. Total 13 location for air, 18 location for inland surface water, 13 location for ground water, 13 location for noise quality, 13 location for soil and 10 location for silt quality are to be monitored on quarterly basic. Social parameters also identified and plan for regular monitoring is formulated. Monitoring and evaluation work shall be carried out throughout the project implementation period of 5 years and initial two years of project operation. Monitoring aspects are summarised and tabulated in below table.

Mor	nitoring of Impact Areas		
	Monitoring of Environmental Impact Areas		Monitoring of Social Impact Areas
1.	Water quality (Surface & Ground)	1.	Resettlement and Compensation for Acquisition
2.	Air quality	2.	Livelihood Restoration of PAFs / PAPs
3.	Noise levels around sensitive locations	3.	Safety at Work
4.	Soil Quality	4.	Gender participation in works
5.	Sediment Quuality	5.	Awareness program on HIV/AIDS
6.	Compensatory afforestation & plant survival rate		
7.	Construction camp management		
8.	Waste Management & Debris Removal		
9.	Pesticide Management (agricultural component)		
10.	Site Restoration		

7.0 Stakeholder Consultation

All potential stakeholders were consulted during the process of impact assessment study. Total 51 project villages from five project districts were covered during field assessment. At-least one FGD with local community were conducted at each sample village. District as well as state level officials of all stakeholder's department like Dept. of Irrigation, Agriculture, Agri-marketing, Food Processing Industries and Horticulture, Fishery, Biodiversity, Pollution Control Board etc. were consulted to record their concern on proposed project implementation. A state level workshop also was conducted on sharing of Environmental and Social Management Framework (ESMF) prepared for this project. In addition to that four (4) number district level workshop was carried out by Feasibility Study consultant in finalizing feasible project alternatives.

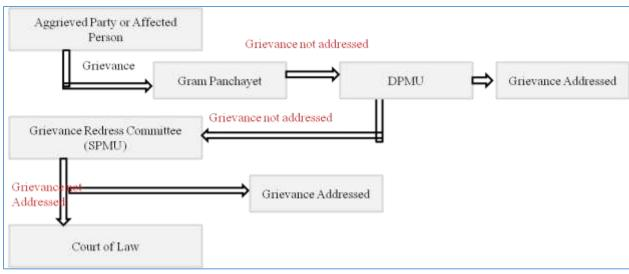
Local community are much more concern about project components rather than any kind of environmental and social concerns. However, concerned departments are very much concern in their respective field on environmental and social angle.

8.0 Capacity Building

Capacity building plan for each executing project authority as well as implementing contractor on implementation of ESMP is formulated. Training programme, exposure visit on different thematic matter is proposed as capacity budding plan. Training on EHS and code of conduct for workers associated by contractor is also considered in capacity building plan. A budget amounting INR 7,24,92,500.00/- for Training with refresher, Exposure visit and Demonstration and INR 78,55,000.00/- for Awareness Drive is allotted for capacity building.

9.0 Grievance Redressal Mechanism

The grievance redress mechanism would be in place since the inception of the project till its life. A platform for grievance redressal should be organized and its regular meetings will be conducted so as to allow people to put forth their grievances, if any. It will help the appropriate authority to find solutions and amicably address the issues. The project, apart from web-based system, will also have three-tire grievance redressal mechanism, i.e., (1) at the project site level (up to DPMU level), (2) State level (SPMU level) and (3) Judiciary level.



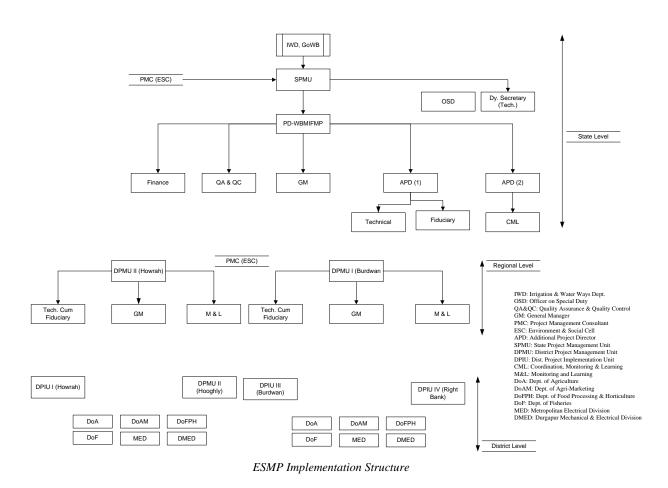
Overall project grievance redress mechanism

10.0 Institutional Arrangement for Implementation of ESMP

SPMU will be responsible for overall planning and implementation of the entire project. There will be two DPMUs and four (4) DPIUs under SPMU for project implementation. Four (4) line department (Agriculture, Agri Marketing, Food Processing Industries and Horticulture and Fishery) will also implement respective project activities. The SPMU and DPMUs will be staffed with the engagement of consultants, experts and various other categories of contractual staff to support the project.

Each implementing unit/ agency will ensure that ESMP is followed during project implementation. It will ensure that ESMP is followed during project implementation. The project management consulting (PMC) firm to be engaged under the proposed loan will have one experienced Senior Environmental and one Senior Social cum Gender development specialist at SPMU level and two (2) Environmental (Junior) and two (2) Social cum Gender development specialist (Junior) at DPMU level. Sr. Environmental and Social cum Gender development specialist will directly report to PD and Jr. Safeguard specialists placed at DPMU level will report to respective APD at DPMU level as well as Sr. Safeguard specialist placed at SPMU level. These experts will assist SPMU and DPMU in implementing and monitoring environmental and social mitigation measures as per ESMP and prepare quarterly Environmental Monitoring Report and submit it to the World Bank. In addition to that one M&E agency will carry out periodic testing of environmental parameters as per proposed monitoring plan and conduct mid-term evaluation.

Executive Summary of ESIA and ESMP Report for WBMIFMP



11.0 Budget for ESMP Implementation

SN	Budget Heads	Total Cost (INR)
Α	Regulatory Clearance	24,40,000
В	Workers Safety and Construction Camp	1,07,50,000
С	Compensatory plantation	1,18,20,000
D	Waste Management	54,75,30,461
E	Environmental Quality Monitoring	1,88,64,700
F	Human Resource	3,60,00,000
G	Capacity Building	
	Training with Refresher	82,67,500
	Exposure	27,25,000
	Demonstration	6,15,00,000
Η	Awareness Drive	78,55,000
Ι	EMR report preparation	2,40,00,000
	Environment & Social Audit	1,60,00,000
	Grand Total	74,77,52,661

Note: Budget for disposal of desilted material of Mundeswari desiltation, dewatering of desilted material is not included as cost already included in main project cost

Chapter 1: Introduction

The River Damodar has its origin in the Chota Nagpur Plateau at Latehar District in the State of Jharkhand. It flows through the districts of Lakhar and Hazaribagh in Jharkhand and enters Purulia district in West Bengal. It then flows through Dhanbad District in Jharkhand and border of Purulia District, to reach Bardhhaman District. In its lower stretches, the river bifurcates into Mundeswari River and Lower Damodar (Amta) Channel near the border of Bardhhaman and Hooghly Districts. Mundeswari outfalls into river Rupnarayan, after flowing through Hooghly and Howrah Districts, Lower Damodar (Amta Channel) debouches into river Hooghly, after traversing through Hooghly and Howrah Districts. River Rupnarayan also meets river Hooghly in its course towards downstream and the combined flow outfalls into Bay of Bengal.

Damodar River (also called Damuda, damu means sacred and da means water) once called river of sacred water become river of sorrow due to its devastating flood that arise out of high rainfall (>1300 mm/yr) and heavy siltation of lower Damodar. Since the early 18th Century, flood protection measures were adopted in Damodar when embankments were built for flood protection purposes, but it was the disaster caused by a flood in 1943 which led to the preparation of



1

Figure 1: River Basin Map of West Bengal Including Damodar Sub-Basin Source: West Bengal Disaster Management Department

a project, primarily for the control of floods and secondly for the development of water resources for various other uses, e.g. power, irrigation, navigation, and water supply for industrial and municipal uses. This project was approved in 1947, to be implemented through the Damodar Valley Corporation (DVC), which came into existence in 1948. It resulted in a set of reservoirs at five sites on Damodar and its tributaries, implemented in two phases (four dams constructed during 1953 to 1959 and one in 1978) that moderated flood to the extent of 53 to 80% in the high flood years. However, the reduced channel of the lower Damodar is not capable of carrying the regulated discharge due to heavy siltation having going on for immemorial times in the lower Damodar. The Irrigation and Waterways Department, Government of West Bengal has proposed to construct flood wall, armouring of embankment, river training, desiltation of Mundeswari river and other 41 nos. of canal under West Bengal Major Irrigation and Flood Management Project (WBMIFMP) to alleviate flood-water-logging and erosion problems in the districts of Howrah and Hooghly in Lower Damodar Region.

1.1 Basin Features

The geographical extent of the Damodar sub-basin lies between 84° 35' to 88° 20' east longitudes and 21° 44' to 24° 25' north latitudes of the country. The Damodar sub-basin of Ganga basin has a total catchment area of 41965.49 Sq.km. (having 60 watersheds). The main river is the Damodar and the Usri, the Barakar and the Kasai is the other tributaries that are draining in Damodar sub-basin. It drains into the states of Jharkhand and West Bengal.

2

The Damodar River Basin (DRB) is a sub-basin and part of the Ganges river basin spreading over an area of about 23,370.98 sq. km in the states of Jharkhand and West Bengal. The geographical extremity lies between 2215' to 2430' N latitude and 8430' to 8815' E longitude. The Damodar river in its upper reaches flows over plateau followed by a flat alluvial plain in the south east and east ward towards the Bay of Bengal. The river basin traverses conjointly over five districts of West Bengal, viz., Purulia, Bankura, Bardhhaman, Hooghly and Howrah and six districts of Jharkhand viz., Palamau, Hazaribagh, Giridih, Dhanbad, Santhal Pargana respectively. A few districts of Bengal-Jharkhand belt like Giridih and Santhal Pargana trans-bounded the river basin in the north; Hazaribagh and Palamau districts in the west; Ranchi, Purulia and Bankura districts in the south; and Hooghly and Howrah districts in the east and southeast representing about 8.1% and 10.4% of the total population of Undivided Bihar and West Bengal, respectively. The river basin represents about three-fourth of its area as the upper catchment situated in Jharkhand, while the low-lying flood plains entirely lie in West Bengal.

Sl.	District	Total area	Area in the basin	% Area of district in	% Share in
No.		(Sq.km)	(Sq.km)	the basin	the basin
Jhar	khand Sub-Region				
1	Palamau	12677	736.84	5.01	3.15
2	Ranchi	18311	910.33	4.97	3.90
3	Hazaribag	11152	6631.56	59.47	28.38
4	Giridi	6908	5376.81	77.83	23.01
5	Dhanbad	2996.80	2996.80	100.00	12.82
6	Santhal Parganas	14129	571.05	4.04	2.44
	Sub total		17223.39		73.70
Wes	t Bengal Sub-Regio	n			
1	Purulia	6259	1383.28	22.10	5.92
2	Bankura	6881	1564.67	22.74	6.69
3	Bardhhaman	7028	2113.61	30.07	9.04
4	Hooghly	3145	359.87	11.44	1.54
5	Howrah	1474	726.16	49.29	3.11
	Sub total		6147.59		26.30
	Total		23370.98		100.0

Table 1: Basin Specification

1.2 Salient Features of Damodar Valley Corporation

Objectives of DVC are the promotion and operation of schemes for irrigation, water supply, drainage, generation, transmission and distribution of electrical energy (both hydro & thermal); flood control; navigation; afforestation and soil erosion etc. The DVC over the years have developed an integrated network of benefits, a brief picture of their achievement is given below:

Table 2: DVC and its Achievements

Items	Description
DVC control area	24,235 sq. km.
Thermal Power Generation 4 stations (TPS) Capacity	1950 MW
Hydel Power Generation 3 stations Capacity	144 MW
Gas Turbine Station 1 station Capacity	82.5 MW
Major Dams 4 & Barrage (Total flood Reserve)	1,270 mcm
Total Irrigation Potential Created	364,000 ha
Canals	2,495 km
Check Dams (soil conservation)	1,689 Nos.
Afforestation	121,500 ha

The Damodar river originates in the Khamarpet hill, Palamou district of Chotonagpur Plateue of Jharkhand in the eastern part of India and ends to the river Hooghly at lower Ganga near Syampur at 55 kms downstream of Howrah. During its course the river flows through the large cities like Ramgarh, Bokaro, Dhanbad, Asansol, Durgapur, Bardhhaman and Howrah.

The core drainage system of the Damodar river basin constructed by the Damodar river and its principal tributary, the river Barakar, that drains about 23,370.98 sq. km. area of Jharkhand and West Bengal states. In its upper reaches the Damodar is known as the Deonad, and originates in Khamarpet hill range (1,062 m) near Chandwa in Palamau district and drains into a catchment area of about 25.820 sq km. The waters of the Deonad traverse through the steep slope of the pat region to descend on the gneissic flat plain of Chandwa basin and the sluggish flow of the river over the flat top surface, which later on got dissected into tabular blocks by fluvial action. The river Damodar enters the Gondwana Basin after the confluence of the Dharamauti near Mahuamilan, and the topography around the river changes. The gradient of the stream becomes steeper and waterfalls abound the course traverses through the hilly region and woody country carved out of hard sandstone and grit of the Gondwana age. In this section, the Damodar receives a number of tributaries both from the southern and the northern slopes. The southern tributaries like Chati, Saphi, Batuka, Dainkata, Nalkari and Dhobdhab and flow over the granite-gneissic surface of Ranchi plateau, while the northern tributaries are Haharo (W), Bakri-Garhi, Haharo (E) and Marmarhar originate from the Hazaribagh plateau and flow for considerable distance over the Archaean gneiss before entering the Gondwana basin. The Konar and Bokaro streams originate in the Hazaribagh plateau near Hazaribagh town flows over the Archaean gneiss country while Bokaro traverses through the Archaean gneiss country for some distance and finally enters the Gondwana basin near Bokaro coalfields.

The combined courses of the Konar and Bokaro rivers meet the Damodar near Tenughat. The Damodar flows eastward from Tenughat and receives a few other tributaries from the north and south before reaching Panchet. From the north the Jamunia and the Khudia join the Damodar after flowing over the Jharia coalfields, while from the south Ijri and the Gowai meander eastward to meet the Damodar near the western end of Panchet hill reservoir. The Barakar river basin is a sub-basin and part of the Damodar river basin has an area of 7026 sq. km. rising from the Koderma plateau and runs for a long distance to meet the Damodar near Dishergarh and traverses through a steep sided valley. The Barakar river has two important tributaries the Barsoti and the Usri. After Dishergarh, the Damodar river enters flat alluvial plains and runs eastward up to Barsul in Bardhhaman and the flow of the river becomes very sluggish at this stage. In this portion Damodar receives its last tributary, the Sali from the south and after-wards the Damodar river takes a sharp turn towards south near the village Chachai, 24 km southeast of Bardhhaman. After traverse some area the river turning towards south and it has a distributary named the Kana Damodar, which ultimately drains out water in the Hooghly. Traversing further towards south Damodar splits into two important channels, the Mundeswari and the Damodar. After Bardhhaman subdivision the Damodar river flows over the Arambagh sub-division of Hooghly district and Uluberia subdivision of Howrah district to meet the Hooghly opposite Falta. At present 75% of the runoff from the Damodar river is carried by the river Mundeswari through the Begor and the Mushir hanas and drains out water in the Rupnarayan. This channel cannot carry the total discharge of flood of the Damodar and as a result the elbow area of the Damodar gets inundated occasionally notwithstanding the construction of the barrage and dams over the Damodar in its upstream area.

In the downstream area the flood protection embankments have been constructed along the banks of the Damodar, but are not sufficient to cope up with the steadily rising river bed due to silting. The entire Damodar valley can be divided into the upper, middle and lower valleys depending to the gradient of the river. The undulating upper and the middle valleys are wider than the flat lower valley. The river has a total length of 540 km, out of which 380 km is in Jharkhand and the next 160 km is in West Bengal. The river slope is 1.86 m per km for 241 km, 57 m per km in the next 167 km and 16 m per km in the last reach. In final 145 km the Damodar takes a southward course before joining the river

Hooghly. The upper and middle catchment area, constituting over 4/5th of the total catchment area is a hilly terrain with a steep slope while the lower valley is strikingly narrow and flat. Thus, in the event of heavy rain in the upper valley, there is a natural tendency for water to overflow in the lower alluvial plain where most of the farm lands and human habitats are located.

1.4 Reservoirs on Damodar River

There are 5 reservoirs across river Damodar and its tributaries in Jharkhand. Of these reservoirs, four reservoirs constructed by Damodar Valley Corporation (DVC) and one reservoir by the Government of Jharkhand. Apart from this, a barrage is constructed at Durgapur across river Damodar in Bardhhaman district. Irrigation canal network off taking from the barrage was constructed by the DVC. West Bengal regularly receives its share of allocated and earmarked quantum of water from DVC reservoirs for irrigation (Kharif and Rabi), drinking and other municipal and industrial uses. Apart from the committed allocation, surplus water in the post monsoon season after meeting other committed needs is also released for irrigating Boro (post winter) paddy in West Bengal.

1.5 Irrigation System

Command area of the DVC served by canal network having total length of around 2734 km in the downstream of Durgapur Barrage and spread over 41 Administrative Development Blocks in the districts of Bankura, Purba Bardhhaman, Paschim Bardhhaman, Hooghly and Howrah. The DVCA canals currently irrigate around 332,000 ha in the Kharif season (out of a design area of 393,800 hectares), 20,000 ha in the Rabi season on the basis of an earmarked allocation, and an average of 28,000 ha in the summer (Boro) season, depending on the amount of water remaining in upstream reservoirs and after meeting the priority needs. The total area irrigated (including all sources of water) is approximately 100,000 hectares in Rabi and Boro season each. The main sources of water of those parts that are not covered by canal water are ground water, and household and village ponds.

1.6 Flood in Lower Damodar

Flooding of extensive areas of the Lower Damodar is a frequent phenomenon within parts of Howrah and Hooghly districts causing significant economic damage and social distress. The situation occurs because these areas are on low-lying alluvial plains of the lower reaches of the river, a naturally accreting zone where tidal backwater restricts outflow of extensive floodwaters from the upland headwaters of the basin. Development of "Boro bunds" to store water in the summer season aggravates the situation.

1.7 Justification of the Project

1.7.1 Dilapidated Irrigation Structures

The DVCA was developed more than six decades ago and is now degraded. Numerous regulating structures including cross and tail regulators, outlet gates, distributaries and minors have been severely damaged. Cross drainage structures, including aqueducts are damaged and are leaking, resulting in a loss of irrigation water. Tail end farmers are not getting the required amount of water at the time of need as per the irrigation schedule, and are using groundwater, especially during Rabi and Boro seasons. These degraded regulating structures need to be replaced / repaired so that efficiency in irrigation can be achieved. The conditions that determined the original design of the irrigation and flood management infrastructure are no longer in place and the current needs and conditions need to be addressed in a comprehensive manner. The proposed project aims at replacing / repairing the degraded hydraulic assets with the objective of making the system functional capably.

Irrigation Structure	ructure Main Canal (LVL 1)		Branch Canal (LVL 2)		Distributaries (LVL 3)		Minor / Sub- minors (LVL 4)	
	Total No.	Need Repair /	Total No.	Need Repair /	Total No.	Need Repair /	Total No.	Need Repair / Replace
Fall cum Cross Regulator/		Replace 35		Replace		Replace		
Cross Regulator		55		101				
HP Syphon/ Syphon	197	61	291	51	495	324	1027	744
Aqueduct	197	6	291	9	495	524	1027	/44
Inlet & Big Outlet		69		33				
Escape		2		1				
Total	197	173	291	275	495	324	1027	744

Table 3: Irrigation Structures

Source: Draft Feasibility Study Report, WBMIFMP

1.7.2 Affected Canal Lining

Entire irrigation network within DVC command area is spread across 5 project districts. Inadequate maintenance, heavy tidal flow during monsoon mainly due to release of water from upstream dams and barrages, change in water course and regular occurrence of flood has degraded many parts of canal lining system. Consequent upon degradation of the irrigation network, the areas irrigated during Rabi and Boro seasons are located in close proximity to the main canals. Seepage loss of water in some critical zones of unlined canals, led to reduction of efficiency of irrigation management and scanty irrigation, particularly in tail reaches. As a result, gap between irrigation potential created, vis-à-vis utilized by surface water is increasing, in-spite of having adequate water availability at barrage point in normal monsoon years. Revamping of critically affected stretches of canal systems is the needs of the hour. Harnessing of post monsoon flow as well as tidal ingress in channels and rivers for irrigation during the lean season is also a major issue of development.

Table 4: Canal lining		
Type of Canal	Total Length (in Km.)	Proposed Stabilization Length (km)
Main Canal (LVL 1)	182	43.29
Branch Canal (LVL 2)	680.14	108.91
Distributaries (LVL 3)	543.7	124.48
Minor / Sub-minors (LVL 4)	1241.5	182.3
Total	2647.34	458.98

1.7.3 Occurrence of Flood

Lower Damodar sub-basin adjoining the two branches of main Damodar, i.e. Mundeswari River and Lower Damodar (Amta) Channel measuring around 1.887 lakh hectare (1887 sq. km.) spread over 2 Municipalities and 20 Administrative Development Blocks, is historically flood prone. Around 4.61 lakh people and 0.335 lakh hectare (335 sq. km.) of cropped area are affected annually due to flood related inundation. The major reasons of floods, water logging and drainage are:

- 1. Inadequate utilization of flood storage in upstream reservoirs for incomplete land acquisition;
- 2. Unresolved conflict on the issue of constructing embankments on both banks of river Damodar, vis-à-vis keeping one side un-embanked;
- 3. Progressive rise of bed level of river Mundeswari at head reaches due to siltation, resulting in reduction of carrying capacity and carrying lesser water particularly during low and medium floods;
- 4. Tidal effect at the outfall of channels and rivers, causing prolonged drainage congestion;
- 5. Inadequate capacities of drainage channels and outfall structures.

Although flooding cannot be eliminated altogether, there is scope of reduction of duration as well as extent of inundation, by revitalizing critical channels to facilitate more equitable distribution and

quicker passage of flood water. Remodeling of regulating structures and various other structural measures are also required.

1.8 Need of the Project

Groundwater utilization in the DVC command area is increasing due to inadequate supply of surface water. Increase in utilization of ground water is mainly during Rabi and Boro seasons. Current ground water development status in project districts are (1) 46% in Bankura, (2) 44% in Bardhhaman, (3) 49% in Hooghly and (4) 25% in Howrah¹. In coming years, further increase in ground water utilization may pose serious threat to the ground water potential in-spite of having scope for surface water utilization. Though, surface water is available, its distribution has emerged as an issue for which ground water utilization is increasing.

In surface irrigation, the current irrigation potential used is 81.72 % of the total irrigation potential created through irrigation networks. It indicates that the gap ayacut is 18.24 % which can be reduced through improving irrigation system and regulation mechanisms.

Sl. No.	J	IPC (in Ha.)	IPU (in Ha.)	% of Utilization	Gap in Utilization (in Ha.)
1	Bankura (4 project blocks)	10982.37	7767.30	70.73	3215.07
2	Purba Bardhhaman (19 project blocks)	27208.51	22095.24	81.21	5113.27
3	Paschim Bardhhaman (2 project blocks)	4439.00	3702.00	83.40	737.00
4	Howrah (3 project blocks)	13042.14	10271.29	78.75	2770.85
5	Hooghly (14 project blocks)	34439.19	29806.66	86.55	4632.53
	Total	90111.21	73642.49	81.72	16468.72

Table 5: Surface irrigation potential and utilized in project districts (considering project blocks only)

Source: State Water Investigation Department (SWID), West Bengal

Note: Pursura block of Hooghly and 8 blocks (except Amta-II, Jagatballavpur, Udainarayanpur) of Howrah districts is not assessed due to salinity problem

IPC: Irrigation Potential Created; IPU: Irrigation Potential Utilised

Flood is a common phenomenon in Hooghly and Howrah due to inadequate current flood management system. The impact has been severe on socio-economic condition of people. Different measures taken over the years has reduced the damage due to flood but reduction in flood and its effective management is essential.

1.9 Objective of the ESIA Report

The main objectives for ESIA of the project are:

- Comprehensive description of current natural environment and socio-economic conditions in the project area.
- Identification of potential impacts of the project on natural environment and socioeconomic conditions of the population. The ESIA concentrates on analysis and scientific assessment of the physical, chemical, biological and socioeconomic impacts of the project when it is implemented and put on operation.
- Recommendations for technically feasible and management measures to minimize negative impacts of the project on natural environment during construction and operation phases to ensure that the project go along with the Indian regulation on environmental protection as well as World Bank requirements.

¹ Source: Dynamic ground water resources of India – June 2017 (data as on 31st March, 2013)

1.10 Legal and Planning Context of ESIA

The ESIA report has been prepared according to key legal instruments in India for environmental protection and natural resource management and World Bank's policies. As per the EIA notification, 2006 (and subsequent amendment) of MoEF&CC, Government of India, the project WBMIFMP does not fall either under Category A or B for the prior environmental clearance. Proposed project is not going for any expansion in terms of increasing the ayacut area or any capacity addition is going to be made by this project or any change is visualized in terms of designed ayacut of this project. Flood protection projects does not cover under any category. However, the project will be abided by the following environmental legislation and the World Bank's Operational Policies (OP).

- Environmental (Protection) Act, 1986 amended 1991 and associated rules / notifications;
- The Water (Prevention and Control of Pollution) Act, 1974;
- The Air (Prevention and Control of Pollution) Act, 1981;
- The Noise Pollution (Regulation and control) Rules, 2000 and its subsequent amendments;
- LARR Act 2013 or similar provisions of the State Government;
- Construction and Demolition Waste Management Rules, 2016;
- Central Motor Vehicle Act, 1988 and Central Motor Vehicle Rules, 1989;
- Contract Labour (Regulation and Abolition) Act, 1970;
- The Building and Other Construction Workers (Regulation of Employment and Conditions of Service) Act, 1996 and the Cess Act of 1996;
- The Inter-State Migrant Workmen (Regulation of Employment and Conditions of Service) Act, 1979;
- Minimum Wages Act, 1948;
- Workmen Compensation Act, 1923;
- Equal Remuneration Act, 1979;
- West Bengal Inland Fisheries Act, 1984;
- West Bengal Trees (Protection and Conservation in Non-Forest Areas) Act, 2006 and Rules, 2007;
- WB Preservation of Historical Monuments and Objects and Excavation of Archaeological Sites Act, 1957;
- West Bengal Building and Other Construction Workers (Regulation of employment and Conditions of Service) Rules, 2004;

World Bank's Policies that are examined are as follows.

OP 4.01:	Environmental Assessment
OP 4.04:	Natural Habitats
OP 4.09:	Pest Management
OP 4.10:	Indigenous People
OP 4.11:	Physical Cultural Resources (PCR)
OP 4.12	Involuntary Resettlement
OP 4.36:	Forests
OP 4.37:	Dam Safety
OP 7.50:	International Water Ways
OP 7.60:	Projects in Disputed Areas

Other related Institutional and Policy Framework

- National Commission on Floods in 1980
- National Commission for Integrated Water Resources Development and Management Plan 1999
- National Water Policy, 2012

• Damodar Valley Reservoir Regulation Committee (DVRRC) and CWC Reservoir Manual for Integrated Operation of Reservoir for Flood Management and Other Purposes

1.11 General Approach to ESIA Preparation

1.11.1 Sources of Information Used in the Preparation of the ESIA

Information used in preparing the ESIA report was obtained from a number of sources:

- 1. Information provided by survey team of the project area;
- 2. Current environment situation reports of project area and Damodar Valley;
- 3. Data on environmental quality and natural conditions in the area of category 1 and 2 project activity that are proposed to be implemented;
- 4. Stakeholder consultation carried out during the preparation of ESIA;
- 5. Results of socio-economic investigation and assessment in the project area;
- 6. The gathering of secondary data and information from various sources in government departments at the State, district, and block level in project area in which category 1 and 2 project activity are located in;
- 7. Government acts / regulations and operational policies of the World Bank; and
- 8. Environmental Screening report.

1.11.2 ESIA Methodology

Methodologies used to perform the ESIA report was based on the World Bank's Environmental Assessment Sourcebook. The methodologies have been used to perform the ESIA are as follows:

• Reviewing of literature

A kickoff meeting was undertaken, with Feasibility Study Consultant and I&WD, immediate after signing of contract for conducting environmental and social impact assessment study. Project Appraisal Documents (PAD), DPR to alleviate flood-water-logging and erosion problems in the districts of Howrah and Hooghly in Lower Damodar Region, Dam Safety Review Panel (DSRP) Reports on DVC for its four reservoirs and Baseline study report prepared by Feasibility Study consultant for WBMIFMP project were collected from I&WD during kick-off meeting. Project objective and district wise project blocks were thoroughly discussed during initial meeting. Irrigation and flood affected blocks falling within jurisdiction of Damodar Valley Command (DVC) boundary and present irrigation and flood scenario were discussed thoroughly to get preliminary idea about project location. Terms of Reference (ToR) for conducting ESIA study was evaluated thoroughly and discussed with I&WD and feasibility study consultant. Different stakeholders for associated with this project were identified in consultation with I&WD and Feasibility study consultant for WBMIFMP project.

• Reconnaissance Study

Team of experts comprising various sectoral experts has conducted reconnaissance study in Howrah and Hooghly district in association with district level irrigation officials.

A rapid assessment checklist was developed for ESMF purpose. Two separate field study team were deployed for primary data collection purpose. Study team has conducted field study in all five project districts. However, a representative sample were drawn from each project district for the purpose of ESMF development. Sample were drawn from 10 blocks out of total 41 project blocks. From each block only one village was selected for conducting household survey, FGD with community. Damodar river and main canal adjacent villages were selected for rapid assessment for ESMF development and screening study. 28 household were interview from each village. One FGD with farmer community was conducted at each study village. Village infrastructure survey also was carried out in each study village.

EGD as well as Key Informants Interview (KII) was carried out with each stakeholders agency/ group. Secondary data/ information on Soil Health card, year wise flood damage, project block wise agricultural practices, project block wise ground water information also were collected from concerned stakeholder's department during KII.

• Developing ESMF

Components wise project activities were ranked in three different categories i.e. 1, 2, 3 based on potential adverse impact environmental and social impacts. An ESMF detailing baseline environmental conditions and guidance for conducting detail ESIA study was developed.

• Study Tools for ESIA study

Different study tools like HH questionnaire, FGD checklist, checklist for village infrastructure survey, were developed in initial stage of detail ESIA study. Questionnaire for census survey of encroachers/ squatter was developed in later stage as exact location for implementation of different project activity were not finalized at this stage. Various kind of study method was used for conducting detail ESIA study mainly for category -1 & 2 activities under flood management component. Rapid environmental assessment was conducted for all category- 2 activities under irrigation modernization components.

• Sampling for Field Study during ESIA stage

Total 703 HH sample were drawn from entire project area. 57 HH from 2 blocks of Bankura, 188 HH from 8 blocks of Purba Bardhhaman, 30 HH from 1 block of Paschim Bardhhaman, 197 HH from 8 blocks and 1 municipality of Howrah and 231 HH from 7 blocks and 1 municipality of Hooghly district. Maximum two villages from each sample block were selected for HH sample collection. 28 HH sample from each sample block were collected taking 14 HH from each sample village. Thus, maximum 2 villages were considered from each sample blocks. Villages were selected randomly. However, proximity to Damodar river, Main canal and branch canal were considered for village selection. At least one FGD with local community were conducted at each sample village. DGPS survey of encroachers/ squatter followed by socio-economic study was conducted for development of Resettlement Action Plan (RAP).

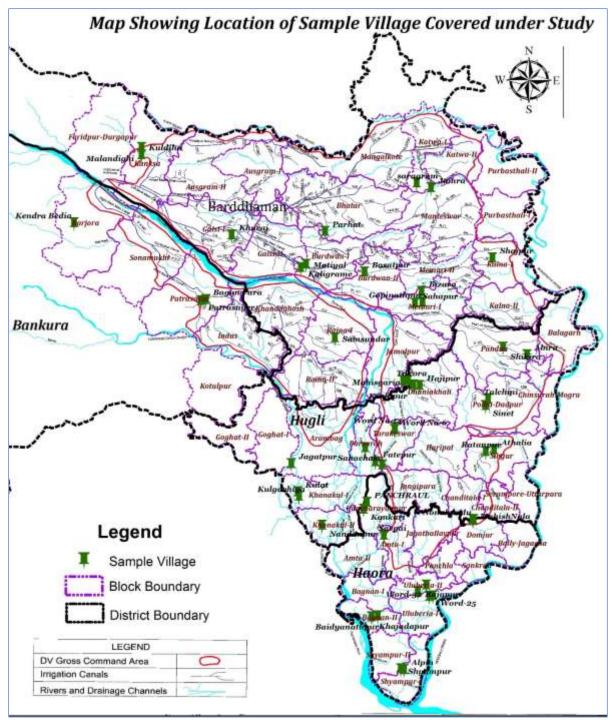


Figure 2: Map showing location of sample village where field study was carried out

Along with this sample villages covered under ESIA study, census survey for RAP was carried out in Howrah and Hooghly district where flood wall with sheet piling and embankment strengthening work is proposed.

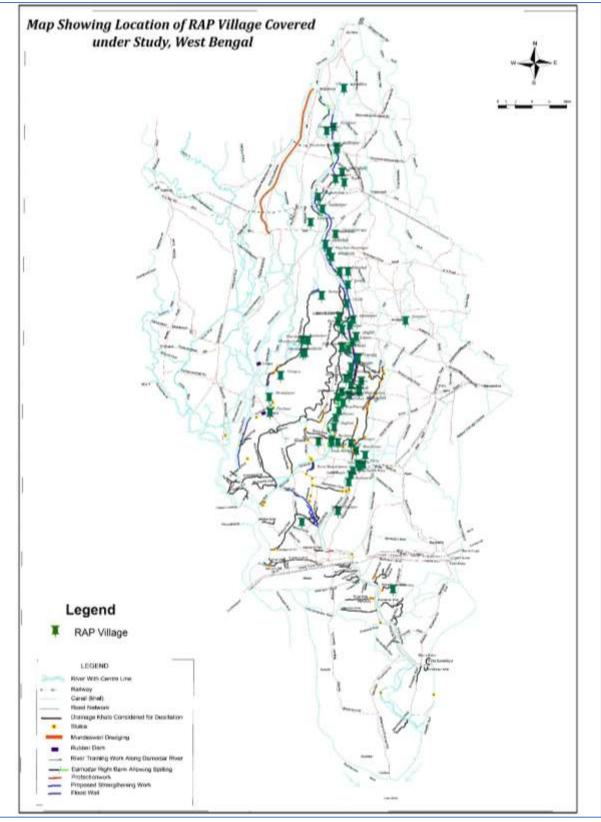


Figure 3: Map showing location of census survey covered under RAP study

• Monitoring of Environmental Parameters

MoEF&CC recognized environmental laboratory was engaged for collection and analysis of various environmental parameters of Ambient Air quality, River Water quality, soil quality of river bed, and ambient noise quality. River water quality of Damodar river was compared with regular real time monitoring and testing of Damador river water quality at project districts carried out by WBPCB. Ground water quality data of project districts were obtained from secondary sources- Ground Water Year Book of West Bengal & Andaman & Nicobar Islands (2014-15). In addition to these, water quality of Mundeswari and Damodar river tested by State Water Investigation and Directorate (SWID), GoWB was also considered. Sieve analysis of sediment of Mundeswari River bed was carried out by engaging State River Research Institute (RRI), Mohanpur.

Presence of environmentally sensitive location, critically polluted area, forest patch, protected area, migratory route, nearby town, market place on which project may have potential adverse impact were identified in consultation with stakeholders' departments and local community.

• Method of expert consultations

Key Informants Interview (KII) with all stake stakeholders' departments at district level as well as State level were conducted to record their view/ concerns on different environmental and social aspects. Details on stakeholder's consultation is provided in Chapter - 11. Special emphasis was given to capture Environmental and Social concern of WBPCB, Bio-diversity board, Dept. of Forest & RRI. KII was entirely open ended.

• Impact Prediction and Management Plan

Collected data/ information were analyzed to ascertain baseline environmental and social conditions. Primary as well as secondary information were used for profiling baseline conditions. Impact due to implementation of category -1 & 2 activities were identified and mitigation measures along with management plan is proposed for each identified adverse impact.

1.12 Project Affected Area

For this ESIA, the project affected area is defined as:

- Corridor of Impact (COI): 5 meter of either side of Damodar, Upper Rampur & Hurhura Left Embankment & Right Dwarf Embankment where flood wall with sheet piling, embankment strengthening is proposed is taken as COI where more intensive survey and study are conducted for project impact assessment. Study on encroachers/ squatter is defined within 5 meter area (as per instruction from I&WD) from either side of crest line of project activity zone.
- Immediate 500-meter zones of influence were considered for all project activities including flood wall construction with sheet piling, embankment strengthening activities.
- 3 km zones of influence on both the sides along Damodar, Upper Rampur & Hurhura Left Embankment & Right Dwarf Embankment where flood wall with sheet piling, embankment strengthening is proposed and Mundeshwari river and other irrigation and drainage canal considered for desiltation and bank side lining work - where direct and indirect impact of the project can be explored on the biological and socioeconomic condition;
- The adjacent of the construction area, where desiltation/ embankment strengthening/ structural components will be implemented;
- Irrigation structures likely to be rehabilitated or newly constructed under the project.

Influence zone for study of impact assessment considered are 5 m, 500 m, 3 km. and 10 km. for different project activities. The basis of this classification is also presented in below table.

Sl. No.	Project Activities	Assessment aspects
5 meter an	d Flood wall with sheet piling,	Encroachers/ squatter, public utility (like electric pole,
ROW	Embankment Strengthening	RLI centre, bus stand and etc.), trees, Cultural property resource (like Temple, bedi, burning ghat), school, financial institution, post office, pond.
500 meter	C	Presence of Archaeological sites, Sensitive area like school, college, mandir, masque, church, burning ghat.
3 Km.	e	Small city Chapadanga, local bazar (24 pur bazar), bird congregation areas, fishery sites.
10 Km.	e	National Parks (presence of Ramnabagan WLS 2.5 km. away from DVC canal at Bardhhaman city), Wildlife Sanctuaries, Critically polluted area, wet/ marshy land

Table 6: Project activity wise assessment area

1.13 Scope of ESMP of the Project

The environmental and social management plan for the project contains the following components:

- Mitigation and monitoring requirements to minimize adverts impacts due to desiltation of Mundeswari river and 41 nos. drainage canal, Re-sectioning of irrigation canal and structural component of the projects including cost estimates; Waste management plan for disposal of desilted material, C&D waste;
- ESMP is prepared for all Category-1 & 2 activities proposed under Irrigation modernization and Flood Management component
- Pest Management Plan (PMP) and Tribal People Plan including monitoring and evaluation mechanism for evaluation of proper implementation of management plan.
- Implementation arrangements and implementation schedule for the overall environmental management plan, PMP and TPP;
- Standalone document on RAP is prepared to handle encroachment on embankment where flood wall with sheet piling and embankment strengthening is proposed;
- The programmatic framework which specifies how the specific mitigation and monitoring activities associated with the later part of the project may be implemented;
- Requirements for technical assistance to support implementation of the environmental management plan including supervision and training;
- Monitoring plan for evaluation of ambient environmental and social parameters; Post implementation monitoring plan is also included in ESMP;
- Budgetary provision for each mitigation plan and M&E of management plan evaluation; Provision for Mid-term and end-term review of project implementation is also kept under ESMP;
- Capacity building of plan for all implementing agency;
- Avoidance principal for selection of project activities, location are also included in ESMP;

1.14 Structure of The Report

The ESIA report is presented based on the following structure:

- Chapter 1: Introduction
- Chapter 2: Brief Project Description
- Chapter 3: Legal and Regulatory Compliance
- Chapter 4: Environmental and Social Baseline
- Chapter 5: Analysis of Alternatives
- Chapter 6: Potential Environmental and Social Impacts and Mitigation
- Chapter 7: Environmental and Social Management Plan
- Chapter 8: Tribal People's Plan
- Chapter 9: Pest Management Plan
- Chapter 10: Environmental and Social Monitoring Plan
- Chapter 11: Stakeholder Consultation
- Chapter 12: Capacity Building
- Chapter 13: Grievance Redressal Mechanism
- Chapter 14: Institutional Arrangement for Implementation of ESMP
- Chapter 15: Budget for ESMP Implementation

Chapter 2: Brief Project Description

2.1 Project Background

River Damodar used to inundate large tracts of the districts of Bardhhaman, Hooghly and Howrah in the state of West Bengal, every year. The river erodes Jharkhand and floods West Bengal with water and silt and causes much distress and loss in both states. The cross section of the lower Damodar in the delta area has become considerably reduced and spread, straining its drainage capacity. Heavy floods in Damodar River basin often breach the embankment causing breaches in the G.T. Road in the state of West Bengal. Regular flood causes immense misery to those people particularly living in the districts of Howrah and Hooghly.

The population of the area affected by Damodar floods may presently be around 8.9 million. Areas in the districts of Hooghly and Howrah in the lower Damodar region, which spreads over 1087.63 sq.km, suffers most adverse effects during flood causing congestion, water-logging and also erosion. After creation of the reservoirs in the upstream, though the severity and frequency of high flood was reduced, but in 1959 and 1978 the area faced devastating floods. Afterwards, the flooding problem of the lower Damodar area even in normal floods also went out of control. Meanwhile, 2 (two) other Schemes namely i) Lower Damodar Improvement Scheme, in the Year 1972, & ii) Excavation of Short-Cut Diversion Channel, in the Year, 2002, have been taken up to alleviate the flood and drainage congestion problem in the Lower Damodar region. However, owing to limitation of scopes in both of the above two schemes for various reasons; only localized benefit was achieved for some extremely affected portions of the said region. But, in absence of any comprehensive Flood Management Scheme, the overall improvement of the situation covering the entire region could not be envisaged during last six decades. Residents of Hooghly and Howrah are thus crippled by these flooding and drainage congestion problems through generations. This has hampered the economic growth of this area.

The major reasons creating flooding, waterlogging and drainage congestion in lower Damodar area are:

- Inadequate utilization of the flood control potential of Maithon and Panchet storage dams due to incomplete acquisition of land required for full reservoir area.
- Constructing cross bands across the river to utilize flood plains on either side of the river for agriculture and not removing it before the monsoon has prohibited the natural process of spilling of sediment made the actual river section shallow and aggravated the drainage problem.
- Encroachment in the flood plain area has increased the chances of more flood damages. Similarly, encroachment/ illegal construction over bunds makes the embankment weak and vulnerable to breach even in normal flood condition.
- Insufficient capacity of the drainage channels to meet the demand of present population and cropping cycle.
- Unscientific removal of silt from the riverbed in dry season has resulted in siltation in river bed especially during high tide.

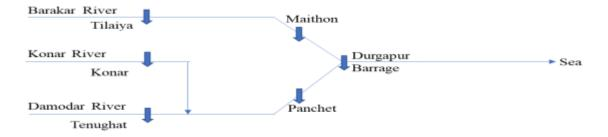
2.2 History of Flood Events

The challenge of taming the Damodar seems to have engaged attention for some considerable time even before the British India. The disastrous flood of 1900 revived deliberations on the issue and a scheme for construction of three masonry dams at a cost of Indian Rs. 6 million (US\$ 133,000) was drawn up. The emphasis was on irrigation, but the investment of Rs. 272 (US\$6) per ha. of reclaimed and benefited land was considered extravagant. It was, therefore, decided to take ad-hoc measures from time to time to repair the damage and alleviate the miseries caused by floods. The subsequent high floods of 1907, 1909 and 1911 were apparently dealt with in the ad-hoc manner. The flood of 1913 once again brought matters to the head. With a peak discharge of 650,000 cusec (18,406 cumec.) the flood caused wide

breaches in the embankment and serious damage to the countryside. A moderate flood-about half the size of the 1913 phenomenon-breached the left embankment in July 1943. The consequence this time was the worst disaster, the Damodar region had ever witnessed.

2.3 Implementation of Flood Management

The multiple objective of Voorduin's Plan of flood control, irrigation, power, etc. in the valley had been sought to be achieved principally through a set of reservoirs at 8 sites on Damodar and its tributaries. However, on account of financial and other reasons, only 4 dams viz. Tilaiya (1953), Konar (1955), Maithon (1957) and Panchet (1959) were constructed by DVC. A pick-up structure-Durgapur Barrage-was constructed downstream of the 4 dams in 1955. The whole system was expected to provide committed annual irrigation to 364,000 ha besides providing water for industrial and domestic uses. Only one more reservoir-Tenughat (1978)-came up on Damodar river. Owing to problem leading to non-acquisition of land up to design level, there is no effective utilization of its flood moderation capacity. All the 5 dams now fall under the territory of Jharkhand state and except for Tenughat which is under control of Jharkhand and Durgapur Barrage which is controlled by West Bengal, rest of the dams are operated by DVC.



2.4 Performance of Damodar Valley Reservoirs in Flood Moderation

Examination of actual inflow and outflow data for the two terminal dams at Maithon and Panchet show that tangible flood moderation has been achieved during the past years. Following table shows the performance of these reservoirs in terms of major flood inflows into these reservoirs and the moderation achieved.

Year/ Date	Max. Inflow (000' m3/ second)	Max. Out flow (000' m3/ second)	Flood Moderation achieved (%)
1958 16-17 Sep	15.7	5.0	68
1959 1-2 Oct	17.6	8.2	53
1960 27-29 Sep	10.0	2.6	74
1961 2-3 Oct	14.6	4.6	68
1963 2-3 Oct	12.8	3.4	73
1963 24-25 Oct	13.2	2.6	80
1971 16-18 Jul	12.0	5.1	58
1973 12-13 Oct	16.7	5.0	70
1975 25-27 Sep	9.7	3.1	68
1978 26-27 Sep	21.9	4.6	79
1984 25 Jun	10.6	4.8	55
1993 14-17 Sep	7.0	2.8	60
1995 27-28 Sep	17.5	7.1	59
2000 19-21 Sep	9.2	2.8	70

Table 7: Flood Moderation from Upstream Dam of Damodar

2.5 Flood Management Approach in the Lower Valley

The State government has now commenced implementation of a scheme, 'Improvement of drainage of lower Damodar' to increase the capacity of the channel. The left bank embankment has also been

strengthened to withstand a controlled flow up to 450,000 cusecs (12,743 cumec). The moderated flow from the dams was planned also to prevent excessive flooding of the fertile agricultural land on the right bank of Damodar in this region. However, in the absence of frequent floods of higher intensities and due to low releases of less than 100,000 cusec (2,832 cumec) from the dams during the monsoon period, the lower valley has gained undue value and importance due to false sense of security and there has been extensive encroachment into the flood plains.

2.6 Lessons Learnt for Flood Management

Had all the 8 DVC dams been constructed, the design flood would have been moderated to 250,000 cusecs at Durgapur barrage; which was considered to be the safe maximum carrying capacity of lower Damodar channel. While the 4 dams have served their purpose, the lower channel is not capable of carrying the moderated discharge. The carrying capacity of lower reaches of the river below Damodar barrage, later, diminished due to heavy siltation. The lockage of tidal channels at outfalls, further adds to the flood problem of the area. There are reaches below Amta, where the Damodar is not even capable of carrying a discharge of 50,000 cusec thus underlining the need for an immediate solution of the problem of drainage congestion of lower reaches in order to derive the maximum benefits of flood moderation. This highlights the need for integrated flood management with coordinated development and management of water, land and related resources in the basin/sub-basin.

2.7 Drainage Congestion

2.7.1 Congestion due to Heavy Flow

In addition to flood and erosion due to heavy flow of river Damodar during monsoon, the Lower Damodar Area in Howrah and Hooghly suffers acute drainage problem. Drainage problems are due to the inadequate capacity of the drainage arteries, construction of roads & bridges, raising of roads during maintenance & repair and construction of circuit embankments- without considering the overall effect. During high tide water back flows into the tributaries aggravating the problem of the drainage of the local areas.

2.7.2 Cross Bunds

Construction of cross bunds across Mundeswari has not only hampered the flow of flood water but has, in course of years, raised the bed levels to a considerable extent thus reducing the carrying capacity of the river slowing down the rate of drainage after fall of flood in higher reaches. Much of the affected areas are at low levels creating problem of draining out water from there.

2.7.3 Water Logging in the Streams

Due to inadequate capacities of both the branches (Mundeswari and Lower Damodar) of river Damodar water spills on the right of Lower Damodar and both banks of Mundeswari inundating vast areas of the Districts of Howrah and Hooghly. Some of these areas remain water logged for number of days causing miseries to the poor farmers of the locality. On the eastern side of river Lower Damodar in addition to the irrigation canals like the Eden Canal, distributaries D1 and D2 other drainage canals like Raner Khal, Dakatia, Madaria and Kana Damodar rivers etc. draw water from the local catchment and in absence of proper channelization the local areas remain water logged. On both sides of river Mundeswari there are several channels like Rampur Khal, Harinkhola Khal, Hurhura Khal, Arora khal, Buxi Khal, Gaighata Khal, Kana Dwarkeswar are the drainage arteries but due to various reasons these arteries remain ineffective resulting in flood and water logging in Khanakul Block of Hooghly, Amta and Udaynarayanpur Blocks of Howrah District.

2.7.4 River Bank Erosion & its Control

The Lower Damodar Region has been the victim of severe erosion by the river system of this area. The bank erosion of the river Lower Damodar and Mundeswari is found to be in the order of higher scale and causes serious concern as it affects roads railways, business centers, highly populated habitations

etc. The bank erosion is predominant in Udaynarayanpur, Amta-block-1 in the river Lower Damodar /Amta channel, in river Mundeswari & Hurhura in many places (mainly in Bagnan-1 block).

2.8 **Objective of WBMIFMP**

Management of the flood in a more effective manner and strengthening irrigation systems has been one of the priorities of the Government of West Bengal. The Irrigation and Waterways Department (I&WD), Government of West Bengal has taken a comprehensive step to rejuvenate irrigation system and flood management under the project titled "West Bengal Major Irrigation and Flood Management Project (WBMIFMP) at West Bengal" with financial support from the World Bank.

The WBMIFMP project aims at modernization of irrigation system, with special emphasis on conjunctive use of ground and surface water in the Damodar Valley Project Command Area of the State, in the districts of Purba (east) & Paschim (west) Bardhhaman, Bankura, Hooghly and Howrah districts of the State and improvement of flood management infrastructure in Lower Damodar Sub-basin, mainly in the districts of Hooghly and Howrah. Prime objective of proposed project is to rejuvenate and rehabilitate existing irrigation network for sustainable development in DVC area and management of floods in Lower Damodar Sub-Basin in West Bengal. Proposed project has mainly three broader objectives namely 1) Improving irrigation services includes management reforms, 2) Infrastructure modernization to reinforce the management improvements and 3) Strengthening flood risk management. Project will also promote conjunctive use of surface and ground water for agriculture. The expected results of the project are to improve irrigation in order to benefit agriculture in the DVCA, and to reduce annual flooding in the Lower Damodar sub-basin area.

2.9 **Project Location**

The project will be executed in five project districts namely Bankura, Bardhhaman (East & West), Howrah and Hooghly.

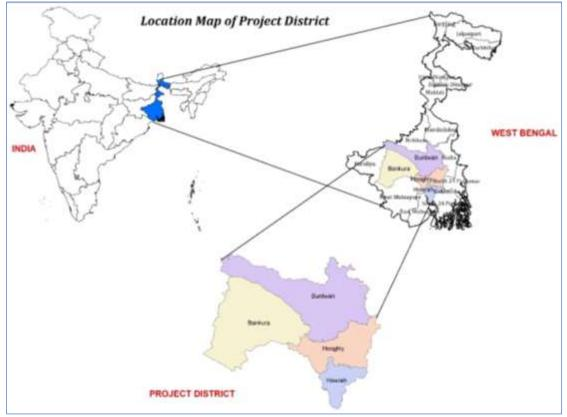


Figure 4: Map of the project districts

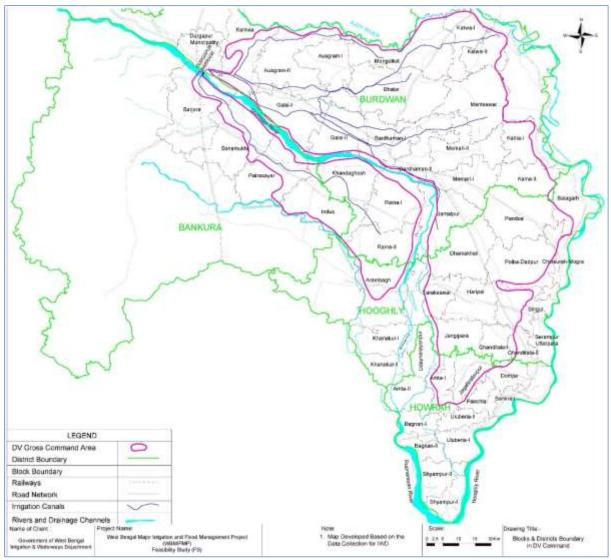


Figure 5: Map showing project district wise blocks

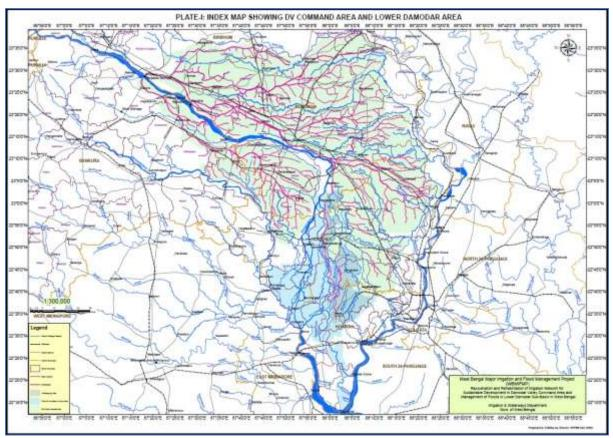


Figure 6: Index map showing project district wise blocks within DV command area

2.10 **Project Components**

The project has four components that are in line with the project development objective of the project.

Component A: Irrigation Management

This component would complement the irrigation system improvement under Component B, with the aim of improving water delivery and allocation below the outlet level (effectively at tertiary command level). The investment would include infrastructure development, capacity strengthening and institutional reforms for improving irrigation at tertiary command level.

 Table 8: Sub-Components/Activities under Irrigation Management

Project Component/ Activities					
A.1- Establishment of MIS and Performance Monitoring					
I. Administrative Functions and Maintenance (Administration) modules					
II. Irrigation Operations and Decision Support Systems (Operations)					
III. Performance Monitoring and Irrigation Efficiency Evaluation (Performance)					
A.2- Improving Service Delivery					
I. Introduce performance-based irrigation operation at distributary canal and below					
II. Support for individual irrigation service providers					
III. Strengthen accountability and transparency					
A.3- Aquifer Management					
I. Establish a groundwater monitoring system					
II. Ground water situation analysis					
III. Identification of opportunities for groundwater recharge					
A.4- Capacity Strengthening					
I. Strengthen capacities of IWD staff, Operators, WUAs and farmers					
II. Transform the River Research Institute (RRI) into a centre of excellence					
III. Upgrading RRI's infrastructure					
IV. Capacity building of line departments i.e FPI&H, Agriculture Marketing, Agriculture, Fisheries					

Component B: Modernization of Irrigation Infrastructure

This component aims to reduce operational water losses across the system and allow the available water to service a greater combined area across all crop seasons. The investment would include: (i) improving water conveyance and allocation and increasing storage potential; and (ii) strengthening institutions that are responsible for irrigation management.

Project Component/ Activities	Description	Quantity	Unit
B.1- Main and Distribution Canal (L1,	-		
I. Restoration of carrying capacity	1) LBMC and RBMC - Main Canal (LVL 1)	181.56	Km.
(Earth work for re-sectioning) of Main,	2) LVL 2 Canal	680.14	
Branch and Distributaries canals	3) LVL 3 Canal	543.76	
II. Slope stabilization of critically	1) Main Canal (LVL 1) -LBMC	19.60	Km.
affected reaches by PCC Block lining	2) Main Canal (LVL 1) -RBMC	23.69	
, , , , , , , , , , , , , , , , , , ,	2) LVL 2 Branch Canal	108.91	
	3) Distributaries (LVL 3)	124.48	
III. Rehabilitation and upgradation of car			
III (a) Main Canal (LVL 1)- LBMC	1) Fall cum Cross Regulator/ Cross Regulator	20	Nos.
	2) HP Syphon/ Syphon		Nos.
	3) Aqueduct		Nos.
	4) Inlet & Big Outlet		Nos.
	5) Escape		Nos.
	Sub Total III- (a)		Nos.
III (b) Main Canal (LVL 1)- RBMC	1) Fall cum Cross Regulator/ Cross Regulator		Nos.
	2) HP Syphon/ Syphon		Nos.
	3) Aqueduct		Nos.
	4) Inlet & Big Outlet		Nos.
	5) Escape		Nos.
	Sub Total III- (b)		Nos.
	Grand Total III (a) + (b)		Nos.
III (c) Branch Canal (LVL 2)	1) CR/HR/Fall cum Regulator		Nos.
(-) (2) Syphon		Nos.
	3) Aqueduct	-	Nos.
	4) Inlet & Big Outlet		Nos.
	5) Escape		Nos.
	Sub Total III (c)		Nos.
III (d) Distributaries (LVL 3)	1) LVL 3 (1)		Nos.
	2) LVL 3 (2)	-	Nos.
	Sub Total III (d)		Nos.
	Grand Total (III a+b+c+d)	772	Nos.
IV. Providing controlled structures (Duc			Nos.
B.2- Minor Canal (L4) and Chak Infras			11001
	n work for re-sectioning) of other Minor/ Sub-	1246.98	Km.
	ed reaches of Minor / Sub-minor (LVL 4) by	182.3	Km.
III. Rehabilitation and upgradation of	1) LVL 4 (1)	239	Nos.
canal regulating structures of Minor /	2) LVL 4 (2)		Nos.
Sub-minors (L 4)	3) LVL 4 (3)		Nos.
	Total (III - 1+2+3)		Nos.
IV. Construction of gates/ shutters at und		6000	
V. Irrigation through installation of pressured supply	1) Construction of storage sump on Kana Nadi from Chainage 12192 m to 32192 m (average bed width of 35 m)		Nos.

 Table 9: Sub-Components/Activities under Irrigation Modernization

Project Component/ Activities	Description	Quantity	Unit
	2) Construction of storage sump on Kana Damodar from Chainage 19812 m to 25755 m	1	Nos.
	(average bed width of 20 m)		NT
	Total (V- 1+2)		Nos.
VI. Construction of water retaining struc & Gangur) to create storage for use in rat	ture over minor channel (Banka, Khari, Behula bi crops	5	Location
VII. Demonstration for diversification and support in Horticulture, providing infrastructure of cultivation and	1) Providing subsidy for area expansion and planting material to promote less water consuming fruits and vegetables	364	Ha.
construction of low cost storage structure - Department of Food	2) Providing subsidy for construction of Shade- net house	6.4	Ha.
Processing Industries and Horticulture	3) Providing subsidy for infrastructure development for promotion of vermi compost, protected cultivation and post-harvest infrastructure		
VIII. Agriculture Marketing - Agriculture Marketing Dept.	1) Construction of aggregation centre/ pack house for temporary/ intermediate storage of farm produces (1/ FPC)	44	FPC
	2) Transport subsidy to each FPC for procurement of motorized van (4.5 lakh/ FPC)		
IX. Promotion of cage based pisciculture in the main and branches of	1) Providing 8 no. cages with appurtenant to each SHG/ FPGs	408	Cage
irrigation canals.	2) Providing fish seed, fish feed etc. to SHG/ FPGs as one time sustenance support		

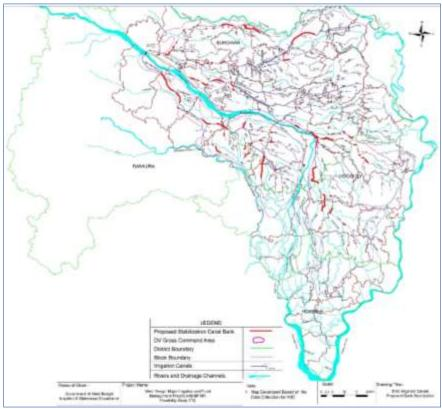


Figure 7: Map showing intervention location under Irrigation Modernization

Component C: Flood Management

This component mainly aims to alleviate annualized flooding in the Lower Damodar sub-basin area. The investment would mitigate flooding hotspots by carrying out channel desilting works, flow regulation structure modification and embankment reconstruction at key locations. In close collaboration with the World Bank-funded Dam Rehabilitation and Improvement Project, the investment would also include measures to strengthen forecasting and analysis capability to improve dam operation and water storage management in upstream reservoirs. Opportunities will also be explored for ways to capture and direct wet season water in order to recharge groundwater.

Project Component/ Activities	Description	Quantity	
I. Desiltation of Mundeswari river from		19.24	
Beguahana to further downstream **	2) Upstream channel in undivided Damodar	0.43	Km.
	Sub Total (I - 1+2)	19.67	
II. Desiltation of other 41 drainage	1) Madaria Khal of 100 metre bed width	12.9	Km.
channels	2) 4 nos. Drainage Khal of 12 metre bed width	29.94	
	3) 7 nos. Drainage Khal of 7 metre bed width	25.24	
	4) Roner Khal	13.79	Km.
	5) 28 nos. Drainage Khal of 5 metre bed width	113.28	Km.
	Total (II - 1+2+3+4+5)	195.15	Km.
III. Armouring of Damodar Right Dwarf		19.25	Km.
embankment to act as Broad Crested Weir to allow controlled spilling of flood water	2) Concrete Road over embankment	15.89	Km.
	"I" type Flood Wall with sheet pile + concrete top	40.93	Km.
V. Improving Upper Rampur & Hurhura	1) Upper Rampur left embankment	15	Km.
Channels by providing adequate freeboard	2) Hurhura left embankment	16	Km.
through provision of flood wall	Total (V- 1+2)	31	Km.
VI. Strengthening of countryside existing	1) Damodar left embankment	32.58	Km.
earthen embankments to its design section	2) Damodar right Embankment	6	Km.
	3) Hurhurah left embankment	2.4	Km.
	4) Upper Rampur left embankment	5.15	Km.
	5) Lower Rampur left embankments	2.8	Km.
	6) Gaighata	10	Km.
	Total (VI- 1+2+3+4+5+6)	58.93	Km.
VII. Protection / River training works	1) Damodar (Left + Right)	15.83	
	2) Mundeswari	15.4	Km.
	3) Upper Rampur		Km.
	4) Lower Rampur		Km.
	Total (VII- 1+2+3+4)	33.83	
VIII. Remodelling & Reconstruction of			Nos.
sluices at the outfalls of drainage channels	2) Reconstruction of single vent sluices		Nos.
	3) Reconstruction of double vent sluices		Nos.
	4) New sluices		Nos.
	Total (VIII- 1+2+3+4)	83	Nos.

****** Note: Desiltation of Mundeswari river (including 430 m upstream channel in undivided Damodar) and 41 drainage channels will be carried out only during non-monsoon period. Mundeswari river remain dry throughout the year except shallow water in selected patches. Due to two (2) meter high bed height than Amta channel at bifurcation point at Buguahaha, Mundeswari river do not receive water if discharge at Durgapur barrage is less than 30,000 cusec. Dry desiltation is proposed for all River (including undivided portion of Damodar river) and drainage channel.

River weed will be removed manually followed by vibration arrangement to allow fauna species to migrate in nearby area. Nine (9) primary, twelve (12) intermediate cross bundhs across Mundeswari and three (3) cross bunds across mouths of other out falling drainage channels will be constructed to facilitate desiltation work. Cross bundh will be constructed at the upstream of working zone and the river bed will be dried by bailing out of residual water, if any and then earthmoving machineries will enter the river bed to desilt the earth which will be brought to river/canal/channel banks and onward to the designated disposal locations by trucks.

Desilted material will either be stored temporary at set-back zone and transferred to designated places within 5 km. radius or directly transferred to designated places. Few Govt. land is available within 5 km. radius will be used for temporary storing of desilted material.

Local sand miners and civil contractor have shown interest for purchase of sand material directly from desilted sites. Sand miners/ civil contractors will evacuate desilted material directly from desilted site.

Desilted material will be used to backfill low lying area or to raise low-lying nearby villages. IWD is in the process of earmarking low-lying Govt. land and low-lying villages require raising up.

After fulfilling above three demands, excess desilted material will be stored in nearby area. It will be responsibility of desilting contractor to arrange land for temporarily storing of excess land. Contractor will negotiate with local person interested to store desilted material in his own land. Contractor will pay one time premium to land owner for storing sand material in his land.

Desilted material will be sold either by land owner or District Magistrate (DM) to designated users. Land owner will sell desilted material and pay royalty amount to DM or DM will directly sell it to different end users.

SPMU – WBMIFMP is in constant touch with Public Works Department (PWD) to use desilted material in on-going or upcoming road construction work in nearby area. Possibility of use of desilted material in backfilling of road will be finalized immediate before excavation/ during excavation work in consultation with PWD.

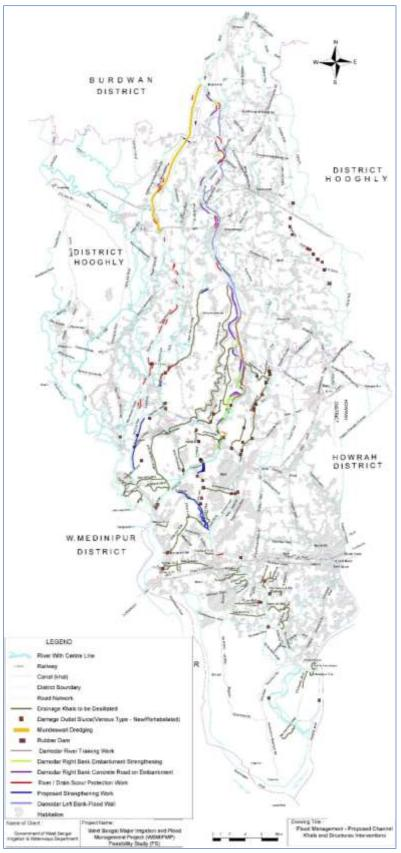


Figure 8: Map showing intervention location under flood management

Component D: Project Management

This component will strengthen IWD and the SPMU's capacity for Project management, monitoring and evaluation (M&E) (including, inter alia, the areas procurement and financial management) through the provision of goods, consultant services, training, and financing incremental operating costs. Intermediate results indicators include the number of Project monitoring reports submitted on time annually.

Staffing of the SPMU will be strengthened, prior to Project effectiveness, to include a number of technical, financial management, M&E and safeguards (social and environmental) experts. A Project Management Consultant (PMC) will be recruited to assist the SPMU in managing and coordinating Project activities, and setting up the MIS. The PMC will also conduct construction supervision of civil works.

This component will also launch a communications campaign to inform stakeholders about the details of the project, including the performance nature of service delivery through private Operators, the importance of efficient water use, and the benefits of pressurized micro-irrigation for groundwater.

2.11 Project Cost

Total project cost is 413 Million USD, of which 290 Million USD (70%) will be financed by the International Bank for Reconstruction and Development (IBRD) and remaining 123 Million USD (30%) by Govt. of West Bengal towards the implementation of WBMIFMP. Entire project will be implemented over a period of 5 years, starting from financial year 2019 to 2024.

Chapter 3: Legal and Regulatory Compliance

This section explains the legal & regularity requirements under different acts / rules and policies for social and environment safeguards. It also identifies the requirement of permits / licenses in the project under different rules /regulation as different stages of the project period. Further, an outline of the environmental and social safeguards policies of the World Bank has been presented. As is evident from the section below, there are no substantial differences in principle between the two set of policies and operational procedures applicable -

Different acts / policies and its implications / applicability to the WBMIFMP is detailed out in the table below.

Acts, Policies and Notifications	Key Requirement	Type of permit	Concerned Authority	Stage of applicability	Responsibility
(1)	(2)	(3)	(4)	(5)	(6)
Environment Protection Act, 1986	To protect and improve overall Environment	-	MoEFCC, GoI DoE, Govt. of West Bengal, CPCB, WBSPCB	Throughout the project cycle	All agencies including Contractor
Air (Prevention and Control of Pollution) Act, 1981, 1987	To prevent and control air pollution due to desiltation of Mundeswari	Consent to Establish (CtE)	WBSPCB	Before Establishment	Contractor
	River, Batching plants, diesel generator, hot mixing plant, stone crushers etc.	Consent to Operate (CtO)		Before Operation	Contractor
Notification on Air Pollution, Department of Environment, GOWB, March 2010 ²	Prohibits use of diesel generators not confirming to standards laid down by CPCB.	Consent to Establish (CtE)	WBSPCB	Before Establishment of DG set	Contractor
	Obtain CtE and CtO if generation capacity is more than > 15 KVA - for non-Industrial use ³	Consent to Operate (CtO)	WBSPCB	Before Operation of DG set	Contractor
Direction of West Bengal Department of Environment under the Air Act, 1981 Direction No. EN/3170/T-IV-7 /001/2009 dated: 10 th December 2009	 Lays out norms for control of air pollution from construction activities failure to comply will lead to legal action, stoppage of work and imposition of 'Pollution Cost'. 	No permits issued under this act	WBPCB	During civil works	Contractors
Water Prevention and Control of Pollution) Act, 1974, 1988	To prevent and control water pollution due to desiltation of	Consent to Establish (CtE)	WBSPCB	Before Establishment	Contractor
	Mundeswari River and 41 drainage canal, batching plants, diesel generator, hot mixing plant, stone crushers etc.	Consent to Operate (CtO)	WBSPCB	Before Operation	Contractor

Table 11: Applicable Relevant Acts, Policies, Legislations and Guidelines

² Source: <u>http://www.wbpcb.gov.in/writereaddata/upload/downloads/Download-41.pdf</u>

³ Source: <u>http://www.wbpcb.gov.in/pages/view/119/46-download</u>

Acts, Policies and Notifications	Key Requirement	Type of permit	Concerned Authority	Stage of applicability	Responsibility
(1)	(2)	(3)	(4)	(5)	(6)
Noise Pollution (Regulation and Control Rules) 2000 and amendments	Ambient Noise Standards for different areas and zones	No permits issued under this act	WBSPCB	During Implementation	Contractor
	(Contractor has to comply with the standard limits during implementation)				
Plastic waste Management Rules, 2016	To manage the plastic waste generated during project implementation	No authorization to be obtained	WBSPCB	During Implementation	Contractor
	(Plastic waste need to collected separately and disposed)				
Construction and Demolition Waste Management Rules, 2016	To manage construction waste resulting from construction, remodeling, repair and demolition of any civil structure.	No authorization to be obtained	WBPCB	During Implementation	Contractor
Hazardous and other Wastes (Management and Transboundary Movement) Rules, 2015	Provides procedures for spent oil, used engine oil, gear oil, hydraulic oil, turbine oil, compressor oil, industrial gear oil, heat transfer oil, transformer oil and their tank bottom sludges handling, storage and disposal facility (TSDF)	Requires Pollution Control Board's consent for handling hazardous waste	CPCB and WBPCB	Before Implementation	Contractor
West Bengal Trees (Protection and Conservation in Non-Forest Areas) Act, 2006 and Rules, 2007	Obtaining permission for felling or otherwise disposing of any tree	Obtain Permission before felling of tree. Compensatory afforestation shall be done in 1: 5 ratio	State Forest Department (State DFO)	Before Tree Felling	Respective DPMU
Indian Wildlife (Protection) Act, 1972 amended 1993 and Rules 1995; Wildlife (Protection) Amendment Act, 2002	An Act to provide for the comprehensive protection of wild animals, birds and plants found in an around Mundeswari river and Ramnabagan WLS area. This would cover matters concerning appointment of forest authorities, hunting of wild animals, protection of specified plants, trade commerce in	No permit issued under this Act	State wildlife boards	Before and during desiltation of Mundeswari river; Resection of canal near around Ramnabagan WLS	Contractor/ DPMU

Acts, Policies and Notifications	Key Requirement	Type of permit	Concerned Authority	Stage of applicability	Responsibility
(1)	(2)	(3)	(4)	(5)	(6)
	relation to plants and animals and prevention of any offences.				
Biological Diversity Act, 2002	An Act to provide for conservation of biological diversity, found in an around of Mundeswari river and other drainage canal proposed for desiltation.	No permit issued under this Act	West Bengal Bio-diversity board	Before and during desiltation of Mundeswari river & 41 drainage canal	Contractor/ DPMU
Public Liability and Insurance Act 1991	Protection from liability arising due to accidents from handling of hazardous chemicals	Contractor of project should take out Insurance policies providing for contracts of insurance so as he is insured against liability to give relief, before handling any such hazardous material	Dist. Collector	Before Implementation	DPMU / SPMU
Central Motor Vehicle Act 1988 and amendment Central Motor Vehicle Rules, 1989 and amendments till date	To minimize the road accidents, penalizing the guilty, provision of compensation to victim and family and check vehicular air and noise Pollution.	No permit issued under this Act, however the contractor has to ensure proper license, PUC, permits as required	District / Regional Transport Officer	During Implementation	Contractor
Ancient Monuments and Archaeological Sites and Remains Act, 1958	Conservation of cultural and historical remains; if any such archaeological wealth found during implementation of project activities specially during desiltation of Mundeswari river.	No permit issued under this Act, however the contractor shall inform respective department if any such archaeological wealth found	Archaeological Survey of India (ASI)	During Mundeswari desiltation	Contractor
WB Preservation of Historical Monuments and Objects and Excavation of Archaeological Sites Act, 1957	Conservation of cultural and historical remains; if any such archaeological wealth found during implementation of project activities specially during desiltation of Mundeswari river.	No permit issued under this Act, however the contractor shall inform respective department if any such archaeological wealth found	Directorate of Archaeology and Museums, GoWB	During Mundeswari desiltation	Contractor
Municipal Solid Waste Management Rule 2016	Generated weed waste and kitchen waste from camp site shall be stored separately and dispose of as per the directions of the local body from time to time. No waste shall be thrown, burn or buried on streets, open public spaces or in the drain or water bodies.	Obtaining authorization under solid waste management rules for handling and disposal of waste generated.	WBSPCB	Before weed clearing and camp operation	Contractor
WD Cout of WD	of in the drain or water bodies.	Dage 20 of 241			TDAN Conquis

Acts, Policies and Notifications	Key Requirement	Type of permit	Concerned Authority	Stage of applicability	Responsibility
(1)	(2)	(3)	(4)	(5)	(6)
Building & Other Construction workers (Regulation of Employmen & Condition of Service) Act, 1996	To regulate the employment and t condition of service of building and other construction workers and to provide for their safety, health and welfare measures	Obtaining labourer license	Chief Labour Commissioner, Government of West Bengal	Before commencement of civil work	Contractor
Contract Labour (Regulation and Abolition) Act, 1970	The Act is applicable to the establishments or Contractor of principal employer if they employ 20 or more contract labour. The Act provides for certain welfare measures to be provided by the Contractor to contract labour.	Contractor to obtain a Certificate of Registration as the principle employer and License	Chief Labour Commissioner, Government of West Bengal	Before Implementation	Contractor
The Inter-State Migrant Workmen (Regulation of Employment and Conditions of Service) Act, 1979	The Act is applicable to an establishment which employs 5 or more inter-state migrant workmen through an intermediary (who has recruited workmen in one state for employment in the establishment situated in another state). Certain facilities such as housing, medical aid, traveling expenses from home up to the establishment and back, etc. to be provided to inter- state migrant workmen	Contractor shall register with Labour Department	Chief Labour Commissioner, Government of West Bengal	Before Implementation	Contractor
The Child Labour (Prohibition and Regulation) Act, 1986	The Act prohibits employment of 1 children below 14 and 15 years of age in certain occupations and processes and provides for regulation of employment of children in all other occupations and processes. Employment of child labour is prohibited in Building and Construction Industry	No permit issued under this Act, however the contractor has to ensure nor- employment of child labour	Chief Labour Commissioner, Government of West Bengal	During Implementation	Contractor
Notification for use of fly ash, 2003 and subsequent amendment, 2016		No permit issued under this Act, however the DPMU has to explore possibility of fly ash use in civil work	MoEF&CC	Designing stage	DPMU/ Contractor

Acts, Policies and Notifications	Key Requirement	Type of permit	Concerned Authority	Stage of applicability	Responsibility
(1)	(2)	(3)	(4)	(5)	(6)
	Project activity involves construction activity like PCC lining, rehabilitation of regulating structure, flood wall construction.				
Insecticides Act, 1968, Rule 1971		No permit issued under this Act, however the DPMU of Agriculture department has to ensure non-use of banned pesticides		During operation	Department of Food Processing Industries and Horticulture
	Insecticides that are banned and restricted in India will not be promoted as part of the project activities				
Minimum Wages Act, 1948	The employer is supposed to pay not less than the Minimum Wages fixed by appropriate Government as per provisions of the Act if the employment is a scheduled employment. Construction of Buildings, Roads, Runways are scheduled employment	No permit issued under this Act, however contractor has to ensure that no construction workers are paid not less than the prescribed minimum wage	Chief Labour Commissioner, Government of West Bengal	During implementation of Civil work	Contractor
Equal Remuneration Act, 1979	equal wages for work of equal nature	No permit issued under this Act, however contractor has to ensure that equal wages are provided for work of equal nature to Male and Female	Chief Labour Commissioner, Government of West Bengal	During implementation	Contractor
Workmen Compensation Act, 1923	The Act provides for compensation in case of injury by accident arising out of and during the course of employment	No permit issued under this Act, however contractor has to record all cases of accidents and provide compensation	Chief Labour Commissioner, Government of West Bengal	During implementation	Contractor
West Bengal Inland Fisheries Act, 1984	-Act to conserve, develop, propagate, protect, exploitation of inland fish and fisheries -No discharge of wastewater, pollutants into inland water bodies that may affect fish	Prior permission is required to be obtained for any conversion/ filling up for development works	Dept. of Fishery, Govt. of West Bengal	Before desiltation of river/ canal	DPMU

Acts, Policies and Notifications	Key Requirement	Type of permit	Concerned Authority	Stage of applicability	Responsibility
(1)	(2)	(3)	(4)	(5)	(6)
	 Prohibits conversion of fishery area (any water area, naturally or artificially depressed land, irrespective of ownership, measuring 0.035 ha or more, which retains water for more than 6 months and capable of being used as fishery) for any other purpose -prohibits filling up fishery areas to convert into solid land, e.g., for any construction -Prohibits dividing water area into parts to make any part less than 0.035 ha -if conversion/ filling up is for development works, prior permission is required 				

Note: The responsibility of concerned authority as mentioned in column (6) pertains to fulfilling key requirements as mentioned in column (2) and obtaining necessary permit as mentioned in column (3).

In addition to the above Acts and Rules, the Contractor has to comply with the Factories Act, 1948; Employees State Insurance Act, 1948 etc.

33

3.1 Social Policies and Regulations

In this section, some of the policies and legislations of the Government of India and the Government of West Bengal are briefly discussed, that will have bearing on the Project. This is followed by a brief description of the project relevant development programmes and schemes being implemented by the Government of India and the Government of West Bengal. Later, at the end of the section, the World Bank Safeguard Policies are presented.

3.1.1 Land Acquisition Related Act / Policy

Government of West Bengal has issued a memorandum vide Gazette Notification, dated March 1, 2016 to ensure the optimal utilization of public funds and early implementation of projects where direct land purchase from land owners may become necessary. The salient features of the memorandum are;

The Right to Fair Compensation and Transparency in Land Acquisition, Resettlement and Rehabilitation (RFCTLAR&R) Act, 2013, enacted by the Government of India is the latest legislation. This is in force and supersedes all other old acts for land acquisition and to determining R&R activities. For land acquisition for different development projects, Government of West Bengal has published gazette notification dated March 1, 2016. The act shall apply, when the Government acquires land for its own use, hold and control, including for Public Sector Undertakings and for public purpose;

The Memorandum of Government of West Bengal for purchasing land for project purposes and RFCTLAR&R Act, 2013 will not be applicable to the WBMIFMP as the project does not involve any additional fresh land acquisition for the purpose of implementation of the project. The project will be executed within the river bed and ROW that belongs to Government. However, the Government of West Bengal has decided to compensate the encroachers and squatters for their temporary loss of livelihood due to project activities and impact on residential structures. The financial provisions of GITANJALI scheme of the Government of West Bengal will be adopted and accordingly eviction will be done from the embankment during implementation stage. It is also provisioned that for temporary purposes, farmers land may require to be utilized. In such cases, the concerned farmer / land holder / lease holder / registered share cropper will be compensated for crop loss along with provision of rendering rental value of the land. Refer Resettlement Action Plan (RAP) for details.

GITANJALI Scheme: The scheme is being implemented by the Department of Housing of Government of West Bengal. As per the scheme guidelines, the houses would be constructed by beneficiaries themselves and no contracting agency will be engaged for the purpose. The revised guidelines came into effect from 01/04/2014. As per the revised guidelines, the scheme serves the purpose of three categories of beneficiaries, i.e., (a) Poor People in Rural and Urban areas, (b) Poor People in Erosion/ Flood/ Other calamity affected/ Disaster prone areas, and (c) Poor People affected by Government Projects (As part of rehabilitation measures). The scheme follows the income-based criteria, i.e., the people having family income of Rs 6,000/- per month or less whereas people in the BPL list gets priority. The scheme is applicable to all over the state of West Bengal including Rural and Urban areas.

Provision of Land: The scheme is being implemented in rural areas on the land of the beneficiary. As per the guidelines, required land is to be provided by the beneficiary of his / her own land / patta land and must be free from all encumbrances. In case of urban areas where land of beneficiaries is not available, the Group Housing may be built on the land supplied by District Administration, Municipality or any Development Authority. The dwelling unit is in IAY (currently PMAY-G) pattern. It is mandated that district authority will provide a low-cost toilet in every case.

Cost of the Dwelling Units: The cost of dwelling unit is in line with the PMAY-G scheme, i.e., Rs.1.20 lakhs per unit of housing.

Implementation Modalities: The scheme is being implemented by Housing Department through District Magistrate of the concerned District. He will nominate one of the Additional District Magistrate of the District to look after daily activities of the scheme on his behalf. District Planning Officer of the District acts as the Nodal Officer of the scheme.

3.1.2 Panchayati Raj Act

As per the 73rd constitutional amendment act, 1992, the panchayats as the local self-government are empowered to plan execute and monitor certain activities as per the activity mapping. As per the status of devolution, 11 subjects have been fully devolved in the State of Maharashtra and 18 subjects / schemes are implemented by the PRIs. The act strengthens the decentralized governance system and promotes bottom-up planning. As per the act, the GP level plans are to be prepared in Gram Sabha which is having an important bearing on the planning process of the proposed project. The act is having both mandatory and discretionary provisions and of the mandatory provisions of the Panchayati Raj Act, the most critical are those that strengthen the structure of representative democracy and political representation at the local level. Some of the salient features of the mandatory provisions of the Act are;

- 1. The establishment in every state (except those with populations below 2 million) of rural local bodies (panchayats) at the village, intermediate and district levels (Article 243B)
- 2. Direct elections to all seats in the panchayats at all levels (Article 243C)
- 3. Compulsory elections to panchayats every five years with the elections being held before the end of the term of the incumbent panchayat in the event that a panchayat is dissolved prematurely, elections must be held within six months, with the newly elected members serving out the remainder of the five-year term (Article 243E)
- 4. Mandatory reservation of seats in all panchayats at all levels for Davits and Advises in proportion to their share of the panchayat population (Article 243D)
- 5. Mandatory reservation of one-third of all seats in all panchayats at all levels for women, with the reservation for women applying to the seats reserved for Davits and Advises as well (Article 243D)
- 6. Indirect elections to the position of panchayat chairperson at the intermediate and district levels (Article 243C)
- 7. Mandatory reservation of the position of panchayat chairperson at all levels for Davits and Advises in proportion to their share in the state population (Article 243D)
- 8. Mandatory reservation of one-third of the positions of panchayat chairperson at all three levels for women (Article 243D)
- 9. In addition, the act mandates the constitution of two state-level commissions: an independent election commission to supervise and manage elections to local bodies, much as the Election Commission of India manages state assembly and parliamentary elections (Article 243K); and a state finance commission, established every five years, to review the financial position of local bodies and recommend the principles that should govern the allocation of funds and taxation authority to local bodies (Article 2431).

The Article 243ZD, mandates the constitution of District Planning Committees to consolidate the plans prepared by both rural and urban local bodies. In order to facilitate. This is an essential pre-requisite for each tier of the Panchayati Raj system to prepare plans for its areas, as defined through Activity Mapping, and then for all these plans, along with plans of municipalities, to be "consolidated" by the District Planning Committees (DPC) as mandated by Article 243 ZD of the Constitution.

3.1.3 Agricultural Produce Market Committee Act, 2003

The Agricultural Produce Market Committee Act, 1963 (APMC, 1963) operate on two principles, i.e., (1) to ensure that farmers are not exploited by intermediaries (or money lenders) who compel farmers to sell their produce at the farm gate for an extremely low price; (2) all food produce should first be brought to a market yard and then sold through auction.

The specific objective of market regulation is to ensure that farmers are offered fair prices in a transparent manner. The APMC Act empowers state governments to notify the commodities, and designate markets and market areas where the regulated trade takes place. The Act also provides for the formation of agricultural produce market committees (APMC) that are responsible for the operation of the markets. The entire State is divided and declared as a market area wherein the markets are managed by the Market Committees constituted by the State Governments. Once an area is declared a market area and falls under the jurisdiction of a Market Committee, no person or agency is allowed freely to carry on wholesale marketing activities.

The RPF is prepared in accordance with the Right to Fair Compensation and Transparency in Land Acquisition, Resettlement and Rehabilitation (RFCTLAR&R) Act 2013; LARR Rule, 2015; Government of West Bengal Gazette Notification, dated March 1, 2016 for land acquisition and World Bank guidelines as set out in the Operational Policy OP 4.12 on Involuntary Resettlement.

3.2 World Bank Safeguard Policies

This section highlights the World Bank safeguard policies and their applicability to the project. The objective of these policies is to prevent and mitigate undue harm to people and their environment in the development process. These policies provide guidelines for Bank and borrower in the identification, preparation, and implementation of programs and projects. They also provide a platform for the participation of stakeholders in project design. In essence, the safeguard policies ensure that environmental and social issues are evaluated in decision making, help reduce and manage the risks associated with the project and provide a mechanism for consultation and disclosure of information. The safeguards policies of the World Bank are outlined in the table and the implications of these policies for the project are discussed.

Sl.	WB Safeguard	Objective & Purpose	Applicability
No.	Policies		•
1.	OP- 4.01 Environmental Assessment	The objective of this policy is to ensure that the Bank financed project is environmentally sound and sustainable.	Triggered
2.	OP- 4.04 Natural Habitat	The policy prioritises conservation of Natural Habitats for long term project sustainability.	Triggered
3.	OP- 4.09 Pest Management	This policy seeks to minimise and manage the environmental and health risks associated with pesticide use and promote and support safe, effective, and environmentally sound pest management. Application of pesticides is already at a higher stage in the project locations and likely increment in minimal. However, project will intend to promote integrated pest management principles.	Triggered
4.	OP- 4.10 Indigenous People	The policy aims at restoring the rights and cultural dignity of the indigenous people while ensuring receipt of proper social and economic benefits.	Triggered
5.	OP- 4.11 Cultural property	The policy emphasises preservation of cultural property in the project area, restoration of archaeological monuments and unique environmental features.	Triggered
6.	OP-4.12 Involuntary displacement and resettlement	The policy objective is to avoid involuntary displacement and resettlement as far as practicable by exploring viable alternatives. It also emphasises approach to improve the living standards of the displaced people, encourages community participation in implementation of resettlement activities and help the affected people regardless of their legal status on title of the land.	Triggered as project envisage displacement of encroachers / squatters (refer RAP for details); all are non-title holders
7.	OP- 4.36 Forestry	The policy gives importance to restoration of forest eco-system, which entails management and conservation methods of forest flora fauna and wildlife. No reserve forest will be affected.	Not Triggered

Table 12: World Bank Safeguard Policies and its Applicability

Sl. No.	WB Safeguard Policies	Objective & Purpose	Applicability
		However, trees on and near to the embankment (5 meters on both sides) will be affected.	
8.	OP-4.37 Safety of dams	The policy enforces adequate measures for ensuring safety of dams during its life cycles.	Triggered though dam is not located in project State.
		The project area is fed by water from 5 large dams located in the State of Jharkhand (Tehyghat, Tilayia, Konar, Panchet and Maithon).	
9.	OP- 7.50	This policy applies to any river, canal, lake, or similar body of	Not Triggered
	International Water Ways	water that forms a boundary between, or any river or body of surface water that flows through, two or more states.	
10.	OP- 7.60	This policy is concerned with any project in the disputed area/s	Not Triggered
	Projects in Disputed	concerning two countries	
	Areas		

Chapter 4: Environmental and Social Baseline

4.1 Introduction

The objective of conducting baseline survey of the existing environmental and social status in the study area is to provide a data base for predicting the likely changes that are expected in implementation of the project. This chapter deals with the approach for data collection, environmental scoping / identification of social and environmental attributes and baseline survey details. As the project activities are limited to the river and canal systems of five project districts, surrounding environments of project activity zones were also considered for baseline study. 3 km. influence zone from project activity zone was considered for each category -1 project activity and rapid assessment was done for category -2 activities. Category -1 activities (desiltation of Mundeswari River and 41 nos. drainage canal) are concentrated at Howrah and Hooghly districts.

4.2 Data Collection

Baseline data were collected through sight visits and on sampling basis, interaction with local people and discussion with project authority, stakeholder consultation, collection of data from relevant project records, collected data from secondary sources and analysis. The studied parameters include land, water, air, noise, soil, sediment and biological environment as well as the pre-project Socio–economic status of the people of study area.

4.3 **Primary Baseline Data**

The primary baseline information on different social and environmental components were collected through field survey. Field surveys were carried out to collect information on the major social and environmental features such as human settlements, forest, trees within RoW of the embankment, waterbodies, sensitive locations, air, water, noise and soil quality etc. Further primary samples surveys for the environmental components, such as air, surface water, noise and soil characteristics that are critical in the context of the project were carried out during the study period.

Sampling stations are strategically located in and around the project sites. Soil & Water samples were collected as per recommended procedure. Suitable equipment was used to record Air quality and Noise level at site / near to site. Literature and authentic records were consulted to study the Environment & Socio–Economic status concerning the study areas. Status of pre-project social and environmental conditions were considered in three aspects, i.e., (1) physical environment, (2) biological environment and (3) social environment.

4.4 **Physical Environment**

Baseline environmental parameters for physical environment include survey for pre-project status of land, air, water and climatic conditions of the study area.

4.4.1 Physiography

The study area is flat and plain areas and topographically, it is a vast low lying plain. The area is devoid of hill locks and terrine is smooth. It is the alluvial plane area and known for agricultural activities. The physiography of the study area is presented in the map.

Sl.	Project	inci y .	Locations in Project Areas Physiography
No.	Locations	1	
1	Mundeswari River	1.	River bed of entire stretch proposed for desiltation is almost 2-meter-high than Damodar (Amta) channel. Entire 20 km. stretch remain almost dry throughout the
		2.	year except presence of water only in few pockets. Embankment on both side of river is in-continuous (due to incomplete activity
		3.	under Lower Damodar Improvement Project). Both side of river is almost unapproachable due to non-presence of permanent
		4.	embankment. Sand mining is very common practice in this stretch.
		5.	Human settlement on immediate either side of river is very less. However
		6.	moderately dense habitat observed at a distance of 1 km. Entire terrain is flat and plain. River bed and nearby settlement and agricultural
		7.	land height is almost equal throughout the stretch proposed for desiltation. Entire land is very much fertile. Potato is main cash crop in this area. Paddy cultivation during rainy season is very common practice in this flood prone area. No agricultural land found un-cultivated during our field visit in the month of September, 2018.
		8.	Set back zone is almost 200- 300 meter (width) throughout the 20 km. stretch. Settlement on river side is relatively less on either side of river. Any kind of agriculture practice is not observed on set-back zone (mainly due to heavy deposition of fine sand).
		9.	There exists no forest patch within work zone as well as 3 km. influence zone. Biological diversity is relatively rich with compared to any other project area. Small and medium size tree is present on either side of the river.
		10.	Occurrence of 2-3 breaching / year is very common in this area.
			Presence of wetland/ water body within 3 km influence zone is relatively more than Damodar left embankment.
		12.	Socio-economic condition of near around villages are relatively poor with respect to Damodar Right and Left embankment – mainly due to regular flood occurrence. Few pucca house observed in this stretch.
		13.	Within village road infrastructure is mostly concrete and good enough to connect with nearby small towns.
		14.	Human settlement areas are almost 3-4 feet above the level of agricultural land or berm land level.
		15.	Any water scheme is not withdrawing water from this stretch. Presence of any manufacturing industry is void because of dryness of river throughout the year except rainy season. There exist no manufacturing or polluting industry within 3 km influence zone.
		16.	Education infrastructure like- school, college library is relatively less than Damodar left and right embankment area.
		17.	Presence of burning ghat, mandir, bedi, club house, shop, electric post, pump house and etc. on alongside of river is relatively less with compared to Damodar
		18.	left and right embankment side. Few households practice fishing mainly on Damodar river- as Mundeswari remain dry throughout the year except rainy season. Fisherman practice fishing on
		19.	Mundeswari river only during monsoon season. Drinking water is mainly provided by means of hand pump. However, many of
			them are slightly saline affected mainly due to saline water ingression during flood.
		20.	There exists no natural drain within 3 km radius on both side of Mundeswari. However, more than 50 nos. of canal crisscrossing in Hooghly district- which are mainly rainfed.
2	Damadar Left	1.	Entire terrain is flat and plain.
	Embankment	2.	Entire land is very much fertile.
		3.	There exists no forest patch within work zone as well as 3 km. influence zone. However, Huge number of small, medium and long size tree is present on either bank of embankment.

Table 13: Physiography of Study Locations in Project Areas

Sl. Project	Project Physiography						
No. Locations							
	 Huge number encroachers / squatters present within work zone of flood wall construction and embankment strengthening. Human settlement is observed majorly on country side of the embankment throughout the linear stretch of embankment. Villages located along embankment are relatives less developed with respect to other villages located beyond 3 km. radius. Educational infrastructure like – college, library is not present within 3 km. radius of work zone. However, primary school, secondary and higher secondary school and primary health center is located within villages located within 3 km. radius. District hospital is located at nearby town Amta. Anganwadi centre is located within 3 km. radius of work zone. Presence of wetland/ water body within 3 km influence zone is less with compared to right bank. Any water scheme is not withdrawing water from this stretch. Presence of any manufacturing industry is almost nil because of dryness of river throughout the year except rainy season. There exist no manufacturing or polluting industry within 3 km influence zone. Nearby small town Amta is only approx. 2 km away from 0.0 km chainage of Damodar left embankment Presence of burning ghat, mandir, bedi, club house, shop, electric post, pump house and etc. within work zone as well as influence zone is shown in Annexure-11. Many people practice fishing on river water. Village roads are either Pucca or Murrom layered. Drinking water is mainly provided by means of hand pump. 						
3 Damodar Right Embankment	15. Sand mining is not observed in this stretch.						

Sl.	Project	Physiography
No.	Locations	
		double stored / single stored pucca house observed in this stretch. However, human settlement is almost 0.5 km away from embankment site.15. Within village road infrastructure is good enough with compared to embankment road.
		16. Ring band is observed at this side almost all along the river.17. Human settlement areas are almost 3-4 feet above the level of agricultural land or berm land level.
		18. Any water scheme is not withdrawing water from this stretch. Presence of any manufacturing industry is void because of dryness of river throughout the year except rainy season. There exist no manufacturing or polluting industry within 3 km influence zone.
		 Nearby small town located at Dihivurshut area- less than 1 km. away from Dihivursut ferry ghat (0.0 km. chainage of DR embankment).
		20. Presence of burning ghat, mandir, bedi, club house, shop, electric post, pump house and etc. within work zone is negligible with compared to left bank.
		Establishment within work zone is shown in Annexure- 11. 21. Fishing practice on river water on is relatively less with compared to left bank area.
		22. Drinking water is mainly provided by means of hand pump. However, many of them are slightly saline affected mainly due to saline water ingression during flood.
		23. Sand mining is not observed in this stretch.
		24. There exist many natural as well as man-made drain within influence zone.
4	Hurhura Left Embankment	intersects Palashpur, Hayatpur, Sibgeche and Salbaga.
		2. Entire terrain is flat and plain.
		3. Agricultural land on country side is very much fertile. Set back zone is almost nil
		throughout the canal stretch.
		4. There exists no forest patch within work zone as well as 3 km. influence zone. However, Huge number of small, medium and long size tree is present on either
		bank of embankment.
		5. Huge number encroachers / squatters present within work zone of flood wall
		construction and embankment strengthening.
		6. Presence of wetland/ water body within 3 km influence zone is less with compared
		to Damodar left embankment.
		7. Any water scheme is not withdrawing water from this stretch. There exist no manufacturing or polluting industry within 3 km influence zone.
		8. Nearby small town Chapadanga is only approx. 20 km away from this left embankment
		9. Presence of burning ghat, mandir, bedi, club house, shop, electric post, pump
		house and etc. within work zone as well as influence zone is shown in Annexure- 11.
		10. Human settlement is observed at Mastafa-para on country side.
		11. Many people practice fishing on canal water.
		12. Village roads are mostly kutcha or morum layered.
		13. Drinking water is mainly provided by means of hand pump.
		14. Illegal sand mining is observed in this stretch.
5	Upper Rampur	1. Proposed work zone of Left embankment of Upper Rampur is situated over 3 blocks namely Udainarayanpur, Khanakul-I & II. It intersects almost 13 villages
		[Mastafapur, Balaichak, Chingra, Chabbish (24) pur, Ramsaran, Dhara simul,
		Kangrai, Pacharul, Etarai, Goza, Piar pur, Horal and Rampur)
		2. Entire terrain is flat and plain.
		3. Agricultural land on country side is very much fertile. Setback zone is almost nil
		throughout the canal stretch. There exists no forest patch within work zone as well as 3 km influence zone
		4. There exists no forest patch within work zone as well as 3 km. influence zone. However, Huge number of small, medium and long size tree is present on either bank of embankment.

SI.	Project	Physiography
No.	Locations	
		5. Huge number encroachers / squatters present within work zone of flood wall construction and embankment strengthening.
		6. Presence of wetland/ water body within 3 km influence zone is very high with compared to Hurhura left embankment. Borrow pit is observed on country side throughout continuous stretch of canal. Country side is very low lying.
		7. Nearby small town Chapadanga is only approx. 30 km away from this left embankment
		8. Presence of burning ghat, mandir, bedi, club house, shop, electric post, pump house and etc. within work zone as well as influence zone is shown in Annexure-11.
		9. Huge human settlement is observed at 24-pur Bazar area. This area is one of major source of canal pollution due to thronging of vegetable waste from local market place to canal water.
		 Bibhudhar Gramin Hospital is located almost 2.5 km away from Rampur canal. Shemro Pvt. School is located almost 3 km. away from Rampur canal.
		 In Shemio I ve School is located annost 5 km away nom Rampar canal. Jute is prime cash crop after potato. Through-out the canal Jute cultivation is very common practice.
		13. Canal water looks very dirty due to practice of jute making in canal water.
		14. Canal water remains almost stagnant throughout the year.
		15. Entire embankment road is kutcha.
		16. Village roads are mostly kutcha or morum layered.
		17. Drinking water is mainly provided by means of hand pump.

4.4.2 Agroclimatic Zone

The physiographic setting of the State come under three Agroclimatic Regions. Agriculturally, the three broad regions are Eastern Himalayan Region (Zone II), Lower Gangetic Plain Region (Zone III) and Eastern Plateau & Hilly Region (Zone VIII). Three broad regions are further stratified into six agroclimatic sub regions. Salient features of these sub regions are as follows. Different parts of the project districts fall under different agroclimatic zone. The project district Bankura falls under old alluvial zone and red lateritic zone. Hooghly district share two agroclimatic zones, i.e., old alluvial zone and new alluvial zone. The project district Bardhhaman falls under three agroclimatic zones. Project districts by agroclimatic zone is presented in the table below.

Table 14: Districts	hy Agroclimatic	Zone and Main	Crons Grown
I GOTC I I. DISTICT	o y ngroennane	Done and ment	crops cronn

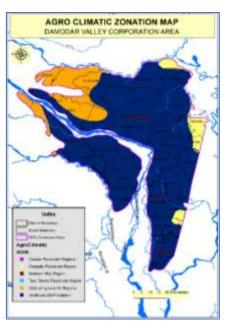
Sl. No.	Agroclimatic Zone	Area (ha)	Project Districts	Main Crops
1	Old Alluvial Zone	17,53,757 (20.20%)	Bankura, Howrah, Hooghly, Bardhhaman,	Rice, wheat, maize, jute, mustard, Niger, groundnut, sesame, linseed, lentil, black gram, green gram, pigeon pea, vegetables etc.
2	New Alluvial Zone	15,30,415 (17.62%)	Bardhhaman, Hooghly, and Howrah	Rice, wheat, maize, jute, green gram, black gram, pigeon pea, lentil, rapeseed, mustard, groundnut, sesame, linseed, Niger, vegetables etc.
3	Red Lateritic Zone	24,84,244 (28.61%)	Part of Bardhhaman and Bankura	Rice, maize, millets, vegetables, Niger, toria, safflower, mustard, sesame, pulses, potato, vetiver, sabai etc.
4	Coastal Saline Zone	14,56,879 (16.77%)	Howrah	Rice, chilli, vegetables, sunflower, sesame watermelon, Lathyrus etc.

Source: SOE Report; Data in parenthesis indicate the percentage of land under the concerned agroclimatic zones. Note: Districts in Bold are the project districts The project location in the DVC command area basically falls in to three agroclimatic zones, i.e., (1) Vindhiyan Old Flood Plain, (2) Undulating lateritic region and (3) Gangatic flood plain region. The map of DVC command area and project locations are presented in the map.

4.4.3 Geology

The area is basically comprising of sand, silt and clay whereas some part is having laterite and sandstone. The hydrogeological maps of the project locations by block are present below. The project area is mainly covered by alluvial and deltaic of Sub-Recent and Recent time geographical area occupied by the unconsolidated sedimentary deposits of the Quaternary period.

Howrah and Hooghly districts of project area are a part of the Bengal basin located close to the main sea (Bay of Bengal). The area forms a part of the lower Gangetic delta plain underlain by



Recent to Tertiary sediments. The top most sediment, belonging to recent alluvium consisting of clay, *kankar* and at some places, laterite gravel. Again clay, silt, sand and gravel constitute the major subsurface geology of the area. In this region, alluvial sediments occur in rhythmic pattern represented by alternate layers of sand, silt and clay. Sand beds are grayish, micaceous, find to course grained, which is very important from the point of ground water storage. Fairly persistent clayey layers separate these sand beds generally. In deeper level (>290m) the unconsolidated sediments are generally argillaceous and do not hold much scope for ground water development. The lithology of the project districts and state as whole is given in below Table.

Tubi	e 15: Lithology of project arec	ı	
SN	Formation Type	Age Group	Lithology
Ι	Semi Consolidated/	Quaternary Upper	Recent Alluvium, Clay, Silt, Sand, Gravel, Pebble,
	Unconsolidated	Tertiary	Calcareous Concretion etc
	Formations		Older Alluvium and Laterites, Silt, Sand, Ferruginous Concretions, Lithomargic Clay, Gravels, Pebbles, Cobbles etc.
		Tertiary Mesozoic	Siltstone, Claystone, Grit, Sandstone, Shale,
		Upper Palaeozoic	Conglomerate, Limestone, including intrusive
2	Consolidated Formations,	Mesozoic Palaeozoic	Basalt with inter-trapped clay
	Sedimentaries Meta-	Tertiary Pre-	Sandstone, Dolomite, Limestone
	Sedimentaries Effusive	Cambrian	
	Basal Crystalline	Pre-Cambrian	Slate, Quartzite, Phyllite, Schist, Gneiss, Marble
		Achaean	Gneissic complex and associated intrusive (Post -
			Achaean)

Table 15: Lithology of project area

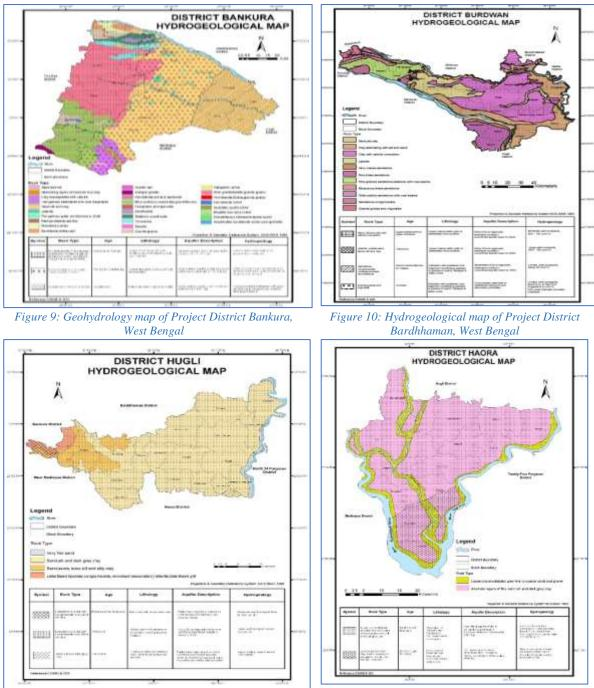
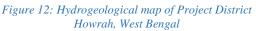


Figure 11: Hydrogeological map of Project District Hooghly, West Bengal



4.4.4 Earthquake Zone

Based on the degree of proneness to seismic hazards, the Bureau of Indian Standards (BIS) has categorized the entire country into five zones. The Zone I is having lesser degree while Zone V signifies highest order of proneness to seismic hazards. According to the seismic hazard map of India, the project districts lies in Zone III.

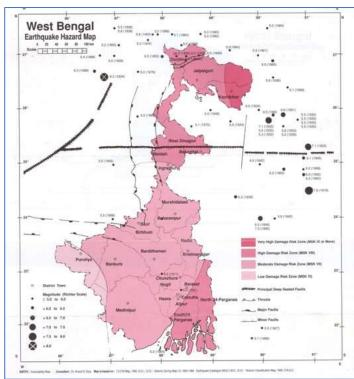


Table 16: Project Districts Under Seismic Zone

Project District	Earth Quake Zone
Bankura	III
Bardhhaman	III
(Purba & Paschim)	
Hooghly	III
Howrah	III

Figure 13: Earthquake Hazard Map of West Bengal Source: West Bengal Disaster Management Department

4.4.5 Meteorology

4.4.5.1 Temperature

To study the meteorological parameters of the study area, available IMD data was used which are reflected in Table 17. The project locations witness hot summer from March to June and the maximum temperature has been recorded as high as 41 °C in the month of April. July onwards the area experiences the monsoons. The project area gets rainfall from South Western monsoon. The usual rainfall occurs for a period of four months (June to September) during monsoon. Maximum rainy days during this fourmonth period are around 107 days in Hooghly district. The South-West monsoon lasts from mid-June to mid-September and the area receives more than 80% of the annual rainfall during the period. The normal annual rain fall in project area varies between 1422 mm to 1625 mm. Winters season extends between the months of October to February. These months experience a maximum temperature of 33 °C in October and minimum temperature of 12 °C in the month of December as well as January. During study period the predominant wind direction was Southerly.

Station Name	January		February M		Ma	arch Ap		oril M		ay	Ju	June	
	Max	Min	Max	Min	Max	Min	Max	Min	Max	Min	Max	Min	
Mogra	23	13	27	17	33	20	39	27	38	29	35	28	
Bardhhaman	25	12	28	15	33	19	38	26	39	26	37	26	
Uluberia	24	12	29	16	32	20	38	27	37	26	34	26	
Bankura	26	13	29	15	34	19	41	24	39	25	38	26	
Max	26	13	29	17	34	20	41	27	39	29	38	28	
Min	23	12	27	15	32	19	38	24	37	25	34	26	

Table 17: Mean Maximum and Minimum Temperature in Project Area for 2014

Station Name	Ju	ıly	Aug	gust	Septe	mber	Octo	ober	Nove	mber	December		
	Max	Min	Max	Min	Max	Min	Max	Min	Max	Min	Max	Min	
Mogra	33	26	33	26	33	28	32	25	28	20	24	15	
Bardhhaman	32	26	31	26	32	25	31	24					
Uluberia	34	26	33	25	34	27	33	26	30	20	26	13	
Bankura	33	26	33	26	33	26	32	23	31	16	27	12	
Max	34	26	33	26	34	28	33	26	31	20	27	15	
Min	32	26	31	25	32	25	31	23	28	16	24	12	

Source: Meteorological Department, Govt. of India

4.4.5.2 Rainfall

Catchment area of Damodar River experiences seasonal rains due to the South- West Monsoon every year and depending upon the intensity of the storms, floods occur. During the monsoon season, the rainfall in the area is mainly due to either the passage of depressions over and near the area or active monsoon conditions due to accentuation of the seasonal trough. The normal track of the monsoon depression from Bay of Bengal towards Orissa-West Bengal coast in west north- west direction lies to the south of Damodar valley. The Damodar is a shallow, wide, seasonal and flashy river. During the rains, its flow is torrential; and in the hot weather, it reduced drastically.

There are three rain gauge station namely Durgapur, Champadanga and Amta situated within entire project area. Month wise cumulative rainfall data as recorded in these three rain gauge stations during monsoon season are presented in the tables below by district. The normal annual rainfall in the project area varies from 1422 to 1625 mm. The season wise and annual rainfall in the project districts is presented in the table below.

Table 18: Season wise average annual rainfall

Sl. No	. District	Normal Rainfall in mm									
		Monsoon	Non-monsoon	Total							
1	Bankura	1109	313	1422							
2	Bardhhaman	1140	356	1496							
3	Howrah	1208	417	1625							
4	Hooghly	1137	386	1523							
	Average	1148.5	368	1516.5							

Source: Ground Water Year Book of West Bengal & Andaman & Nicobar Islands (2014-15)

Damodar, Mundeswari and Amta channel are the main three rivers flowing in DVC command area. Many irrigation and drainage canal receive water mainly from these three rivers. There are total 14 rain gauge station installed by different agency on these three rivers. Out of total 8 rain gauge stations located over river Damodar 4 falls in Jharkhand district. Rainfall measurements of these rain gauge indicates substantial amount of rainfall receive by these three rivers system.

Sl.	River	District	Location of Rain	Туре	District wise	Total Seasonal
No.			Gauge Station		Normal Annual	Rainfall (mm)
					Rainfall (mm)	
1	Damodar	Kodarma	Tilaiya	CWC	1116.20	1195.40
2		Bokaro	Tenughat	CWC	1247.50	1051.10
3		Dhanbad	Maithon	CWC	1355.20	1473.60
4		Dhanbad	Panchet	CWC		1423.80
5		Bardhhaman	Asansol	CWC	1315.20	1227.40
6		Bardhhaman	Durgapur	CWC		1257.92
7		Bardhhaman	Bardhhaman	ORG		1125.50
8		Bankura	Sonamukhi	ARG	1330.90	1128.95
9	Mundeswari	Bardhhaman	Seharabazar	ORG	1315.20	827.00
10		Bardhhaman	Raina	ORG		599.00

Table 19: Total Seasonal Rainfall in different Rain-gauges during Monsoon, 2016

Sl. No.	River	District	Location of Rain Gauge Station	Туре	District wise Normal Annual Rainfall (mm)	Total Seasonal Rainfall (mm)
11	Amta Channel (Damodar)	Hooghly	Champadanga	ORG	1418.70	636.75
12		Hooghly	Singur	ORG	1600.00	979.75
13		Howrah	Amta	ORG		1273.00
14		Howrah	Domjur	ORG		1002.72
	Total (Damodar + Mundeswari + Amta)				1337.36	1085.85

Note: CWC: Central Water Commission, ORG: Optimal Rain Gauge, ARG: Automated Rain Gauge

Bankura: It is evident that during 2014 and 2015, quantum of rainfall was less in comparison to other three years, i.e., 1075.5 mm and 1127.2 mm. respectively. However, in 2013, the district received 60.21 percent of total annual precipitation during JJAS (June, July August and Sept.) which increased gradually till 2016 and marginally reduced during 2017 (82.46 percent during 2014, 84.0 percent during 2015, 86.41 percent during 2016 and 77.49 percent during 2017). So, monsoon months are gradually experiencing high rainfall and rainfall during post-monsoon months have decreased.

Table 20: Month wise rainfall from 2013-17 in Bankura

YEAR	J	AN	F	ЕВ	M	IAR	A	PR	Μ	AY	J	UN	J	UL	A	UG	SI	EPT	OCT		NOV		DEC	
	R/F	%DEP	R/F	%DEP	R/F	%DEP	R/F	%DEP	R/F	%DEP	R/F	%DEP	R/F	%DEP	R/F	%DEP	R/F	%DEP	R/F	%DEP	R/F	%DEP	R/F	%DEP
2013	0.9	-93	15.0	-17	22.9	4	72.6	100	342.4	412	369.7	72	289.8	-4	368.4	27	260.8	8	398.0	278	0.0	-100	0.0	-100
2014	0.8	-93	38.3	113	8.0	-64	3.3	-91	84.7	27	85.7	-60	313.7	3	323.4	11	164.1	-32	53.2	-49	0.0	-100	0.3	-97
2015	17.4	45	1.5	-91	7.1	-68	85.6	136	55.9	-16	152.2	-29	467.5	54	230.6	-21	96.5	-60	12.7	-88	0.0	-100	0.2	-98
2016	6.1	-49	10.2	-43	15.6	-29	0.8	-98	101.3	51	175.1	-19	264.8	-13	445.5	53	268.9	11	46.9	-55	0.7	-93	0.0	-100
2017																								
Sourc	Source: Customized Rainfall Information System (CRIS), Hydromet Division, India; Meteorological Department, Ministry of																							
Earth	Sci	ences	; < <u>h</u>	ttp://ł	ıydr	o.imd	.gov	v.in/hy	/dror	netwe	b/(S	(vuluk	e45v	v5upc	exmi	gpsnm	nt55))/Dist	rictR	aifall.	asp	<u><</u> >		

Bardhhaman: The district Bardhhaman also reflect more or less similar trend like that of Bankura. In 2013, the district received 61.71 percent of the total annual rainfall in the monsoon months (JJAS) and rest rainfalls were in the pre-monsoon and post-monsoon period. In the year 2014, 2015 and 2016, the district received maximum rainfall during monsoon (85.18 percent in 2014, 85.55 percent in 2015 and 84.10 percent in 2016) and rainfall in other months was relatively less. In 2017, the district received 69 percent of the total annual rainfall during monsoon of the total rainfall of 1668 mm.

Table 21: Month wise rainfall from 2013-17 in Bardhhaman YEAR FEB MAR MAY JUL AUG SEPT ОСТ NOV APR R/F %DEP R/F
 10
 175.1
 122
 210.2
 6
 145.5
 -51

 -98
 74.6
 -5
 233.9
 18
 280.6
 -5
 41.5 342.5 243 0.0 -100 0.0 -100 2013 -21 4.6 -77 145.5 -51 341.1 20 250.7 6.8 -36 17.5 0 256.5 -10 195.3 -22 23.9 -76 0.0 -100 0.7 -88 2014 1.1 -90 35.1 58 32.0 62 0.7 -98 74.6 587.3 100 285.8 2015 8.5 -20 10.1 -54 29.4 48 76.3 102 64.2 -19 338.1 71 0 111.8 -55 34.1 -66 0.0 -100 0.9 -85
 2016
 13.5
 26
 29.3
 32
 15.0
 -24
 10.0
 100
 120.0
 12
 182.5
 -8
 263.9
 -10
 463.5
 62
 274.5
 9
 443.
 -56
 10.9
 -84
 0.0
 -100
 120.0
 52
 182.5
 -8
 263.9
 -10
 463.5
 62
 274.5
 9
 443.
 -56
 1.9
 -84
 0.0
 -100
 20.0
 52
 182.5
 -8
 263.9
 -10
 463.5
 62
 274.5
 9
 443.
 -56
 1.9
 -84
 0.0
 -100

 2017
 1.2
 -88
 0.0
 -100
 32.6
 65
 28.3
 -25
 171.2
 117
 255.8
 29
 464.1
 58
 252.9
 -11
 178.2
 -29
 260.1
 161
 14.5
 27
 9.1
 51
 44.3 -56 1.9 -84 0.0 -100 Source: Customized Rainfall Information System (CRIS), Hydromet Division, India Meteorological Department, Ministry of Earth Sciences<<u>http://hydro.imd.gov.in/hydrometweb/(S(vuluke45w5upcxmigpsnmt55))</u>/DistrictRaifall.aspx>

Hooghly: Between 2013 to 2017, the district received average annual rainfall of 1336.96 mm with variance in receipt of rainfall during pre-monsoon, monsoon and post monsoon. The rainfall received during monsoon was 67.30 percent of the total annual rainfall which increased during 2014-2017. In the year 2013, percentage of departure from actual rainfall during June was (-)8.0 which increased to (-)23.0 during 2017. Similarly, highest percentage of departure in the month of July was in the year 2015, i.e., 112 percent and highest negative departure in 2015 in the same year (2015). In post-monsoon months, i.e., in November and December, percentage of departure was (-)100.0 percent during 2013 and 2014 and 188 percent during 2017.

Table 22: Month wise rainfall from 2013-17 in Hooghly

YEAR	J	IAN	F	EB	N	MAR		APR		MAY		UN	J	UL	Α	UG	SI	EPT	0	ОСТ	NOV		DEC	
	R/F	%DEP	R/F	%DEP	R/F	%DEP	R/F	%DEP	R/F	%DEP	R/F	%DEP	R/F	%DEP	R/F	%DEP	R/F	%DEP	R/F	%DEP	R/F	%DEP	R/F	%DEP
2013	2.1	-82	8.9	-67	2.4	-91	56.5	12	93.7	-14	223.9	-8	221.4	-30	287.0	8	186.6	-23	282.8	177	0.0	-100	0.0	-100
2014	0.0	-100	44.0	65	19.5	-31	0.1	-99	78.6	-28	218.3	-10	239.9	-24	289.1	9	190.5	-22	34.4	-66	0.0	-100	0.0	-100
2015	9.1	-24	4.1	-85	16.0	-43	62.4	23	54.0	-50	299.5	23	671.6	112	188.0	-29	215.3	-11	27.2	-73	0.1	-99	1.8	-74
2016	1.3	-89	14.0	-47	20.3	-28	0.0	-100	85.3	-21	166.2	-32	253.0	-20	347.1	31	242.8	0	75.9	-26	12.7	-21	0.0	-100
2017	017 0.0 -100 0.0 -100 23.9 -15 11.8 -77 115.2 6 186.6 -23 434.6 37 227.0 -14 180.8 -26 212.4 108 25.2 58 19.9 188																							
Sourc	Source: Customized Rainfall Information System (CRIS), Hydromet Division, India Meteorological Department, Ministry of																							
Earth	ı Sci	ences	<ht< td=""><td>tp://hy</td><td>vdro</td><td>.imd.s</td><td>gov.</td><td>in/hvo</td><td>drom</td><td>etweb</td><td>/(S()</td><td>uluke</td><td>245w</td><td>5upcy</td><td>mig</td><td>osnmt</td><td>55))/</td><td>Distri</td><td>ctRa</td><td>ufall.a</td><td>spx</td><td>></td><td></td><td></td></ht<>	tp://hy	vdro	.imd.s	gov.	in/hvo	drom	etweb	/(S()	uluke	245w	5upcy	mig	osnmt	55))/	Distri	ctRa	ufall.a	spx	>		

Howrah: The district received major part of its annual rainfall during monsoon months (JJAS), ranging between 72.10 percent during 2013 to 86.68 percent during 2015 and 74.83 percent during 2017.Trend of percent of departure from the actual rainfall is more or less same to other project districts. However, there is a negative departure in the month of June and September in all the five years whereas negative departure from actual rainfall observed in three years during July and August.

Table 23: Month wise rainfall from 2013-17 in Howrah

YEAR	J	AN	F	EB	N	IAR	Α	APR		MAY		UN	J	UL	Α	UG	SI	EPT	OCT		NOV		DEC	
	R/F	%DEP	R/F	%DEP	R/F	%DEP	R/F	%DEP	R/F	%DEP	R/F	%DEP	R/F	%DEP	R/F	%DEP	R/F	%DEP	R/F	%DEP	R/F	%DEP	R/F	%DEP
2013	5.8	-52	9.6	-61	9.9	-69	40.2	-24	99.4	-21	228.1	-2	310.2	-10	550.0	67	249.1	-18	352.6	256	0.0	-100	0.0	-100
2014	0.1	-99	54.2	118	19.5	-39	0.0	-100	103.6	-18	161.8	-31	224.9	-34	362.6	10	280.4	-8	24.0	-76	0.0	-100	1.2	-88
2015	9.8	-20	4.2	-83	10.0	-69	101.1	92	68.3	-46	227.9	-2	854.4	149	180.8	-45	202.2	-34	25.7	-74	0.0	-100	6.0	-41
2016	0.4	-97	104.1	318	8.8	-73	0.0	-100	52.0	-59	119.0	-49	334.6	-3	309.5	-6	214.1	-30	74.4	-25	59.0	88	0.0	-100
2017																								
Sourc	Source: Customized Rainfall Information System (CRIS), Hydromet Division, India Meteorological Department, Ministry of																							
Earth	ı Sci	iences	<htt< td=""><td>p://hv</td><td>dro.</td><td>imd.g</td><td>ov.i</td><td>n/hvdr</td><td>ome</td><td>tweb/</td><td>(S(v</td><td>uluke</td><td>45w5</td><td>Supexi</td><td>migp</td><td>snmt:</td><td>55))/</td><td>Distri</td><td>ctRa</td><td>ifall.a</td><td>SDX)</td><td>></td><td></td><td></td></htt<>	p://hv	dro.	imd.g	ov.i	n/hvdr	ome	tweb/	(S(v	uluke	45w5	Supexi	migp	snmt:	55))/	Distri	ctRa	ifall.a	SDX)	>		

Note: (1) The District Rainfall in millimetres (R/F)
(2) % Dep. are the Departures of rainfall from the long period averages of rainfall for the District.
(3) Blank Spaces show non-availability of Data

4.4.5.3 Relative Humidity

Normally, June to January months are humid and February to May are dry. The relative humidity (expressed in percentage) is maximum in the month of July, October and January. It touches 90% (in Bankura) in the month of October and lowest being 71 % (in Bankura & Bardhhaman) respectively in the month April and February. The maximum relative humidity ranges from 71 to 90% in morning hours and 50 to 65% in the evening hours. Relative humidity is given in below table

Station	January	February	March	April	May	June	July	August	September	October	November	December
Bankura	88	77	72	71	73	74	89	87	87	90	85	85
Bardhhaman	82	71	75	74	75	78	88	85	85	88	72	73
Kolkata (Adjacent to Howrah)	84	75	79	76	75	78	86	86	84	87	78	73
Krishnagar (Adjacent to Hooghly)	87	84	85	84	85	84	88	86	83	85	75	79

Table 24:Relative Humidity (in %) by station and month

Source: West Bengal State Marketing Board

4.4.5.4 Wind

The predominant wind direction in the DV command area is Southerly during both morning (22% of time), and evening hours (24% of time). The calm period prevails for 5.1% of time during morning hours and 61% of time in the evening hours. The mean wind speed ranges between 2.6 km/h and 9 km/h. Generally, April to June is windy as compared to other months. The region has clear visibility even more than 20 km for over 250 days in a year. The occurrence of thunders in the state area ranges between 18 and 58 days. The cyclonic storms over the Bay of Bengal particularly in the south and south western parts of the state cause widespread dark rain bearing clouds, which in turn lowers the temperature and cause high relative humidity and sultry weather conditions.

4.5 Ground Water Utilization

Availability of surface water for cultivation has not changed during Kharif in the studied villages in the command area of the project sites in last five years. But, in 35.7 percent cases, there is short supply of water during Rabi and 41.5 percent short supply in Boro season in comparison to the situation 5 years

before. As a result, ground water extraction and utilization has increased in the nearby villages in the command area in last five years. Growth in utilization of ground water during kharif is less than that of Rabi and Boro. About 9 percent farmers have been extracting more ground water in Kharif in comparison to earlier years (5 years before) whereas 28.4 percent farmers extracting more ground water for irrigation during Rabi and 30.5 percent farmers in Boro season. Overall, it is evident that ground water extraction and its use for agricultural purposes has increased in the command area with the reduced supply of surface water. As the project intends to provide surface water supply in the existing command area, it is expected that it will reduce the ground water dependency. Further conjunctive water use and promotion of pressurized irrigation system will help in improving the water use efficiency and water productivity.

4.6 Use of Drip and Sprinkler Irrigation Systems

Use of drip and sprinkler irrigation system in the command area is very less. Only about 11.8 percent farmers confirm using drip irrigation occasionally and 4.0 percent farmers using sprinkler irrigation. As surface water is most convenient way of irrigation, more numbers of farmers are also not interested in adopting these irrigation systems. Only 20.3 percent farmers expressed their interest with subsidy provision.

4.7 Environmental flow

Since the year 2001 the River Mundeswari has become completely dry, except in the rainy season, due to sand deposition at the mouth of the river and the remarkably low channel gradient. In the monsoon season, these factors reduce the flow velocity of water and create a flood situation. The monsoon flow of water also depends upon the discharge volume from the upstream barrage.

The bank full discharges of Damodar (Amta Channel) and Mundeswari are 1400 m3/s and 2600 m3/s respectively, i.e. the rivers spill practically every year during monsoon. Spilling in case of Amta Channel starts at a flood of return period of 1.3 years. The flood situation arises almost every year due to such spilling along the right bank. At this stage, the corresponding bank full discharge in Amta Channel is 1,455 m3/s downstream of the bifurcation at Beguahana. Similarly, in case of Mundeswari, bank overtopping commences at a discharge of about 2,675 m3/s, which may be ranked as 2.6 year return period of flood. Sharing of flood discharge at the Beguahana bifurcation point by the Mundeswari River is practically insignificant at the initial stage (only 14%). This sharply increases to 51% at 2 year return period of flood.

The project interventions focus on restoring the flow regime and environmental flows that will mitigate floods, support a healthy river ecosystem and provide for human use.

Flood Frequency	Flood Discharge (m3/s)	Current Sha	ring (%)
		Mundeswari	Amta Channel
1	503.03	14.0	86.0
1.3	2152.36	33.4	67.6
2	3590.14	49.0	51.0
2.6	4631.00	57.8	42.2
3	4789.29	59.0	41.0
4	5590.57	59.6	40.4
5	6210.18	59.4	40.6

Table 25: Flood Discharge and Sharing

Source: Feasibility Study Report

4.8 Land Use & Land Cover

Land use and land cover is given in below table which retails that predominant land use is agriculture followed by built-up areas, water bodies and sandy areas.

The land utilisation pattern of the project districts reflects that 61.59 percent of the total geographical area is the net sown area in Bankura whereas 74.29 percent of district geographical area is the net sown area in Bardhhaman (east), 43.83 percent in Bardhhaman (west) which is lowest among all the project districts, 64.17 percent in Howrah and 68.45 percent in Hooghly. Among all the project districts, highest cropping intensity observed in Hooghly (244 percent) followed by Bardhhaman (east) with 193 percent. Lowest cropping intensity is in Bardhhaman (west) among all the project districts with 119 percent.

As Land use refers to "man's activity and the various uses which are carried on land" and land cover refers to "natural vegetation, water bodies, rock/soil, artificial cover and others resulting due to land transformation". The study area (project sites and the influence zone) is having different types of land uses. The Land use/Land cover map of the study area is prepared based on the satellite imagery. Area under agriculture / crop / plantation is highest in all the project sites (including influence zone) followed by area under settlement. Sandy area is observed in Mundeswari river region. The satellite imagery map showing the present land use and land cover in the study area is presented in figure.

Table 26: Land Use (LU) and land Cover (LC) of Project Locations											
LU&LC Classification		Project Area (in Ha.)									
	Hurhura	Madaria Khal	Upper Rampur	Damodar	Mundeswari	41 Canals					
Agriculture/Crop/Plantation	7425.71	6580.97	11494.50	9758.21	13087.25	27544.09					
Built Up/Settlement	3147.13	2908.62	4171.88	3161.60	3029.70	11116.03					
Water Body	834.76	632.63	1338.63	666.63	793.74	2289.62					
Sandy Area	-	-	-	-	568.60	-					
Total	11407.60	10122.22	17005.01	13586.44	17479.29	40949.74					

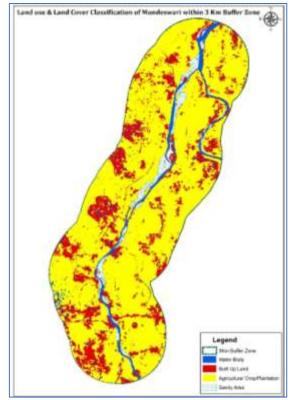


Figure 14: LU & LC of Mundeswari river near the planned working zone and 3 km. influence zone

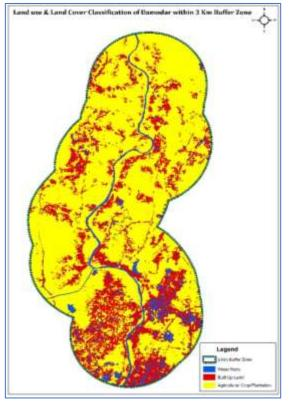
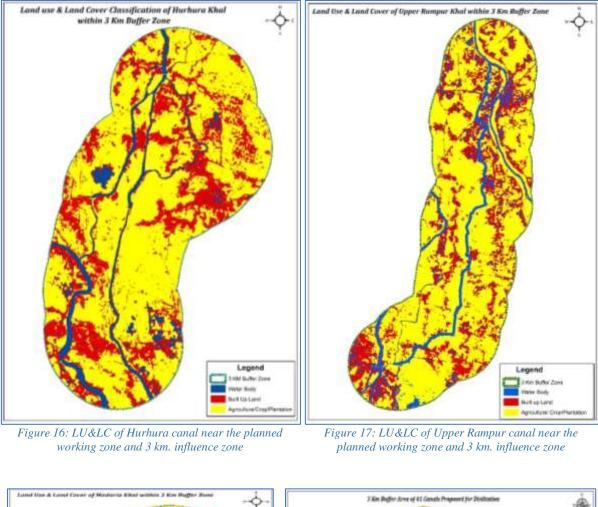


Figure 15: LU&LC of Damodar Left & Right Embankment near the planned working zone and 3 km. influence zone



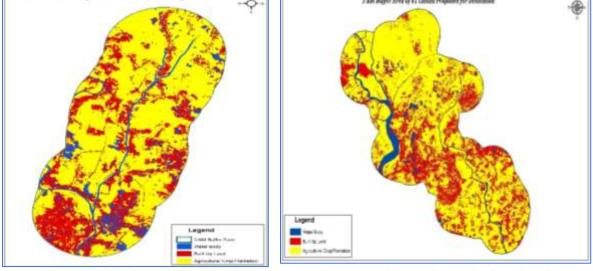


Figure 18: LU&LC of Madaria Khal near the planned working zone and 3 km. influence zone

Figure 19: LU&LC of 41 canals near the planned working zone and 3 km. influence zone

4.9 Soil Quality

Physiographically, the soil of the project area can be classified into several groups depending on their texture, structure, colour, porosity and nutrient content. Broadly, the soils of Rarh tract lying to the west of Bhagirathi-Hooghly are mostly lateritic or red soil. The soils along the eastern deltaic tract and along the western flood plain are younger alluvium. The water infiltrates quickly in this soil. Further south, soil is again classed as younger alluvium but grains are coarser than southern deltaic. The texture and structure of the soil are two important factors controlling runoff infiltration ratio. It has been observed that in lateritic area, the hard crust does not allow easy infiltration and generate more runoff. In the Rarh uplands, the presence of a rock layer in the subsurface does not allow the infiltration of water into the deeper aquifer.

Effective soil depth governs root development and is a source of moisture and nutrient supply to the plants. The extent of depth classes which affect crop growth presents that the project district Bankura is having two depth classes of soil, i.e., shallow depth (25-50 cm.) and moderately shallow soil depth (50-75 cm). Bardhhaman district is having moderately shallow soil (50-75 cm.) in some parts of the district.

Sl. No.	District	Major Soil Classes	•		District	Major Soil Classes	Area (Ha.)
1	Bankura	Inceptisol	104114	3	Bardhham	Sandy	3200
	Total	Alfisol	7750	750 an West		Sandy Loam	25724
		Entisol	22224			Red &Lateritic	7410
2	Bardhhaman	Sandy	21537	4	Howrah	Recent alluvial plain	12659
	East	Sandy Loam	147714			Coastal Plain	11392
		Clay, Clay loam	246286			Older alluvial plain	38387
		Red &Lateritic	14777	5	Hooghly	Recent Alluvial	77812
		Clay Loam	611			Older Alluvial	191210

Table 27: Project district wise major soil class and area coverage

Note: This table represents 51 project blocks (41- Irrigated and 10 – Flood affected) of these five districts

Bankura District: Major soil types found in Bankura are (1) Loamy (307.6 thousand Ha.; 44.7 percent of the total geographical area), (2) Gravelly Clay Loamy (46.7 thousand Ha., 6.8 percent of the total geographical area), (3) Loamy Sandy (27.3 thousand Ha.; 4.0 percent of the total geographical area) and (4) Clayey Loamy (7.8 thousand Ha.; 1.1 percent of the total geographical area). Soil taxonomy of Bankura district reveals major soil classes are Inceptisol, followed by Alfisol and Entisol.

Bardhhaman District: Major soil types found in Bardhhaman are (1) Loamy (357.6 thousand Ha.; 51.2 percent of the total geographical area), (2) Gravelly Loamy (42.3 thousand Ha., 6.1 percent of the total geographical area), (3) Clayey (37.6 thousand Ha.; 5.4 percent of the total geographical area), (4) Clayey Loamy (28.2 thousand Ha.; 4.0 percent of the total geographical area) and (5) Loamy Sandy (4.7 thousand Ha.; 0.7 percent of the total geographical area). Soil types by east and west Bardhhaman district is presented in the Table 27.

Howrah District: The district is having three major soil types, i.e., (1) Clayey (13.82 thousand Ha.; 16.0 percent of the total geographical area), (2) Clayey Loamy (42.35 thousand Ha.; 49.0 percent of the total geographical area) and (3) Loamy (30.25 thousand Ha.; 35.0 percent of the total geographical area).

Hooghly District: Three major soil types are found in the district, i.e., (1) Clayey (64.84 thousand Ha.; 29.0 percent of the total geographical area), (2) Clayey Loamy (80.50 thousand Ha.; 36.0 percent of the total geographical area) and (3) Loamy (76.26 thousand Ha.; 35.0 percent of the total geographical area).

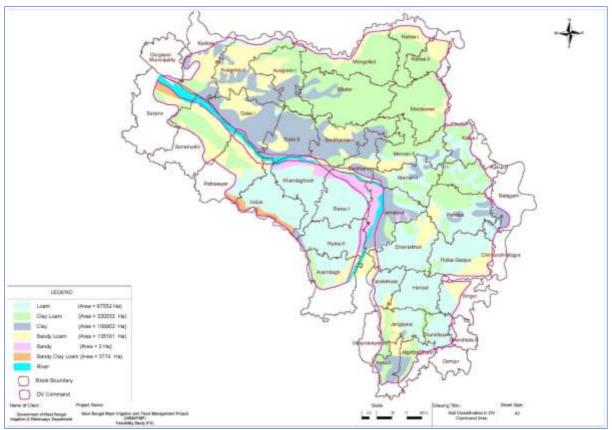


Figure 20: Soil classification map of DV Command area

The entisols is prevalent in the project area that sub-classified into younger alluvial, coastal alluvial and bhabar soils. The soils have been formed from the alluvium deposited by Ganga and its tributaries and sub tributaries – Damodar. These soils are greatly variable in their morphological, physical and chemical properties depending upon the geomorphic situations, moisture regime and degree of profile development. The soils are intensively cultivated for rice, wheat, potato and oilseed crops. Frequent inundation of low-lying areas results in stagnation of water for certain times of the year. Besides flood hazards also affect the normal dry land crop yields. The soils of this sub-region have high nutrient content and mineral resource with a high potential for a large variety of agricultural and horticultural crops.

4.10 Sediment Quality

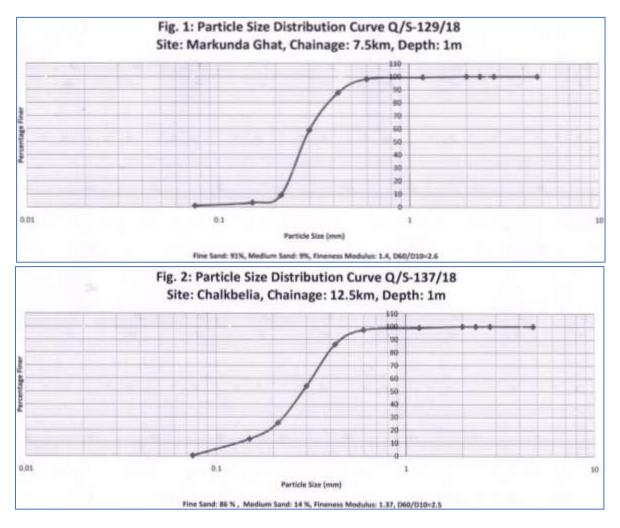
Two different sets of laboratory analysis of sediment quality of Mundeswari river was carried out to ascertain its physical and chemical constituents. One by engaging 1) River Research Institute (RRI), Mohanpur, West Bengal and another by 2) MoEF and WBPCB recognised Environmental Testing Laboratory.

4.10.1 Testing by RRI

QCL, RRI, Mohanpur, West Bengal has collected sediment sample from four (4) different locations of Mundeswari river bed. Samples were collected from different strata i.e. 1, 2, 3, 4 and 5 meter below natural ground level (NGL).

1. Markunda Ghat: The sample at 1m natural ground level (NGL) contains only little mica, however finesses modules (criterion for use as construction material) is below 2. The samples at 2, 3 and 4 meter are more or less same with very high liquid limit and plasticity index (LL-PL). The silty clays may be said heavy or fat clay. The clays are expected to show high shrink- swell behaviour, but at the same time are highly impervious.

- 2. All samples collected from different strata at Kelepara represents more or less same characteristics. The fineness modules i.e. gradation of all samples from this site is not good. However the mica content of these sands are low.
- 3. Fat clay observed in Markunda Ghat and Kelepara are expected to show high shrink- swell activity. However, these are highly impervious.



Samples at 1, 2 and 3 meter depth from Chalkbelia are fine to medium sand. The clays of Chalkbelia and Deehalpara are expected to show low to medium swelling potential.

Site	Chainmeter (in Km.)	Depth (in m.)	Description of Soil	Moisture Content		LL, PL	Swelling Index	Remarks (Soil Group)
Markunda	7.5 Km.	1	Yellowish Brown Fine		Done			SP
Ghat		2	Sand			110, 30		СН
		3						
		4						
Kelepara	10 Km.	1	Yellowish Grey Silty					
		2	Clay with Bluuish Tinge			75.5, 30.4		СН
		3						
		4		26.60%				
Chalkbelia	12.5 Km.	1	Yellowish Brown Fine		Done			SP
		2	to Medium Sand					

Site	Chainmeter (in Km.)	Depth (in m.)	Description of Soil	Moisture Content	Sieve Analysis	LL, PL	Swelling Index	Remarks (Soil Group)
		3	Brownish Dirty Fine to Medium Sand					
		4	Yellowish Brown Silty Clay with Kankars			58.8, 21.2	54%	CH (Medium Swelling)
		5	Yellowish Brown Silty Clay containing some sand and Kankars with Bluish Tinge					
Deehalpara	16 Km.	1	Yellowish Grey, Loamy Clay with Kankars					
		2	Brownish Grey, Loamy					
		3	Clay with Bluish Tinge			38.6, 17.2		CI
			Brownish Clayey Sand with Bluish Tinge	19.70%				
		5	Whitish Loamy sand with Reddish and Bluish Tinge					

Testing report by RRI also mention non-presence of any mine or city, from where chances of disposal or accumulation of toxic or heavy metals are more on vacant land, in nearby areas of Mundeswari river. Natural moisture contents of samples indicate medium to stiff consistency; which represent similar feature of older alluvium (distinctly different to the grey Gangetic alluvium) of the other Rath plain (parts of Birbhum, Bankura, Bardhhaman, Hooghly and West Medinipur) sites.

Finally, RRI has recommended to safely use these silted materials without any further processing for embankment or road construction.

4.10.2 Testing by MoEF & WBPCB recognised laboratory

Two sample were collected from river bed of Mundeswari river and another three from bed of drainage canal where desiltation is proposed. 1st sample was collected from bifurcation point of damodar river at Beguahana point and 2nd one almost 12 km. downstream point of Mundeswari river. Remaining three sediment samples were collected from confluence point of different drainage canal to represent sediment quality of many canals. Sampling points are presented in Table 28 and map showing sampling locations are given in Annexure- 17(b).

Location Description Sample collection description	No. of Sample
Bifurcation point of Mundeswari and Sample drawn from Mundeswari river bed	1
Damodar (Amta) Canal	
Connecting point of Mundeswari river and Sample drawn from Mundeswari river bed Harinkhola canal	1
Connecting point of Upper Rampur and Sample drawn from bed of canal at this point Harinkhola Khal	1
Connecting point of Kamaria, Raner and Sample drawn from bed of canal at this point Madaria khal	1
Connecting point of Maja Damodar and Sample drawn from bed of canal at this point Kashmoli khal	1
Total (5 Location)	5

Table 28: Sampling location of silted material

Physical and chemical characteristics of all collected samples were analysed and heavy mental parameters were compared against US EPA standard for sediment quality in absence of any related national standard in India. Heavy metal (Copper, Chromium, Zinc, Lead and Cadmium) concentration in sediment samples were found within Probable Effect Level (PEL). Copper and Cadmium

concentration in all sampling location is recorded above Threshold Effect Level (TEL) but within PEL. Cadmium concentration at SQ-4 (4.2 mg./ kg. dry) has just touched threshold PEL limit. Adverse biological effects would frequently occur only after crossing the PEL limit of 4.2 mg./ kg. for Cd. However, Zinc, Lead and Cadmium concentration, in river water sample collected from same location, was surprisingly below detectable limit (BDL) of <0.05, <0.05 and <0.01 mg/L respectively. The result of sediment quality test of different project sites is presented in Table 29.

Sl. No.	Parameter	SQ-1	SQ-2	SQ-3	SQ-4	SQ-5	US EPA Standard for Sediment				
								Quality (mg./ kg. dry)			
							TEL	PEL	Non P	Mod P	Hev P
Ι	Texture										
a)	Gravel	23	24	20	21	20					
b)	Sand	22	22	23	18	24					
c)	Silt	25	26	26	24	25					
d)	Clay	30	28	31	37	31					
2	Bulk Density (gm/cm3)	1.04	1.02	0.92	1.06	0.94					
3	Porosity (%)	39.7	39.9	36.3	39.8	37.1					
4	Water Holding Capacity (%)	43.2	42.2	44.7	42.4	45.9					
II	Chemical Characterestics										
1	pH (1:2)	6.8	6.7	6.9	6.6	6.4					
2	EC (µmhos/cm) (1:5)	592	657	598	607	585					
3	Calcium (%)	0.18	0.24	0.21	0.18	0.23					
4	Magnesium (%)	0.17	0.18	0.16	0.17	0.14					
5	Fluoride (mg/kg)	37.9	39.9	36.8	39	40.6					
6	Potassium (mg/kg)	233	321	332	265	238					
7	Sulphur (mg/kg)	30	19	24	20	31					
8	Phosphorus (mg/kg)	37.6	41.6	42.5	34.6	42.2					
9	Organic Carbon (%)	1.7	2.1	2.2	1.7	1.9					
10	Copper (mg/Kg)	28.5	26.1	30.3	30.4	24.5	18.7	108.2	<25	> 50	> 50
11	Chromium (mg/Kg)	15.6	16.1	15.9	14.1	14.4	52.3	160.4	<25	> 75	> 75
12	Zinc (mg/Kg)	34.5	32.1	36.3	36.4	30.5	124	271	< 90	> 200	> 200
13	Lead (mg/Kg)	5.4	6.2	4.7	5.1	4.4	30.2	112.2	< 40	> 60	> 60
14	Cadmium (mg/Kg)	3.2	2.5	3.4	4.2	3.2	0.68	4.2		> 6	> 6
15	Arsenic (mg/Kg)	<1	<1	<1	<1	<1					
16	Nickel (mg/Kg)	4.5	5.6	4.2	5.8	4.6					
17	Mercury (mg/Kg)	<1	<1	<1	<1	<1					
18	Boron (mg/Kg)	<1	<1	<1	<1	<1					
19	Iron (mg/Kg)	31.7	33.9	34.5	24.6	27.8					
20	Manganeese (mg/Kg)	5.5	5.6	5.9	5	5.7					
21	Molybednum (mg/Kg)	3.4	2.2	3.1	2.7	2.4					
22	DDT (mg/kg)	1.6	1.8	2.4	1.3	1.1					

Table 29: Quality of silted material of Mundeswari and other drainage canal considered for desiltation

Source: Monitoring carried out in the month of August – 2018 through MoEF&CC accredited environmental laboratory **Probable Effect Level (PTL)** i.e. the values above which adverse biological effects would frequency occur **Threshold Effect Level (TEL)** is the value below which adverse biological effects would be infrequently expect Non P: Non-Polluted; Mod P: Moderate Polluted; Hev P: Heavily Polluted

Note: The five heavy metal parameters as proposed in ESMF is presented in the table.

Sampling Location

- SQ-1 Bifurcation point of Mundeswari and Damodar Canal
- SQ-2 Connecting point of Mundeswari river and Harinkhola canal
- SQ-3 Connecting point of Upper Rampur and Harinkhola Khal
- SQ-4 Connecting point of Kamaria, Raner and Madaria khal
- SQ-5 Connecting point of Maja Damodar and Kashmoli khal

4.10.3 Present use of Silted Material

There are almost 8 nos. legal sand miners regularly excavating sand materials from Mundeswari river bed where desiltation is proposed under WBMIFPM project. All these sand miners have already obtained Environmental Clearance (EC) under EIA notification 2007 and subsequent amendment. Sand miners excavate sand material from river bed, store it on nearby vacant land for temporary purpose and sell it directly from there or transfer it to other designated point for selling purpose. Many such sand heaps were observed near around Mundeswari river. These sand materials are suitably used as road filling, filling of building basement, raising of low land area and construction purpose.



Figure 21: Sand heap on agricultural land at Markunda village of Howrah (Mundeswari river)

Figure 22: Sand heap by sand miners

Eventually local traders, people, contractor also practice temporary storing of sand (desilted) material on agricultural field. Sand materials are sold to consumers thereafter. These materials are stored on agricultural field without providing any kind of underneath mitigative layer. As per their statement, after removal of entire sand material agricultural lands are being cultivated to its previous fertility potential. Any kind of decrease in fertility has not been observed in these field where sand material was stored earlier. Eventually, nearby agricultural field of embankment breach point got covered with thick layer of sand material. One such incidence occurred in the year of 2017 at opposite side of River Lift pump house at Dihivut. Almost 33 acres of agricultural land was covered with 5 feet height sand layer due to breaching of Damodar Right embankment in the year of 2017. Later on, all sand materials were removed with joint initiation by local traders and Govt. department. It was informed by local people and observed during field visit that entire agricultural field is being cultivated in very next year (Monsoon, 2018) with improved fertility.



Figure 23: Monsoon cultivation of paddy on breach affected -2017 (5 feet sand deposited on almost 33 Acre agli land)country side, located opposite side of River Lift pump house at Dihivut

4.11 Ambient Air Quality

At present the sources of air pollution are the vehicles plying on the existing roads, small scale industries and domestic fuel burning. In some places small factory and brick kilns are also the sources of air pollution. In general, project area ambient air quality is good and within maximum permissible limit for NOx, SOx and SPM. It is expected that, during construction of the embankment and desiltation work, the air quality may be deteriorated temporarily due to increase in pollutant in the ambient air, but very limited within the local areas. Monitoring of air quality during construction period will be carried out against the ambient air quality standards set by CPCB.

Ambient air quality of different project sites is measured in the ESIA process and finding details are presented in the below table.

Parameters	Unit	Location 1	Location 2	Location 3	Location 4	Location 5	NAAQ Standard
PM ₁₀	$\mu g/m^3$	46	37	41	34	38	100
PM _{2.5}	$\mu g/m^3$	20	15	17	13	16	60
SO_2	$\mu g/m^3$	< 4	< 4	< 4	< 4	< 4	80
NO ₂	$\mu g/m^3$	19	17	21	15	17	80
Ozone (O ₃)	µg/m ³	11	9	8	7	8	100
Lead (Pb)	$\mu g/m^3$	< 0.01	< 0.01	< 0.01	< 0.01	< 0.01	1.0
CO	mg/m ³	0.4	0.3	0.5	0.4	0.3	02
Ammonia (NH ₃)	$\mu g/m^3$	< 2	< 2	< 2	< 2	< 2	400
Benzene (C ₆ H ₆)	$\mu g/m^3$	< 0.08	< 0.08	< 0.08	< 0.08	< 0.08	05*
Benzo (a) Pyrene (BaP)	ng/m ³	< 0.1	< 0.1	< 0.1	< 0.1	< 0.1	01*
Arsenic (As)	ng/m ³	< 0.5	< 0.5	< 0.5	< 0.5	< 0.5	06*
Nickel (Ni)	ng/m ³	< 2	< 2	< 2	< 2	< 2	20*

 Table 30: Ambient air quality of project sites

Source: Monitoring carried out in the month of August – 2018 through MoEF&CC & WBPCB recognised environmental laboratory;

Note: * indicates annual value,

Location 1:	Bifurcation point of Mundeswari and Damodar River
Location 2:	Connecting point of Mundeswari river and Harinkhola canal
Location 3:	Connecting point of Upper Rampur and Harinkhola Khal

Location 4: Connecting point of Kamaria, Raner and Madaria khal

Location 5: Connecting point of Maja Damodar and Kashmoli khal

4.12 Ambient Noise Quality

The existing noise sources are mainly from crowds, machineries used in agricultural field, pumps, twowheeler, three-wheeler, motor vehicles plying on the roads. Ambient noise level at different project location site is found in the range of 47-55 dB(A) in day time - within the Maximum Permissible Limit (MPL) at residential area. Moreover, the noise level during construction period may be increased and to be monitored near sensitive receptors against the Ambient Noise Quality Standards set by CPCB. Ambient noise quality was tested during ESIA and noise quality of the project locations is presented in the table below.

Code	Sampling Location	Day Time (Avg.) Leq in dB(A)	Permissible Limit in Residential Area
N- 1	Bifurcation point of Mundeswari and Damodar River	47	
N- 2	Connecting point of Mundeswari river and Harinkhola canal	54	
N- 3	Connecting point of Upper Rampur and Harinkhola Khal	51	55
N- 4	Connecting point of Kamaria, Raner and Madaria khal	49	
N- 5	Connecting point of Maja Damodar and Kashmoli khal	55	

Source: Monitoring carried out in the month of August – 2018 through MoEF&CC & WBPCB recognised environmental laboratory

4.13 Surface Water Quality

The use-based water quality of Damodar falls to category A and C (location specific) as per water classification, i.e., Drinking water source without conventional treatment but after disinfection (Class A) and Drinking water source with conventional treatment followed by disinfection (Class C). The water quality is better than the prescribed standards for Class E (Irrigation, industrial cooling or controlled waste disposal).

District:	Bardhhaman	Bardhhaman	Hooghly	Hooghly	Hooghly	Hooghly	Hooghly	Hooghly	Tolerance
Block	Katwa- I	Bardhhaman-I	Pursurah	Pursurah	Pursurah	Khanakul- II	Singur	Dhaniyakhali	Limits
Village	Narainpur	Majhermana	Sahapur	Katalpara	Soaluk	Markhana	Dhopaghata	Harirampur	for
Site	Site 1	Site 2	Site 3	Site 4	Site 5	Site 6	Site 7	Site 4	Inland
Sample Month	May	April	April	April	April	April	April	April	Surface
River	Damodar	Damodar	Damodar	Damodar	Mundeswari	Mundeswari	Kana River	Kana River	Waters, Class C
Chloride (mg/l)	28.07	29.64	24	21	23	21	23	21	600
Conductivity (µs/cm)	410.6	335.7	340	340	372	342	384	372	
Fluoride (mg/l)	0.298	0.247	0.39	0.49	0.3	0.12	0.14	0.68	1.5
pH	8.21	7.41	7.7	7.65	7.44	7.84	7.17	7.2	6-8.5
Sodium (mg/l)	37	26	21.7	21.1	23.7	24.4	31.4	25.6	
Total Dissolved Solids (TDS) (mg/l)	244	164	218	218	238	220	246	238	1500
Total Hardness (as CaCo3) (mg/l)	152	140	150	140	170	160	180	190	
Total Iron (as Fe) (mg/l)	NT	NT	0.28	0.15	0.49	0.33	0.39	1.24	0.5
Arsenic (as As.) (mg/l)	NT	NT	BDL	BDL	BDL	BDL	BDL	BDL	0.2

Table 32: Water Quality of Damodar River

Source: West Bengal State Pollution Control Board (Year 2018) and State Water Investigate Directorate (2018) NT – Not Tested, BDL – Below Detectable Limit

Class – E: Irrigation, Industrial Cooling, Controlled Waste disposal

Surface water quality of the lower Damodar canal and d/s of Mundeswari bifurcation is given in below table as per the test conducted under ESIA. Water quality analysis of Lower Damodar indicates that water quality meets the acceptable and permissible limit for all the parameters for the drinking purposes except for lead and ferrous metal content, found for post monsoon water samples. The contamination of the lead and ferrous may be from upper reaches mines and industry.

Table 33: Physio-Chemical Characteristics of Channel Water

Sl. No.	Parameter	Unit	Samp	ling Loc	cation	Tolerance Limits for
			SW 1	SW 2	SW 3	Inland Surface Waters, Class C
1	pH		6.7	6.6	6.9	5.5 - 9
2	Conductivity	µmhos/cm	423	502	408	
3	Dissolved Oxygen	mg/L	6.4	6.2	6.5	
4	Biochemical Oxygen Demand (3 days at 27 ⁰ C)	mg/L	3	5	3	30 *
5	Total Coliforms	MPN/100 ml	2442	3214	2229	
6	Total Dissolved Solids	mg/L	248	287	234	
7	Chloride (as Cl)	mg/L	74	102	85	
8	Sulphate (as SO_{4})	mg/L	17	22	13	
9	Nitrate (as NO ₃₎	mg/L	1.9	2.6	1.4	
10	Fluoride (as F)	mg/L	0.32	0.25	0.21	2
11	Calcium (as Ca)	mg/L	29	35	25	
12	Magnesium (as Mg)	mg/L	10	13	15	
13	Sodium (as Na)	mg/L	45	50	35	
14	Iron (as Fe)	mg/L	0.11	0.08	0.07	3
15	Zinc (as Zn)	mg/L	< 0.05	< 0.05	< 0.05	5
16	Arsenic (as As.)	mg/L	< 0.002	< 0.002	< 0.002	0.2
17	Lead (as Pb)	mg/L	< 0.05	< 0.05	< 0.05	0.1
18	Cadmium (as Cd)	mg/L	< 0.01	< 0.01	< 0.01	

Source: Monitoring carried out in the month of August – 2018 through MoEF&CC & WBPCB recognised environmental laboratory

* Maximum Biochemical oxygen demand (5 days at 20oC) Sampling Location

- SW 1 Connecting point of Upper Rampur and Harinkhola Khal
- SW 2 Connecting point of Kamaria, Raner and Madaria Khal
- SW 3 connecting point of Maja Damodar and Khorigeria Khal

4.14 Ground Water Availability

There are 19 semi-critical blocks located within DV command area. Among the project districts, annual ground water recharge and ground water availability is highest in Bardhhaman and lowest in Howrah district. The ground water development status in project districts ranges between 24.7 percent to 46.17 percent. Ground water status of project districts and project blocks are presented in the table below.

Table 34: Ground Water Status in Project Districts (As on 31st March 2013)								
Desc	ription/ Pa	articular		District (wate	r in ham)		Total	Total
			Bankura	Bardhhaman	Howrah	Hooghly	(ham)	(bcm)
Annual Replenishable	Monsoon Season	Recharge from rainfall	98905.53	170643.19	18922.39	87499.21	375970.32	3.76
Ground Water		Recharge from other sources	24886.50	42504.98	5987.95	24032.23	97411.66	0.97
Resource	Non- Monsoon	Recharge from rainfall	21562.59	13283.39	1114.80	6344.07	42304.85	0.42
	Season	Recharge from other sources	32647.44	35214.86	6932.33	21148.49	95943.12	0.96
	Total Annual Ground Water Recharge		178002.06	261646.42	32957.47	139024.00	611629.95	6.12
Natural Discha season	arge during	g non-monsoon	16232.96	24768.66	3295.74	13902.41	58199.77	0.58
Net Annual Gr	ound Wate	er Availability	161769.10	236877.76	29661.73	125121.59	553430.18	5.53
Annual Groun	d Irrigatio	on	69980.27	94059.60	4970.00	54601.80	223611.67	2.24
Water Draft	Domest uses	ic and Industrial	4702.22	9608.01	2356.32	7171.42	23837.97	0.24
	Total		74682.48	103667.61	7326.32	61773.22	247449.63	2.47
Projected Demand for Domestic and Industrial uses up to 2025		7362.46	15762.29	6038.57	10669.27	39832.59	0.40	
Ground Water irrigation	Availabili	ty for future	84426.38	127055.87	18653.16	59850.52	289985.93	2.90
Stage of Groun	nd Water E	Development (%)	46.17	43.76	24.70	49.37	44.71	44.71

Table 34: Ground Water Status in Project Districts (As on 31st March 2013)

Source: Dynamic Ground Water Resources of India (June 2017)

4.15 Ground Water Quality

Ground water data was collected from 101 locations of Bankura, 69 locations of Bardhhaman, 18 locations from both Howrah and Hooghly district. EC ranges between 64 to 4540 μ S/cm, whereas average is 1061 μ S/cm. Maximum EC found in all project districts is above 4200 except in Hooghly block (1300).

Parameter s		Bank	ura	B	ardhh	aman	**	Howra	h		Hoog	hly	Enti	re Proje	ct District	Acceptabl e Limit	Permissibl e Limit
	Min	Max	Averag e	Min	Max	Averag e	Min	Max	Averag e	Min	Max	Averag e	Min	Max	Average		
EC	64	4240	970.2	115	4540	1018.8	554	4450	1631.4	285	1300	623.8	64.0	4540	1061.1		
PH	7.4	8.2	7.8	7.1	8.2	7.8	6.88	7.62	7.3				6.9	8.2	7.6	6.5 - 8.5	6.5 - 8.5
HCO3	12	976	213.0	37	1720	298.7	250	457	324.4	152	372	217.8	12.0	1720	263.5	200	600
Cl	18	1013	158.9	14	1013	145.5	32	1195	250.2	21	237	88.1	14.0	1195	160.7	250.0	1000
ТН	10	1300	243.1	40	600	252.6	100	600	270.8	105	400	234.7	10.0	1300	250.3	250 (max)	1000 (max)
Ca	4	445	80.2	8	140	64.2	8	104	27.7	24	80	39.4	4.0	445	52.9	75.0	200
Mg	1.2	108	28.0	2.4	80	23.4	14.59	93.63	49.0	6	74	32.8	1.2	108	33.3	30.0	100
Na	4	550	86.9	4.6	759	115.6	30	400	129.6	12	50	32.1	4.0	759	91.0	200	No limit
K	bdl	253	14.71	bdl	34	5.070	2	51	13	0.2	19.8	5.2	bdl	253	9.5	No limit	No limit
F	bdl	2.4	0.47	bdl	1.6	0.481	ND	0.74	0.280	ND	0.12	0.087	bdl	2.4	0.3	1.0 (max)	1.5 (max)
SO4	bdl	502	88.96	bdl	528	141.443	1	83	43.667	ND	69	22.477	bdl	528	74.1	200 (max)	400 (max)
PO4	bdl	3.2	0.87				0.069	3.079	0.293	0.1	2	0.272	bdl	3.2	0.5	No limit (BIS, WHO)	No limit (BIS, WHO)
SiO2	bdl	25	8.53				11.41 8	37.66 8	24.526	9	47	27.833	bdl	47	20.3		
Fe		1 117	. 17	bdl		1.213	ND	2.51	1.156	0	7.33	1.111	bdl	10	1.2	0.3	No Relaxation

Table 35: Ground Water Quality Data of Project District

Iron (Fe) and SiO2 was found in very low concentration in all project district. Fluoride concentration of 1.60 mg/lt. has been found at Rampurdanga village of Barjora block of Bankura district. Three blocks of Bardhhaman, 1 block from both Howrah and Hooghly is affected by Arsenic. Almost all project blocks are Iron affected.

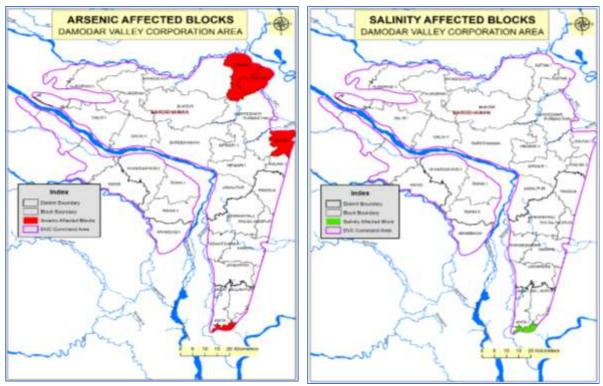


Figure 24: Arsenic Affected Blocks in DV Command

Figure 25: Salinity Affected Blocks in DV Command

Source: Ground Water Year Book of West Bengal & Andaman & Nicobar Islands (2014-15) Note: ND: Not Detectable; BDL: Below Detectable Limit

4.16 Sensitive Receptors in Project Area

Temple, Bedi, Masque, Burning ghat, School, Hospital, Railway station, Market place, Town, Govt. offices, Playground, Park and etc. are located within corridor of impact and and zone of influence. Many of these features like market place, town, hospital, temple, burning ghat and etc. which are located immediate vicinity of river/ canal causes river pollution. There are river/ canal stretches where set back zone varies between 100- 300 meter (width). Agriculture is very common practice in setback zone located on embankment of Damodar, Hurhura and Upper Rampur. Any water scheme is not withdrawing water from this stretch. Presence of any manufacturing industry is void because of dryness of river throughout the year except rainy season. There exist no manufacturing or polluting industry within 3 km influence zone. One sacred grove (300 years old Banyan Tree) on Upper Rampur left Embankment at Bhut Bhanga More is present where any kind of intervention is not proposed. Intervention activity wise details list of environmental and social features located within delineated zones are presented in Annexure-9 & 10 and described in Table 13.

Sensitive receptors like school, hospital, Anganwadi centre, park area located within 100 m radius of active work site have increased sensitivity to the impacts of the project activities by virtue of their nature and location. Project intervention wise list of sensitive receptors located within 100 m zone of influence is listed below.

Embankment	Sensitive Receptor	Availability within 100 m radius from river/ Canal embankment					
					*		
		Left / Right		Lat	Long		
			(in Meter)				
Mundeswari River	Nil						
Hurhura Left	Mostafapur Gandhi high School	Right	103.36 m	22.658481	87.90203		
Damodar Left &	High School	Left	32.65 m	22.665562	87.996938		
Right	Damodar Public Park	Left	54.03 m	22.723106	87.988942		
	Kansona park	Right	53.06 m	22.643879	87.984285		
	Bokpota Eco park	Right	5.0 m	22.723472	87.989380		
Upper Rampur	Pursuraha PHC	Right	10.28 m	22.825256	87.954478		
Madaria Khal	Purash high School	Right	81.92	22.681215	88.034816		
41 Drainage Canal	Nil						

Table 36: Avalability of School, Hospital, Park within 100 meter periphery of Embankment

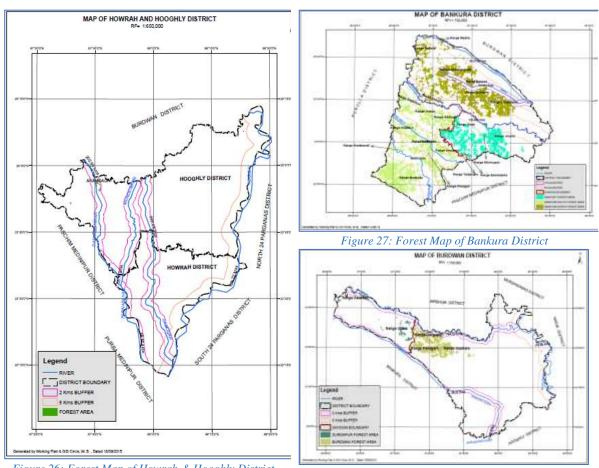
4.17 Biological Environment

4.17.1 Forest Profile

Some part of DVC command area in Bankura and Bardhhaman district intersect small patches of forest land. As it is evident from the land use and land cover map, there is no forest area in the identified working zone of the project in different sites. Further, none of the project activities under WBMIFMP is proposed in forest area or any part of forest is located adjacent to proposed work zone. Bankura district has maximum forest cover followed by Bardhhaman among all 5 project districts. Project district wise forest cover is tabulated below and shown in following figures:

	Area Under Forest (in Sq. Km.)						
District	Reserved Forests	Protected Forests	Unclassed State Forests	Total Area			
Bankura	80	1311	91	1482			
Bardhhaman	3	192	82	277			
Howrah	-	-	-	-			
Hooghly	3	-	-	3			

 Table 37: Area under Forest in project district



Source: Annual Report 2014-15 of the Directorate of Forests, Government of West Bengal

Figure 26: Forest Map of Howrah & Hooghly District

Figure 28: Forest Map of Bardhhaman District

4.17.2 Flora in Project Area

Enumeration of the plant wealth was done by surveying the area by walking along the embankment and it's both the sides (country side and river side). The enumeration has covered all trees having GBH (girth at breast height) greater than 50 cm. The height and conditions (i.e. Normal or Defective) of the trees were estimated by visual impression during the survey periods. It is observed during the transect walk that there is no forest area in the identified project work zones. However, trees of different size and GBH are found in either slope of embankment, set-back zone and land areas located in an around the embankment. During the field investigations, the most dominant terrestrial flora within the project area were recorded. The common trees observed in the work as well as influence zone are presented in below Table.

SN	Botanical Name	Use/ yield	SN	Botanical Name	Use/yield
1	Acacia catechu	Timber & Tannin	30	Ghricidia sepium	Ornamental
2	Acacia nilotica	Medicine	31	Gmelina arborea	Timber
3	Acacia auriculiformis	Timber & Saponin	32	Guazoma tomentosa	Fruit
4	Adina cardifolia	Timber	33	Lagerstroemia speciosa	Ornamental
5	Aeci mermelos	Fruit & Medicine	34	Leucaena leucocephala	Fodder
6	Alangium salvifolium	-	35	Mangifera indica	Fruit & Timber
7	Albizzialebbek	Timber	36	Melia azaderach	Timber
8	Alsrtonia scholans	Medicine	37	Mumusops chengi	-
9	Anthocepalus chinensi	Ornamental & Timber	38	Mytragyna perviflora	Timber
10	Azadirachta indica	Timber & Medicine	39	Odina wodier	Saponin

Table 38: List of common trees found in project area

SN	Botanical Name	Use/ yield	SN	Botanical Name	Use/yield
11	Artocarpus	Fruit & Timber	40	Oroxvlum indicum	Medicine
	integrifolia				
12	Bauhinia variegate	Ornamental	41	Peltphorum pterocarpu	Ornamental
13	Bombax cieba	Ornamental & Fibre	42	Pithecolobium dulee	Timber & Fruit
14	Boswellia serratta	Timber	43	Phoenixsylyestris	Fruit
15	Cassia fistula	Medicine	44	Pongamia pinnata	Timber & Medicine
16	Cassia seamea	Ornamental	45	Polvalthia longifolia	Timber
17	Casuarina	Ornamental	46	Samanea saman	Timber & Ornamental
	equisetifolia				
18	Ceiba pentandra	Ornamental	47	Stereulia foetida	Fruit & Timber
19	Cordia mvxa	-	48	Sweitenia mahagoni	Timber
20	Dalbergia sissoo	Timber & Medicine	49	Sweitenia macrophyi1a	Timber & Medicine
21	Delonix regia	Ornamental	50	Syzygium cumini	Fruit & Timber
22	Dipterocarpus	Medicine & Timber	51	Tectona grandis	Timber
	<i>tarbinat</i>	D	50	<i>T</i> 11 1	
23	Dyospyros malaberica	Fruit	52	Terminalia ariuna	Timber & Medicine
24	Erythrina strieta	Ornamental	53	Terminalia catappa	Fruit
25	Eucalvptus globossus	Timber &	54	Tamarindus indica	Fruit
		Medicine			
26	Ficus benghalensis	-	55	Thespesia populnea	Timber & Ornamental
27	Ficus glomerata	-	56	Toona ciliata	Timber
28	Ficus infectoria	-	57	Trema Orientalis	-
29	Ficus religiosa	-	58	Trewia nudiflora	Timber

There is no threatened species of tree found in the project area. However, *Ficus religiosa* (*Peepal*) is not evaluated by IUCN but is holy tree in India. *Ficus religiosa* is found in the project area and its cutting should be avoided to the possible extent due to project activities.

As per the enumeration (physical counting), about 788 trees with more than 50 cm. GBH are existing in the identified working zones. The baseline study indicates that there is no threatened species of tree found in the project area. However, *Ficus religiosa (Peepal)* is found in the project area. Different tree species observed during enumeration are presented in the table below.

Embankment	Cou	Country Side			River Side		
	$GBH \ge 50 \le$	GBH > 80	Total	GBH <u>≥ </u> 50 <u><</u>	GBH > 80	Total	Total
	80 cm	cm		80 cm	cm		
Damodar Left Embankment	76	51	127	92	47	139	266
Damodar Right Embankment	19	3	22	21	7	28	50
Hurhura Left Embankment	71	33	104	56	27	83	187
Upper Rampur Left	117	51	168	74	43	117	285
Embankment							
Total	283	138	421	243	124	367	788

 Table 39: Embankment wise tree required to be removed

4.17.3 Fauna in Project Area

The components covered under the baseline data on faunal diversity are:

- a) Local wildlife
- b) Migratory species and migration paths
- c) Avifauna
- d) Fish diversity
- e) Rare and endangered species

Both direct and indirect observation methods were used to survey the fauna in the study area. Visual encounter along with indirect evidence method were employed to record different species, to prepare

the checklist of avifauna the visual encounter method was employed. In addition, the following methods were adopted to monitor the faunal diversity of the proposed project area.

- 1. Point Survey Method: While walking on the transect observations were made in selected sites;
- 2. Transect Method: In the study area several transect were laid down and each transect was visited by walking on foot for detection of species;
- 3. Consultation: Consultation with people / villagers living near to the embankment / project locations

The baseline data on faunal diversity was obtained by the following methods:

Review of literature: Secondary published literature was evaluated by respective subject matter expert to preliminary identify presence of different fauna and their habitat. Presence of natural fish breeding point, Fishing Cat, Gangetic Dolphin, Gharial, Rare and endangered fish species, etc. were thoroughly evaluated by means of secondary literature review. Published literature were collected from different open websites like <u>www.wwfindia.org</u>, <u>www.kolkatabirds.org</u>, and govt. dept. like Biodiversity, fishery and etc. Annual report published by Central Inland Fisheries Research Institute (CIFRI) on fishery was thoroughly reviewed to get idea on fishing activity in project area.

Consultation with experts: Consultation as well as Key Informants Interview were held with departmental staff of Bio-diversity, fishery to identify presence of different fauna species. Consultation were held at district as well as state level office of respective department. Local office of WWF also was consulted to frame mitigation measures for identified endangered or threatened species.

Rapid field survey: A checklist of species was developed based on secondary literature review. Presence and their habitation were crossed checked by means of field visit. Local people were asked regarding fauna species listed in checklist. Presence, habitation, possible impact on each type of fauna species as well as mitigation measures were discussed with local people. Availability of any other fauna species not-listed in checklist also recorded based on information provided by local people.

Consultation with local community: Community consultation as part of Focus Group Discussion (FGD) also was performed to get idem about presence of fauna species, their habitat, possible impact and suitable mitigation measures. Fisher community were consulted on fish diversity, catch and presence of natural breeding point. Availability of different local as well as exotic species also was discussed during consultation.

Wide varieties of fauna species are found in entire project area. However, faunal diversity in this region is decreasing in last few decades. West Bengal Bio-diversity board has reported presence of two Vulnerable mammal (Fishing Cat, Asian Small-clawed Otter), one Vulnerable Snake (King Cobra) and one Critically Endangered bird species (Indian Vulture) mainly in Mundeswari river region in Hooghly district. Table 40 below lists the different species of fauna present in the region. All of these are widely distributed and common for rural areas within project blocks.

Type of Fauna	Name	Scientific Name	IUCN	Population
	Pig	Sus cristatus	NE	UN
	Dog	Canis familiaris	NE	UN
	Cow	Bos indicus	NE	UN
	Buffalo	Bubalus indicus	NE	UN
Mammals	Cat	Felis domesticus	NE	UN
wammais	Goat	Capra hircus	NE	UN
	Bengal Fox	Vulpes bengalensis	LC	DE
	Fishing Cat	Prionailurus viverrinus	VU	DE
	Small Indian Mongoose	Herpestes auropunctatus	LC	UN
	Indian Grey Mongoose	Herpestes edwardsii	LC	ST

Table 40: fauna species present in project area

Type of Fauna	Name	Scientific Name	IUCN	Population
	Asian Small-clawed Otter	Aonyx cinereus	VU	DE
	Jungle Cat	Felis chaus	LC	DE
	Golden Jackal	Canis aureus	LC	IN
	Common house rat	Rattus rattus	LC	ST
Rodents	Indian field mouse	Mus booduga	LC	ST
Mammals)	Indian bush rat	Golunda ellioti	LC	ST
	House mouse	Mus museulus	LC	ST
	Indian Rat Snake	Ptyas mucasus	NE	UN
	Indian spectacled Cobra	Naja naja	NE	UN
	Indian moncocled Cobra	Naja kouthia	LC	DE
Reptiles (Snake)	Common sand boa	Eryx johnii	NE	UN
	Common Krait	Bungarus caerulenas	NE	UN
	Banded Krait	Bungarus fasciatus	LC	ST
	King Cobra	Ophiophagus Hannah	VU	DE
	Common monitor lizard	Calotes versiculor	NE	UN
	Common house geeko	Hemidactylus gleadovii	LC	UN
	Barred monitor	maculates Varanus flavescens	LC	US
Reptiles	Snake lizard	Acanthodactylus cantoris	LC	ST
	Indian Flapshell Turtle	Lissemys punctata	LC	US
	Bengal monitor	Varanus bengalensis	LC	DE
	Common Water Monitor	Varanus salvator	LC	UN
	Frog	Bufo melanostictus	LC	IN
	Frog	Rana taipehensis	NE	UN
	Indian Bullfrog	Hoplobatrachus tigerinus	LC	ST
	Skipper Frog	Rana cynophylctis	NE	UN
Amphibia	Frog	Euphlictys cyanophictys	LC	ST
	Frog	Chirixalus vittatus	NE	UN
	Toad	Bufo stomaticus	NE	UN
	Frog	Hoplobatrachus crassus	LC	DE
		D I I 'I'	10	X
	Catle Egret	Bubulcus ibis	LC	IN
	Great White Egret	Ardea alba	LC	UN
	Little Egret	Egretta garzetta	LC	IN
	Little Bittern	Ixobrychus minutus	LC	DE
	Chesnut Bittern	Ixobrychus cinamomeus	LC	ST
	Little Cormorant	Microcarbo niger	LC	UN
	Indian Vulture	<i>Gyps indicus</i>	CE	DE
	Common Sandpiper	Actitis hypoleucos	LC	DE
	Spotted Dove	Spilopelia chinensis	LC	IN
	Rose ringed Parakeet	Psittacula krameri	LC	IN
Birds	Grey-bellied Cuckoo	Cacomantis passerinus	LC	ST
	Spotted Owlet	Athena brama	LC	ST
	Common Kingfisher	Alcedo atthis	LC	UN
	Asian Green Bee-eater Lesser Golden Backed Wood-Pecker	Merops orientalis Dinopium benghalense	LC LC	IN ST
	Stripe breasted Wood- Pecker	Dendrocopos atratus	LC	ST
	Black headed Oriole	Oriolus xanthornus	LC	UN
	Black Drongo	Dicrurus macrocercus	LC	UN
	Common Myna	Acridotheres tristis	LC	IN
	House Crow	Corvus splendens	LC	ST

Type of Fauna	Name	Scientific Name	IUCN	Population
	Red vented Bulbul	Pycnonotus cafer	LC	IN
	Grey Tit	Melaniparus afer	LC	ST
	House Sparrow	Passer domesticus	LC	DE
	Tree Sparrow	Passer montanus	LC	DE
	Black Kite	Milvus migrans	LC	UN

Note: Discussion with Biodiversity Board reveals that presence of Dolphin and Gharial is limited to Confluence point of Mundeswari and Rupnarayan river which is located at an arial distance of 36 km downstream from Arunabera up to which desiltation of Mundeswari river is proposed.

LC= Least Concern, VU= Vulnerable, CE= Critically Endangered, ST: Stable, UN: Unknown, US= Unspecified, IN= Increasing,

4.17.4 Aquatic Flora and Fauna

The region has numerous low-lying areas, which gets flooded during / after the monsoon and remain water logged due to the natural inherent inadequate drainage outlets for the receding floodwaters. The high ground water table further contributes to water logging and therefore these low-lying areas have developed into marshy lands/ patches⁴ over the years. Such perennially water-logged lands with marshy conditions can be seen at several parts of the state and many of them are infested with the water hyacinths due to discharge of nitrogenous wastes from nearby human settlements and agricultural wastes. The surrounding high lands (either natural or artificially created) in and around these low-lying areas are extensively used for agriculture. The stagnated waters in the low-lying areas are used for irrigating the highlands through mechanical water lifting devices. The marshy lands so formed in the topographically low lands are termed as 'beels', many of which have transformed into seasonal wetlands over the years.

To prepare the check list of aquatic flora (Macrophytes) and fauna, study was carried out in and around area of the rivers and canal system. Macrophytes were identified with the help of local people and matching the sample with the available literature based on its characteristics. The most dominant flora and avian fauna of the project sites are presented in below Table.

]	Flora	Fauna
(A) Free Floating	(D) Rooted Floating	(A) Avian Fauna
Eichhornia crassipes	Hygroryza aristata	Common Sandpiper
Lerma perpusilIa	Limnophila heterophylla	Common Teal
Azolla pinnata	Marsilea minuta	Cotton Teal
Pistia stratiotes	(E) Marginal Plants	Large Egret
Wolffia arrhiza	Alternanthera philoxeroides	Lesser Whistling Teal
(B) Suspended	Juessiea repens	Little Cormorant
Cerataphyllum demersum	Eclipta alba (L.)	Openbill Stork
Utricularia species	Lpomoea aquatica	Painted Snipe
(C) Anchored (Submerged)	Ludwigia adscendens	Pintail
Hydrilla verticillata	Phragmites karka	Pleasant Tailed Jacana
Alisma plantago-aquatica	Typha angustata	Purple Moorhen
Bergia capensis	Commelina species	Spat Bill Duck
Myriophyllum tufereuitan	Colaeasia eseuianta	Tufled Duck
Vallisneria spiralis	Polygonum plebeium	White Breasted Water Hen
Potamogeton species	Persicaria hydropiper	White Eyed Pochard (NT)
Hygrophila spinosa	Rumex dentatus	
Najar species		
Ottelia aides		

Table 41: Most Dominant Flora and Fauna of Wetland/ pond

⁴ These low-lying areas with marshy conditions are locally termed as 'beels'

The wetland / pond biodiversity found very rich in the project area. There are some threatened species like *Eclipta alba* and near threatened species like white eyed pochard. The mitigation measures build into the Environmental and Social Management Plans for avoiding negative impact on these species include: 1) Awareness raising of workers on conservation of threatened/ near threatened species, 2) Not performing hunting and poaching activity during construction work in near-around area of project area, 3) Not using any threatened/ near threatened species for commercial purpose and 4) Avoid to disturb such species to the possible extent.

4.17.5 Fish Biodiversity

A large portion of the population lives is depending upon the fish production, catching and trading. Damodar being rain fed river, remains almost dry throughout the year except few low-lying areas. However, it holds and carries huge water specially during monsoon season. Due to elevated bed height in initial 20 km. stretch (with respect to Damodar) Mundeswari river remains almost dry even during rainy season. Mundeswari become devastating only when there is heavy discharge from upstream dam and barrage. The list of fish fauna of different project sites was collected from the local community / fisher folk. The list of the fishes found is listed below.

Sl.	I. Scientific Name Local IUCN Population Human Use Feeding Ha					
No.		Name	ICCIV	ropulation	Human CSC	recuing mabie
1	Xenentodon cancila	Kakia	LC	DE	Ornamental Commercial	Omnivore
2	Amblypharyangodon	Mourola	LC	ST	Ornamental Commercial	Herbivore
	mola		_			
3	Danio devario	Techokha	LC	ST	Ornamental	Herbivore
4	Danio rerio	Techokha	NT	DE	Ornamental	Herbivore
5	Puntius ticto	Punti	LC	DE	Ornamental Commercial	Herbivore
6	Puntius sophore	Punti	LC	UN	Ornamental Commercial	Herbivore
7	Puntius conchonius	Punti	VU	ST	Ornamental Commercial	Herbivore
8	Salmostoma bacalia	Chela	LC	ST	Commercial	Herbivore
9	Labeo callbasu	Kalbose	LC	ST	Ornamental Commercial	Herbivore
10	Labeo bata	Bata	LC	UN	Aquaculture Commercial	Herbivore
11	Labeo rohita	Rui	LC	UN	Aquaculture Commercial	Herbivore
12	Cirrhinus mrigala	Mrigel	LC	ST	Commercial Aquaculture	Omnivore
13		Katla	NE	UN	Aquaculture Commercial	Herbivore
14	Amblypharyangodon	Mourola	LC	ST	Commercial	Herbivore
	mola					
15	Lepidocephalichthys	Guntey	LC	UN	Ornamental Commercial	Omnivore
	guntea					
	Gudusia chapra	Khaira	LC	DE	Commercial	Herbivore
17	Notopterus chitala	Chital	EN	UN	Ornamental Commercial	Omnivore
	Notopterus	Pholui	LC	DE	Ornamental Aquaculture	Carnivore
19	Chanda ranga	Chanda	NE	DE	Ornamental Commercial	Omnivore
	Chanda nama	Chanda	LC	UN	Ornamental Commercial	Omnivore
21	Channa punctala	Lata	LC	UN	Ornamental Aquaculture	Carnivore
22		Sal	LC	UN	Ornamental Aquaculture	Carnivore
	Channa striatus	Sol	NE	UN	Ornamental Commercial	Carnivore
24	0 0	Bele	LC	DE	Ornamental Commercial	Omnivore
	Nandus	Bheda	LC	DE	Ornamental Commercial	Carnivore
	Colisa fasciata	Khalisa	LC	DE	Ornamental	Omnivore
	Colisa lalia	Khalisa	NE	DE	Ornamental	Omnivore
	Mystus cavassius	Tengra	LC	DE	Commercial	Carnivore
	Mystus aor	Aard	VU	ST	Ornamental Commercial	Carnivore
	Mystus seenghala	Tangra	NE	UN	Commercial Aquaculture	Carnivore
33	Mystus tengara	Tangra	LC	DE	Ornamental Commercial	Carnivore
	Mystus vittatus	Tangra	LC	DE	Ornamental Commercial	Carnivore
35	Clarias batrachus	Magur	LC	UN	Ornamental Commercial	Carnivore

Table 42: Fish Diversity in the Lower Damodar under section of Mundeshwari Bifurcation

Sl. No.	Scientific Name	Local Name	IUCN	Population	Human Use	Feeding Habit
36	Pungasius	Pangus	LC	DE	Ornamental Commercial	Omnivore
37	Bagarius	Garua	VU	DE	Commercial	Herbivore
38	Wallago attu	Boal	NT	DE	Commercial	Carnivore
39	Heteropneustea fossilis	Singi	LC	ST	Ornamental Commercial	Carnivore
40	Macrognathus armatus	Ban	LC	UN	Commercial	Carnivore
41	Tetradon cutcutia	Тера	NT	DE	Ornamental	Herbivore

Source: International Journal of Scientific and Research Publications, Volume 3, Issue 6, June 2013 Note: IUCN Category: LC: Least Concern; NT: Near threatened; VU: Vulnerable; NE: Not Evaluated; Population Trend: DE: Decreasing, UN: Unknown, ST: Stable

More than forty species of fish are found in Lower Damodar. Roughly one third species are found either vulnerable (3), endangered (1), near threatened (3) and near extinction (5) as per IUCN categorization. The mitigation measures build into the Environmental and Social Management Plans for avoiding negative impact on these species include: 1) Awareness raising of workers on conservation of vulnerable, endangered, near threatened and near extinction species, 2) Not performing fishing activity during construction work in river/ canal or near-around area water-bodies, 3) Not using any threatened/ near threatened species for commercial purpose, 4) Any kind of work on river / canal bed like resectioning/ desiltation shall only be performed during non-monsoon period and 5) Any such species found during dewatering of active desiltation zone shall be preserved and immediately release to downstream river/ canal water.

4.17.6 Fishers Population

Fishery is mainly depending upon large number of tanks prevalent in the project area and fishing in the river. Fishing practice on Damodar river is decreasing gradually due to unavailability of water throughout the year, except monsoon period. Any kind of pisciculture activity is not observed in river. Discussion with Fishery Department confirms that non-presence of any natural breeding point in Damodar due to reduced water flow and siltation.

Number of fishers in the project blocks and project area is considerable. The same is reviewed, analysed and given in Table 43.

Name of District	Name of Block	Block Fisherman 2011	Project Area Fisherman 2011
	Dhaniakhali	8217	1643
	Tarakeswar	8027	7626
	Tarakeswar(M)		
	Haripal	5951	1012
Hooghly	Jangipara	4757	3663
	Arambag	4191	796
	Khankul I	9493	8449
	Khankul II	7084	7084
	Prusurah	3657	3657
	Jagatballavpur	5180	2227
	Uluberia I	9063	9063
	Uluberia II	7870	7870
	Uluberia (M)		
Howrah	Amta I	8192	8192
	Amta II	6928	6928
	Udaynarayanpur	6906	6906
	Bagnan I	8960	8960
	Bagnan II	5877	5877
Bardhhaman	Jamalpur	5417	1571
All		115770	97247

Source: Statistical Handbook, West Bengal

There are 97247 fishermen in the project area with the density of around 61 fishermen per square kilometres. Government provide support to these fishermen under different scheme to raise the capital formation and technology up gradation in the fishery sector thereby enhance the income of the fishermen.

4.17.7 Migratory Path

No migratory path of animals / birds found in and around the project site. As proposed sites are having human settlements on both sides of the embankment, and because of the flow of river, it has not been a suitable crossing over or migratory path for animals. However, increase in number of birds during monsoon is reported in certain cases.

4.17.8 Sensitive Areas

The proposed work side of each project activity and its influence area within 3 Km. radius does not form part of any National park, Wildlife Sanctuary, Biosphere Reserve, Tiger Reserve and Elephant Corridor except presence of Ramnabagan WLS (at Bardhhaman -1) at a distance of 2.5 km. away from DVC canal and 3.7 km away from Damodar river.



Figure 29: Location map showing Ramnabagan WLS at Bardhhaman-1 block of East Bardhhaman district

In the canal system, the rehabilitation / reconstruction of regulating structures will be for a limited period (around 10-15 days) and work zone is limited to the existing irrigation system. No project activity is proposed to be taken up in such sensitive locations.

4.17.9 Cropping Pattern

Different crops are grown in the project districts during different seasons and paddy is the prominent among them. Farmers in the district also grow course cereals, pulses, oil seeds, fibres and horticultural crops. Project district wise area covered under different crops are presented in the below table.

Project District	<i>v</i>	nd Area under Different Cro Kharif (Area in Ha)	A	Summer (Area in Ha)
	Cereals	79997	754	28290
	Coarse Cereals	135	67	0
	Pulses	116	669	70
Bankura	Oil seeds	34	5795	7759
	Fibre	222	0	0
	Hort. & Other crops	2037	12996	1355
	Total	82541	20281	37474
	Cereals	350919	21415	117260
	Coarse Cereals	8	0	10
	Pulses	731	23145	2112
Purba	Oil Seeds	30	29634	17560
Bardhhaman	Fibre	2551	0	0
	Potato including	2710	78217	4440
	Horticulture			
	Total	356949	153611	141382
	Cereals	23900	100	1100
	Coarse Cereals	500	20	15
	Pulses	0	155	5
Paschim	Oil Seeds	0	460	100
Bardhhaman	Fibre	0	0	0
	Potato including	450	1715	250
	Horticulture			
	Total	24850	2450	1470
	Cereals	159753	0	61095
	Coarse Cereals	40	0	0
	Pulses	0	4374	861
Hooghly	Oil seed	0	11601	48934
	Fibre	16117	0	0
	Other crops (potato)	0	78856	0
	Total	175910	94831	110890

Table 44: Crops Grown in Project District and Area under Different Crops

Primary study (villages adjacent to project locations in project blocks) observed that in villages adjacent to the project, paddy is the prominent crop grown by the farmers in all the agricultural seasons, Diversification in crop is observed in Rabi and Summer seasons when farmers take up vegetables, oil seeds and pulses along with floriculture. Findings of the primary study in project locations are presented in the table below.

 Table 45: Cropping Pattern among Farmers in Project Districts

Project District In Kharif		In Rabi	In Summer	
Bankura	Paddy	Paddy,	Paddy	
	-	Mustard, Potato, Wheat		
Purba Bardhhaman	Paddy	Paddy,	Paddy	
	-	Oilseed (Mustard),		
		Vegetables (Potato, Bitter Gourd)		
Paschim	Paddy	Mustard	Paddy	
Bardhhaman	-			
Howrah	Paddy,	Paddy,	Jute, Flowers,	
	Flowers,	Potato, Other Vegetables,	Vegetables (Okra, Potato etc.)	
	Vegetables	Pulses, Flowers, Groundnut	Paddy, Til	
Hooghly	Paddy	Paddy,	Banana, Brinjal, Chilly,	
	Vegetable (Okra)	Potato,	Ground Nut, Jute,	
		Mustard, Groundnut	Paddy, Watermelon	

Source: Field Study

4.17.10 Farming Practices

Mulching is not a common practice of farmers in the study area / villages in project blocks. Only 7.4 percent farmers use mulching for specific crops (mostly vegetables) whereas remaining farmers do not use mulching. Similarly, about 66.2 percent farmers do not adopt mixed cropping during agricultural seasons, though some farmers do that practice in Boro and Rabi season. Similar trend is observed in adoption and practice of intercropping system in project areas. Integrated farming system and crop rotation status is also not encouraging as 90.3 percent farmers and 91.9 percent farmers respectively do not practice. Some families are engaged in pisciculture activities (13.7 percent) in the command villages as a supportive livelihood.

4.17.11 Nutrient Management

Soil nutrient management is a critical aspect in the agriculture system. The soil fertility map of the project districts reveals that high soil organic carbon (0.75) is observed in 79 percent area of Bardhhaman followed by 52 percent area in Hooghly and 19 percent area of Bankura. It reveals that major part of Bankura district is low to medium in soil organic carbon. Further, pH value indicates that soil of these districts is mostly acidic and deficient in Boron and Zinc. Nitrogen content of soil in these districts. Use of Phosphorous and Potassium in these districts are low as substantial part of these districts are having moderate to high Phosphorous and Potassium content.

Primary field study reveals that 59.3 percent farmers have never tested their soil to understand soil composition and micronutrient content. About 7.4 percent farmers have done it in 5-7 years back whereas only 3.0 percent families conduct soil testing annually. Cultivation of nitrogen fixing crops is normally practiced by 5.8 percent families and green manuring by about 2.5 percent families. Use of vermi compost, though not very prominent, is used by 10.6 percent families. Similarly, use of Azolla / blue green algae is also very uncommon (less than 1.0 percent cases).

Farmers of the project area mostly use Urea, NPK, DAP and MOP fertilizers. Consumption of urea is more than other fertilizers. Approximately 150 kg/ha of NPK fertilizer is used in paddy fields (Irrigated) and 75-80 Kg/ha of NPK fertilizer is used in rainfed paddy fields. Use of organic manure (farmyard manure, compost, green manure) is the oldest practiced means of nutrient replenishment. But due to increasing trend of using cow dung as fuel and using crop residue as animal feed, use of organic manure is reduced. People in command area of the project also used animal waste as organic manure for their crops, However the use of organic manure is less than that of Mineral fertilizers. Key issues related to fertilizer application in the project districts are;

- 1. Unscientific application of fertilizer (higher doses);
- 2. Many farmers use fertilizer without soil test;
- 3. Inadequate technical inputs on fertilizer application;
- 4. Poor adoption of Integrated Plant Nutrient Management;
- 5. Input supplier to farmer extension which is more commercial and less technical;
- 6. Less use of organic manure in comparison to synthetic fertilizers
- 7. Less fertilizer efficiency and less adoption of fertigation method of application

4.17.12 Pest Management

In the process of preparation of ESIA, Focus Group Discussion (FGD) were conducted with the farmers of the project locations, in project districts to understand about the type of pesticides they mostly use. The discussions reveal that in most cases, pesticides are used by the farmers as prescribed by the local agrochemical shops. In many cases, farmers are also use a particular type of pesticide that is used and recommended by the fellow farmer of the locality for the specific crop. So, farmer to farmer sharing of pesticide use and advised by the local agrochemical shop play a vital role. Most of the farmers purchase pesticides from agrochemical shops by telling the type of infections or disease the plants are suffering from. Consumption of pesticides in project districts (figure of 2012) are presented in the below table.

Table 46: Pesticide consumption in the year of 2012					
Pesticides Use	Bankura	Bardhhaman	Howrah	Hooghly	Total
Pesticides Consumed [MT]	351.28	N.A.	4447	N.A.	4798.28
Source: District Agriculture Profile (NABARD)					

The project districts are having agricultural base with major emphasis on cereal, pulses and vegetables. Attack of pests is a common phenomenon in the project districts during agricultural season. Pests observed in the project districts by crop types are presented in the below table.

Table 47: Key Pests by Crop Categories in Project Districts Vegetable District Paddy Pulses Bankura Rice leaf Folder, Yellow Fruit borer (Tomato), Fruit and shoot borer Cutworms, stem (Brinjal), Thrips (Chillies) Fruit borer stem borer, striped stem fly, root knot (Okra) Fruit fly (Cabbage and Cauliflower) borer, Army worm nematode, soil beetle Bardhhaman Rice leaf Folder, Yellow Cutworms, stem Fruit borer (Tomato), Fruit and shoot borer stem borer, striped stem fly, root knot (Brinjal), Thrips (Chillies)Fruit borer (Okra) borer, Army worm nematode, soil Fruit fly (Cabbage and Cauliflower) beetle Howrah Rice leaf Folder, Yellow Cutworms, stem Fruit borer (Tomato), Fruit and shoot borer (Brinjal), Thrips (Chillies) Fruit borer stem borer, striped stem fly, root knot borer, Army worm nematode, soil (Okra) Fruit fly (Cabbage and Cauliflower) beetle Fruit borer (Tomato), Fruit and shoot borer Hooghly Rice leaf Folder, Yellow Cutworms, stem stem borer, striped stem fly, root knot (Brinjal), Thrips (Chillies) Fruit borer borer, Army worm nematode, soil (Okra) Fruit fly (Cabbage and Cauliflower) beetle

Commonly Used Pesticides and its WHO Classification:

Farmers use different pesticides for different crops which are normally procured from the local market by elaborating the disease type to the pesticide outlets. As agriculture extension services remain deficient due to various reasons, the pesticide outlets play a critical role in prescribing different pesticides for different insects / pests / plant diseases. The most commonly used pesticides in the villages near to the project locations are *alpha-cypermethrin, methyl parathion, imidacloprid, dichlorvos and phorate*. Farmers mostly store these chemicals and Pesticides in cowsheds, store rooms and bathrooms. Pesticides, that are commonly used by the farmers and its WHO category is presented in the below table.

Sl. No.		WHO Class	Sl. No.		WHO Class
1	Alpha-cypermethrin	II	7	Indofil	II
2	Methyl parathion	1a	8	Aldicarb	1a
3	Imidacloprid	II	9	Allethrin	Π
4	Dichlorvos	1b	10	Molinate	II
5	Phorate	1a	11	Oxamyl	1b
6	Athidathion	0	12	Paraquat	II

 Table 48: Chemical Pesticides in use by the Farmers in Project Districts

Note: 1a: Extremely hazardous; 1b: Highly Hazardous; II: Moderately hazardous; O: Obsolete

Key Issues in Pesticide Use:

- 1. WHO classified 1a, 1b and II pesticides, i.e., extremely hazardous, highly hazardous and moderately hazardous pesticides are in use in the project districts;
- 2. Knowledge on pesticide application / doses of application is rudimentary and depends mostly on prescription of the agrochemical shops;
- 3. Use of organic pesticides is limited in different stages of crop development;

- 4. Doses of pesticide use is comparatively higher than prescribed norms;
- 5. Physical and cultural method of pest / insect control is very less adopted;
- 6. Integrated pest management practices by crop types is less;
- 7. Unscientific way of pesticide storage at household level which may have adverse impact on family members;
- 8. Personal protective measures / Physical safety equipment is limited to covering mouth and nose with cloths;
- 9. Agri-extension services on pesticide application and promotion of IPM principles are limited.

Field assessment finds that use of synthetic / chemical pesticides is rampant and all farmers use chemical pesticides. Adoption of integrated pest management practices is rare in the command villages. Certain farmers adopt Pheromone trap (5.5 percent), light trapping (1.3 percent), biological treatment (16.2 percent) and mechanical (manual) treatment (23.3 percent).

4.18 Social Environment

4.18.1 Demography

The population density among the project districts is highest at Howrah and lowest at Bankura. The sex ratio is highest at Hooghly district, which is marginally higher than the state value. Decadal growth rate in project district varies from 9.5% in Hooghly to maximum of 13.5% at Howrah.

	Table 49:	Demographic	profile of whole	project district
--	-----------	-------------	------------------	------------------

Indicators	Bankura	Bardhhaman (Purba & Paschim)	Howrah	Hooghly
Population	7,14,599	77,17,563	48,50,029	55,19,145
Decadal growth rate (%)	12.65	11.9	13.5	9.5
Population Density	523	1099	3306	1753
Sex Ratio	957	932	939	961
Work Participation Rate	40.77%	37.7%	37.5%	39.0%
Main Workers	25.48%	28.1%	30.9%	31.1%
Literacy Rate	70.26%	76.2 %	80.0 %	81.8 %
Scheduled Caste	32.65%	27.41%	14.82%	24.35%
Scheduled Tribe	10.25%	6.34%	0.31 %	4.15 %
Urban Population	8.33%	39.89%	63.4 %	38.6%

Note: This table represents total figure of project districts.

4.18.2 ST & SC Population

Concentration of Scheduled Tribe (ST) is maximum (10.25%) in Bankura district and minimum (0.31%) in Howrah district. Average ST concentration at project blocks is only 5.26%, which is lower than state average of 5.80%. However, district specific project blocks analysis reveals that, ST concentration is maximum at Bardhaman and minimum at Howrah.

The SC population is predominant in all project district. Average SC population (31.2%) in project districts is marginally below state average (32.65%). Secondary study reveals that ST population is present in all project blocks. In Bankura district, ST concentration is lowest (1.64%) at Barjora block and highest (3.5%) at Sonamukhi block. In West Bardhhaman ST concentration is highest (10.2%) at Kanksa and lowest (6.9%) at Faridpur Durgapur. In East Bardhhaman, ST concentration is more than 10% in 8 project blocks and less than 5% in 7 project blocks. ST concentration is highest at Memari – II (18.4%), followed by Kalna – II (17.28%), Memari – I (15.7%), Jamalpur (15.1%) and Ausgram - II (14.4%) in East Bardhhaman district. In Howrah district, ST population is lowest (0.04%) at Uluberia-II block, followed by Shyampur – II block (0.05%) and highest (1.03%) at Jagatballavpur block. In 4 blocks of Hooghly district, ST population concentration is more than 9% and remaining 11 blocks has less than 7% ST concentration. Block wise ST population is given in Annexure- 8.

Items Bankura		Purba	Paschim	Howrah	Hooghly	Total (in 51
		Bardhhaman	Bardhhaman			Blocks)
Household	151,989	806,809	42,590	372,070	706,281	2,079,739
Population	688,813	3,459,154	188,964	1,688,303	3,053,642	9,078,876
SC Population	291,761	1,161,884	70,652	376,505	929,574	2,830,376
ST Population	17,508	299,879	19,927	3,820	195,422	536,556
% of SC Population	42.4	33.6	37.4	22.3	30.4	31.2
% of ST Population	2.5	8.7	10.5	0.2	6.4	5.9

Table 50: Project district wise SC & ST population concentration

Note: This table represents only rural population of 51 project blocks (41- Irrigated and 10 - Flood affected) of these five districts

4.18.3 Distribution by Age Group

Majority of the head of affected families in the project location belongs to 18 to 60 age group (77.9 percent) followed by 60+ age category (22.0). Percentage of head of the affected families in 60+ age group found to be highest in upper Rampur (27.1 percent) followed by Damodar right. However, a significant percentage of families are having aged persons of 60+ age group in project locations.

Table 51: Distribution of Head of the Households by Age Group

Project Locations	Distribution of Head of the Households by Age Group							
	>=6 & <18		>=18 & <60		>=60 Years		Total	
	No.	%	No.	%	No.	%	No.	%
Damodar Left	0	0.0	976	80.6	235	19.4	1211	100.0
Damodar Right	0	0.0	278	73.7	99	26.3	377	100.0
Hurhura Left	0	0.0	293	77.7	84	22.3	377	100.0
Upper Rampur	1	0.3	209	72.6	78	27.1	288	100.0
Total	1	0.0	1756	77.9	496	22.0	2253	100.0

Source: Field Study

4.18.4 Women Headed Families

About 9.7 percent families are headed by women out of total 2253 affected families. In remaining cases, male is the head of the family. Of the total affected households in any project location, highest percentage of women headed households found in Damodar left (10.6 percent) followed by Hurhura left (10.3 percent) and Damodar right (9.8 percent).

Project Locations	Μ	Male		male	T	Total		
	No.		No.		No.			
Damodar Left	1083	89.4	128	10.6	1211	100.0		
Damodar Right	340	90.2	37	9.8	377	100.0		
Hurhura Left	338	89.7	39	10.3	377	100.0		
Upper Rampur	274	95.1	14	4.9	288	100.0		
Total	2035	90.3	218	9.7	2253	100.0		

Table 52: Distribution of Head of Household by Sex

Source: Field Study

4.18.5 Distribution of Affected Structures by Social Groups

Residential Structures: With less concentration of ST population, 1.6 percent of the existing residential structures belong to scheduled tribes. Highest percentage of residential structures belong to other categories (52.0 percent) followed by scheduled caste (46.4 percent). (Note: 1076 structures own by 1057 families).

House Cum Shop: Tribal households do not have any residential cum business establishment (house cum shop). Highest percentage of such structures belong to families of other social categories (80.8 percent) followed by scheduled caste (19.2 percent).

Boundary Wall: Majority of the boundary wall belongs to families of other social category (83.6 percent) followed by scheduled caste (16.4 percent). Boundary walls belonging to ST families could not be observed in the studied locations.

Toilet: Around 64.6 percent toilets belong to families of other social categories and 34.8 percent to scheduled caste and only 0.6 percent belongs to tribal families.

Cattle Sheds: Ownership pattern of cattle sheds remain more or less same to that of earlier structures. The families of other social categories having highest ownership (63.4 percent) followed by scheduled caste families (34.8 percent) and tribal families (1.8 percent).

Table 53: Structural Type Structures		SC	S	Г	(Other	Т	otal
	No.	%	No.	%	No.	%	No.	%
Residential								
Pucca	95	25.8	0	0.0	273	74.2	368	100.0
Semi-Pucca	225	51.8	9	2.1	200	46.1	434	100.0
Kutcha	128	62.7	7	3.4	69	33.8	204	100.0
Bamboo Shed	48	78.7	1	1.6	12	19.7	61	100.0
Asbestos Shed	3	33.3	0	0.0	6	66.7	9	100.0
Total	499	46.4	17	1.6	560	52.0	1076	100.0
House Cum Shop								
Pucca	3	8.6	0	0.0	32	91.4	35	100.0
Semi-Pucca	10	27.0	0	0.0	27	73.0	37	100.0
Kutcha	2	66.7	0	0.0	1	33.3	3	100.0
Bamboo Shed	0	0.0	0	0.0	2	100.0	2	100.0
Asbestos Shed	0	0.0	0	0.0	1	100.0	1	100.0
Total	15	19.2	0	0.0	63	80.8	78	100.0
Boundary Wall								
Pucca	8	19.5	0	0.0	33	80.5	41	100.0
Semi-Pucca	1	5.6	0	0.0	17	94.4	18	100.0
Asbestos Shed	1	50.0	0	0.0	1	50.0	2	100.0
Total	10	16.4	0	0.0	51	83.6	61	100.0
Toilet								
Pucca	10	40.0	0	0.0	15	60.0	25	100.0
Semi-Pucca	44	34.1	1	0.8	84	65.1	129	100.0
Kutcha	0	0.0	0	0.0	1	100.0	1	100.0
Bamboo Shed	1	33.3	0	0.0	2	66.7	3	100.0
Total	55	34.8	1	0.6	102	64.6	158	100.0
Cattle Sheds								
Pucca	2	16.7	0	0.0	10	83.3	12	100.0
Semi-Pucca	37	26.8	4	2.9	97	70.3	138	100.0
Kutcha	26	28.9	0	0.0	64	71.1	90	100.0
Bamboo Shed	49	55.7	2	2.3	37	42.0	88	100.0
Total	114	34.8	6	1.8	208	63.4	328	100.0
Business Shop								
Pucca	55	19.7	2	0.7	222	79.6	279	100.0
Semi-Pucca	93	25.0	3	0.8	276	74.2	372	100.0
Kutcha	3	20.0	0	0.0	12	80.0	15	100.0
Bamboo Shed	10	43.5	0	0.0	13	56.5	23	100.0
Asbestos Shed	0	0.0	0	0.0	4	100.0	4	100.0
Total	161	23.2	5	0.7	527	76.0	693	100.0

Table 53: Structural Typology by Social Groups

Structures	5	SC	S	Т	(Other	Т	otal
	No.		No.		No.		No.	
Sheds								
Pucca	0	0.0	0	0.0	4	100.0	4	100.0
Semi-Pucca	18	36.7	0	0.0	31	63.3	49	100.0
Kutcha	10	43.5	1	4.3	12	52.2	23	100.0
Bamboo Shed	40	43.0	0	0.0	53	57.0	93	100.0
Total	68	40.2	1	0.6	100	59.2	169	100.0
Bedi								
Pucca	1	16.7	0	0.0	5	83.3	6	100.0
Semi-Pucca	0	0.0	0	0.0	5	100.0	5	100.0
Bamboo Shed	1	50.0	0	0.0	1	50.0	2	100.0
Total	2	15.4	0	0.0	11	84.6	13	100.0

Source: Field Study

Note: BEDI refers to cemented / non-cemented platforms used for individual / community purposes / socio-cultural use.

Business Shop: Of the total business units / shops that are observed, 76.0 percent belong to other classes and 23.2 percent to scheduled caste families. Ownership of business shops by tribal families is limited to 0.7 percent of the total such identified units.

Sheds: Different other types of sheds are observed in the studied locations, of which 59.2 percent belong to other social categories and 40.2 percent to scheduled caste families. Tribal families having such shed/s is minimal.

Bedi: Of the total bedis identified in the project locations, tribal families do not have this structure whereas majority of bedis belong to other social categories (84.6 percent) and scheduled caste families (15.4 percent).

Structures	S	С	S	T	Ot	her	Т	otal
	No.		No.		No.		No.	
Residential								
<500 Sq. Ft.	341	51.82	14	2.13	303	46.05	658	100.00
>=500 Sq. Ft.	148	37.09	2	0.50	249	62.41	399	100.00
Total	489	46.26	16	1.51	552	52.22	1057	100.00
Residential Cum Shop								
<500 Sq. Ft.	11	23.91	0	0.00	35	76.09	46	100.00
>=500 Sq. Ft.	4	12.50	0	0.00	28	87.50	32	100.00
Total	15	19.23	0	0.00	63	80.77	78	100.00
Residential Cum Shop								
<100 Sq. Ft.	7	15.91	0	0.00	37	84.09	44	100.00
>=100 Sq. Ft.	3	17.65	0	0.00	14	82.35	17	100.00
Total	10	16.39	0	0.00	51	83.61	61	100.00
Toilet								
<35 Sq. Ft.	43	39.81	1	0.93	64	59.26	108	100.00
>=35 Sq. Ft.	12	24.00	0	0.00	38	76.00	50	100.00
Total	55	34.81	1	0.63	102	64.56	158	100.00
Cattle Shed								
<200 Sq. Ft.	69	35.38	5	2.56	121	62.05	195	100.00
>=200 Sq. Ft.	45	33.83	1	0.75	87	65.41	133	100.00
Total	114	34.76	6	1.83	208	63.41	328	100.00
Business Shop								

Table 54: Average Area of the Structures by Social Groups

IWD, Govt. of WB

Structures	S	С	S	Т	Ot	her	Т	otal
	No.		No.		No.		No.	
<275 Sq. Ft.	112	23.48	2	0.42	363	76.10	477	100.00
>=275 Sq. Ft.	49	22.69	3	1.39	164	75.93	216	100.00
Total	161	23.23	5	0.72	527	76.05	693	100.00
Sheds								
<150 Sq. Ft	43	44.33	0	0.00	54	55.67	97	100.00
>=150 Sq. Ft.	25	34.72	1	1.39	46	63.89	72	100.00
Total	68	40.24	1	0.59	100	59.17	169	100.00
Bedi								
<150 Sq. Ft.	1	20.00	0	0.00	4	80.00	5	100.00
>=150 Sq. Ft.	1	12.50	0	0.00	7	87.50	8	100.00
Total	2	15.38	0	0.00	11	84.62	13	100.00

Source: Field Study

Note: BEDI refers to cemented / non-cemented platforms used for individual / community purposes / socio-cultural use.

4.18.6 Literacy

According to the 2011 census, the average literacy rate (78.7) in project districts is much more than state (76.3%) as well as country (73%) average. Average urban literacy rate is above 80% in all the project districts and rural literacy rate is below 80 percent in all the project districts. Bankura has rural literacy rate (71%) below state as well as national average. There is a gap between male and female literacy, which is most pronounced in Bankura. Elsewhere the gender gap is less than the national average (16.2%).

Table 55: Literacy Rate in Project District

District	Literacy	Male literacy rate			Femal	le literac	y rate	Gender gap in literacy		
	Rate (%)	T (%)	R (%)	U (%)	T (%)	R (%)	U (%)	T (%)	R (%)	U (%)
Bankura	71	80	79.1	90.1	60.1	58.3	78.5	20	20.8	11.6
Bardhhaman	77.2	82.4	79.1	87.3	69.6	65.9	75.3	12.8	13.3	12
(Purba & Paschim)										
Howrah	83.9	87	84.7	88.2	79.4	75	82	7.5	9.8	6.2
Hooghly	82.6	87	84.8	90.5	76.4	72.1	83.1	10.7	12.7	7.4
Project Average	78.7	84.1	81.9	89.0	71.4	67.8	79.7	12.8	14.2	9.3

Note: This table represents total figure of project districts (T: Total; R: Rural; U: Urban)

4.18.7 Working Population

The male worker population in the project districts is around 51.0 percent and female worker population is around 49.0 percent. Male main worker and marginal worker population is higher than female worker population whereas female non-worker population is higher than male.

Table 56: Worker and No	able 56: Worker and Non-Worker Population									
District		Male Popu	lation		Female Population					
	Main	Marginal	Non-	Total	Main	Marginal	Non-	Total		
	Worker	Worker	Worker		Worker	Worker	Worker			
Bankura	24.2	6.6	20.5	51.2	5.2	6.3	37.3	48.8		
Bardhhaman (East)	24.6	6.8	19.7	51.0	5.0	5.0	39.0	49.0		
Bardhhaman	19.7	10.3	21.7	51.6	3.6	7.2	37.5	48.4		
(West)										
Howrah	25.1	6.0	20.1	51.2	3.2	3.3	42.2	48.8		
Hooghly	25.8	6.0	19.0	50.8	4.5	4.4	40.3	49.2		
Average (Project District)	23.8	7.1	20.2	51.2	4.3	5.3	39.3	48.8		

Note: This table represents only rural population of 51 project blocks (41- Irrigated and 10 - Flood affected) of these five districts

4.18.8 Livelihood

The livelihood profile of the state varies widely across the districts. The proportion of cultivators is the largest in Bardhhaman (E&W) and Bankura district, and the smallest in Howrah. In the latter district, there is a large percentage of household industrial workers. In Howrah, there are a large percentage of female household industrial workers followed by Bardhhaman and Hooghly district. Other workers have a large presence in Bardhhaman, Howrah and Hooghly.

District		Male Worker (Both Main and Marginal) (% Distribution)								
	Culti	vator	ator Agricultural		Household		Other (Worker)		Total	
			Lab	ourer	Industria	l Worker				
	% of	% of	% of	% of	% of	% of	% of	% of	% of	
	State	District	State	District	State	District	State	District	State	
Bankura	6.16	57.75	5.17	80.29	2.69	6.26	2.63	74.81	3.93	
Bardhhaman	7.09	66.54	9.40	146.07	5.81	13.51	8.86	252.02	8.58	
(Purba & Paschim)										
Howrah	1.58	14.84	2.15	33.47	17.85	41.49	7.82	222.58	5.61	
Hooghly	5.32	49.95	5.58	86.73	5.98	13.89	7.26	206.74	6.41	

Table 57: Male Work Force (Main and Marginal)

Note: This table represents total figure of project districts.

Table 58: Female Work Force (Main and Marginal) Particular

District	% Distribution of Female Worker (Both Main and Marginal)								
	Cult	ivator	Agricu	Agricultural		HH Industrial		Other (Worker)	
			Labo	ourer	Wo	orker			
	% of	% of	% of	% of	% of	% of	% of	% of	% of
	State	District	State	District	State	District	State	District	State
Bankura	5.31	16.04	9.59	128.50	2.33	15.38	2.66	43.57	5.17
Bardhhaman	3.74	11.29	9.97	133.57	4.43	29.27	7.87	128.68	7.69
(Purba & Paschim)									
Howrah	1.53	4.61	0.77	10.35	7.32	48.39	5.76	94.23	4.00
Hooghly	3.27	9.87	6.12	82.02	3.35	22.14	6.19	101.15	5.46

Note: This table represents total figure of project districts.

4.18.9 Operational Holding

Land holding pattern reflects that all the project districts are having significant percentage of marginal and small farmers. In Bankura, 68.0 percent farmers are having less than 1.0 Ha. of land and percentage of holding to total holding is 36.0 percent. Of the total farmers, 21.0 percent are having 1.0 to 2.0 Ha. of land with 31.0 percent of the total land whereas only 11.0 percent farmers are in the holding category of greater than 2.0 Ha. of land with 33.0 percent of the total area of holding.

District	Item	Classification of Holding	<= 1 Ha	>1 to <= 2 Ha	>2 Ha	Total
Bankura	Holding	Nos.	278414	85292	44325	408031
		% to Total	68	21	11	100
	Area	Ha.	148494	125064	133850	407408
		% to Total	36	31	33	100
Bardhhaman	Holding	Nos.	325565	88410	38892	452867
		% to Total	72	20	8	100
	Area	Ha.	191610	149896	130612	472118
		% to Total	41	32	27	100
Howrah	Holding	Nos.	256387	22339	5369	284095
		% to Total	90.24	7.86	1.9	100
	Area	Ha.	81880	26669	13242	121791
		% to Total	67.23	21.9	10.87	100
Hooghly	Holding	Nos.	293535	40363	8633	342531

Table 59: Project district wise land holding status

District	Item	Classification of Holding	<= 1 Ha	>1 to <= 2 Ha	>2 Ha	Total
		% to Total	86	12	3	100
	Area	ha.	128989	61311	25855	216155
		% to Total	60	28	12	100
Total	Holding	Nos.	1153901	236404	97219	1487524
		% to Total	77.57	15.89	6.54	100.00
	Area	Ha.	550973	362940	303559	1217472
		% to Total	45.26	29.81	24.93	100.00

Source: NABARD

Note: This table represents total figure of project districts.

In Bardhhaman, less than 1.0 Ha. of land holding is more prominent as 72.0 percent farmers are in this category with holding of 41.0 percent of the total land. About 20.0 percent farmers who have holding size of 1.0 to 2.0 Ha. having 32.0 percent of the total land and remaining 27.0 percent land belongs to 8.0 percent farmers who have average holding of more than 2.0 Ha. of land. Similar trend is observed in other two project districts, i.e., Howrah and Hooghly.

The study conducted adjacent to the project sites reveals that the average land holding of farmers / families in the project areas (villages near the project sites in the project blocks) found to be 77 Katha or 1.28 acres (one acre is equal to 60 Katha). The average land holding in West Bardhhaman is found to be highest with 162 Katha (2.7 acres) and lowest in Howrah (53.28 Katha) and Hooghly (61.47 Katha). In Bankura, the average land holding is 82.95 Katha and 98.81 Katha in East Bardhhaman.

Average la	nd Holding			
	ina monanis	Median Value of	Distribution of	
In Katha	In Acre	Land Holding	Households (%)	
82.945	1.38	70.00	9.6	
98.809	1.65	70.00	30.1	
162.040	2.70	100.00	4.4	
53.281	0.89	40.00	26.3	
61.471	1.02	40.00	29.6	
77.008	1.28	50.00	100.0	
	82.945 98.809 162.040 53.281 61.471	82.945 1.38 98.809 1.65 162.040 2.70 53.281 0.89 61.471 1.02	82.945 1.38 70.00 98.809 1.65 70.00 162.040 2.70 100.00 53.281 0.89 40.00 61.471 1.02 40.00	

Source: Field Study

The operational holding of the families is marginally higher than own legal holding because of sharein / leased-in land used for cultivation.

Table 61: Operational Holding Pattern among Farmers in Project Districts							
Project District	Average la	Average land Holding		Distribution of			
	In Katha	In Acre	Land Holding	Households (%)			
Bankura	93.60	1.56	80.00	8.1			
Purba Bardhhaman	107.96	1.80	80.00	26.5			
Paschim	195.70	3.26	110.00	4.3			
Bardhhaman							
Howrah	61.21	1.02	50.00	28.1			
Hooghly	48.98	0.82	30.00	33.0			

Source: Field Study

Total

4.18.10 Water User Association / Chalk Committee

77.97

Water User Associations (WUA) / Chalk Committee (CC) have been formed to manage irrigation supply in different parts of the canal system. They are primarily the water supply management body of the farmers who assess the need for irrigation and plan to distribute in an equitable manner. In the opinion of farmers in Bankura and Bardhhaman (east & west), there is no WUA / CC is existing for water regulation and management. In some pockets of Hooghly and Howrah districts, such people's

1.30

50.00

100.0

organizations are existing. Overall, in 6.0 percent farmers are of the opinion that the WUA / CC is defunct whereas 10.6 percent farmers are of the view that they are existing and in majority of 83.4 percent cases, farmers are of the opinion of non-existence of such association / committee. In such a situation, it is important for the project to examine the current status of WUA / CC in each canal system (main / branch / distributaries) and take promotional and strengthening measures under the project.

Chapter 5: Analysis of Alternative

Alternatives are sorted out in three distinct aspects of the project implementation. These are critically analyzed for decision making on the basis of most feasible alternative. Three such aspects considered for analysis of alternatives are:

- 1. Pre-Project Development Alternatives
- 2. Project Locational Alternatives
- 3. Analysis of Technical Alternatives

5.1 **Project Development Alternatives**

Based on the project development objective and in line with the project components, different activities were listed out at the initial stage of the project design for feasibility assessment and adoption in the project. Extensive exercises for identification of feasible alternatives in planning, design & location specific application were carried out in different phases during the project design stage, involving different stakeholders in the process.

Keeping the focused objective in the perspective as well as the key impact areas such as human settlements near embankments, length of the rivers, length of the irrigation system, it was urgently necessary to find out feasible solutions to control flood and improve irrigation through analysis of alternatives. Several structural and Non-Structural alternatives were discussed for irrigation improvement and flood control in the command area of Damodar. Many activities under broad sub-projects, having feasibility of execution, were considered at the initial stage of project formulation. However, after taking the environmental and social impact levels and locational suitability in to account, certain activities were considered for retention with change in design specification and few were dropped / discarded at the initial stage adhering to Project Development Objective. Many activities shortlisted at this stage were renamed or rephrase to bring more clarity. Project activities which were discussed at the initial stage of the project formulation are presented in the table below.

	able 62: Selection of project activities to meet project objectives				
SI.	Project activities considered at initial stage of project formulation	Decision after			
No.		review			
Α	Irrigation Monetarization				
1	De-siltation of identified reaches of Canal system in various levels of main canals, branch canals, distributaries, minors etc. for restoring carrying design capacities	Continued and renamed			
2	Lining of earthen portion of canals to minimize seepage loss	Continued and reframed			
3	Renovation of Damaged structures	Continued and reframed			
3a	Repair of the canal structure (Piers, Wing walls) with replacement of damaged gates, gate operating system, gangways etc.	Continued and reframed			
3b	Reconstruction of Heavily damaged U/S and D/S floors of damaged Regulators/ Fall cum Regulators, Falls of Main, Branch and Large distributaries. Reconstructing slope protection /pitching U/S and D/s of structures, Providing cut off walls in U/S and D/S of floors.	Continued and reframed			
3c	All uncontrolled outlet structures will be pucca structures	Continued and reframed			
3d	Gate at the mouth of uncontrolled outlet structure	Continued and reframed			
4	Construction of regulating structures (Duck bill weir) at tail end of canals	Continued			
5	Construction of rubber dams at identified location across rivers/channels where there is a precedence of construction of earthen Boro embankments across such rivers/channels every year and or at permanent structures constructed across rivers/ channels to store water for boro irrigation (mainly)	Alternative technology proposed			

Table 62: Selection of project activities to meet project objectives

SI. No.	Project activities considered at initial stage of project formulation	Decision after review
6	Construction of field channels in semi-critical Blocks, where outlet gates have a	Dropped
	command of 40 Ha or more.	
7	Construction of low height ungated broad crested weirs at new locations on local	Reframed and
	rivers / drainage channels, within and outside command to irrigate more areas in the	continued
	non-monsoon season.	
8	Micro irrigation (pressurized irrigation) in the RBMC system in sync with local	Reframed and
	demand and available/prospective cold chain infrastructure, with a view to irrigate	continued
	water efficient crops.	
9	Artificial recharge in semi-critical Blocks by installation of RRTWs and other	Droped
	possible means.	
B	Irrigation Management	
1	Automated gate operation with centralized control only in the main canal and offtake	Continued
	head regulators of branch canals.	
2	Development of framework of MIS system for monitoring and also development of	Continued
	mobile based apps, preferably of Subdivision/Section offices.	
3	Capacity strengthening of IWD, operators, farmers & other Convergent Departments	Continued
С	Flood Management	
1	Desiltation of large rivers like Mundeswari, Damodar in flood affected areas of	Scope changed
	Howrah and Hooghly districts to increase carrying capacities.	and continued
2	Construction of a large structure on Damodar for equitable distribution of flood water	Dropped
	between Damodar and Mundeswari	
3	De siltation of other smaller rivers and drainage channels with a focus to augment	Scope changed
	passing of flood discharge of Lower Damodar basin at the quickest possible time to	and continued
	minimize extent, depth and duration of inundation.	
4	Construction of Broad Crested Weirs over Damodar Right Dwarf embankment to	Scope changed
	allow controlled spilling of flood water.	and continued
5	Flood Wall with Sheet pile with concrete top structure to be provided on Damodar	Continued
	Left Protected embankment where freeboard is inadequate	
6	Improving Upper Rampur & Lower Rampur Channels (flowing between Mundeswari	Scope changed
	and Amta Channel almost parallel and out-falling in Hurhura Channel) to sustain	and continued
	flood of 10 years flood frequency by providing adequate freeboard through provision	
	of flood wall on Left Embankments.	
7	Flood embankments of other smaller rivers to be strengthened on country side with	Scope changed
	earth cover	and continued
8	Eroded banks of Damodar, Mundeswari and other rivers to be protected with Geo	Scope changed
	bags and laterite boulders.	and continued
9	Re modelling & Reconstruction of sluices at the out falls of drainage channels.	Continued
10	New Pump houses to be constructed for easing flood congestion in some areas. Land	Dropped
	will be purchased for pump house construction	
11	Development of road network over embankment	Dropped
12	River training works in Rupnarayan and Mundeswari rivers	Dropped
13	Damaged bridges on two drainage channels (Maja Damodar and Madaria Khal) to be	Dropped
	newly constructed after desiltation	
14	New channel to link Dakatia diversion and Madaria canal	Dropped
15	Construction of sluice gate at the outfall of Dakatia diversion with Madaria.	Dropped
16	Desiltation of Dakatia diversion	Dropped
17	Flood warning alarm system	Dropped
D	Crop Diversification	
1	Prospective development of cold chain infrastructure with a view to irrigate water	Dropped
1	efficient crop.	Dropped
2	Adoption of floating cage culture (Pisciculture) in Canals having water depth of 2.75	Continued
-	m to 3 m during four months of monsoon (Kharif).	Continued
7	1) Decision as "Continued and renamed" indicate that the item is required to meet the project obje	stings had is non and

Note: 1) Decision as "Continued and renamed" indicate that the item is required to meet the project objectives but is renamed for better clarity.

2) Continued and reframed means that the item is continued with change in design quantity and specification etc.

3) Continued means that the activity is being taken-up for execution.

4) Dropped indicates that this item / activity is being dropped and not considered under the scope of the project.

5.2 Locational Alternative

Different alternative locations and other alternatives for all project activities were initially thought of during feasibility study process for irrigation improvement and flood management works. Based on the alternative analysis, decision was taken to the best possible alternatives.

Environmental & Social implications of selected project activities are considered for alternative study inter-alia supporting the decision-making mechanism. These are analyzed for project activities in construction phase and post-construction phases. The final selected options with quantity for components wise project activity are given in table below.

Table 63: Locational Alternative

Sub-component/ Investment activity	Initially Selected	Final Selected	Reason of Selection
B. Modernization of Irrigation	Initially Scietted	Final Sciette	Keason of Selection
Infrastructure			
B.1- Main and Distribution Canal (L1,	L2 & L3) Moderniza	ition	
I. Restoration of carrying capacity (Earth work for re-sectioning) of Main, Branch and Distributaries canals	De-siltation of identified reaches of Canal system	1045.46 Km.	Selected canal section where design capacity has reduced significantly will fulfill project objective; Impact on irrigation supply will be limited to working stretch selected for resectioning at a particular time- entire canal stretch will not be impacted; easy to reuse of small quantum of excavated material in canal bank leveling and sectioning work; benthic communities of intervention stretch will only be impacted; Presence of benthic communities in non-intervention stretch at downstream and upstream will help in reaeration to maintain aquatic biosystem
II. Slope stabilization of critically affected reaches by PCC Block lining	Entire earthen portion of canals	276.68 Km.	Bed lining will restrict ground water recharge and impact on natural aquatic bio-diversity; Slope lining will reduce seepage losses and stabilize canal banks; Chances of breaching in high filling reaches of canals will be reduced; Slope lining will help in maintaining canal morphology by maintaining smooth water flow and restricting soil erosion and downstream sediment transportation
III. Rehabilitation and upgradation of canal regulating structures	All damaged structure	722 Nos.	Rehabilitation and upgradation of only selected damaged structure will fulfill project objective of improving irrigation supply and minimize water losses from damage structure; These rehabilitated and upgradated structure will help in recharging ground water as well; Improve irrigation distribution and management system; Rehabilitation and upgradation of only selected damaged structure will reduce burden of generated C&D waste disposal; Generated less quantum of C&D waste can be reutilized in backfilling of damaged village road and sold to local contractor;
IV. Providing controlled structures (Duckbill weirs) to maintain required FSD		359 Nos.	Help in better distribution of irrigation water to tail users specially during Boro/ Summar season; Help in recharging ground water; Motivate tail end farmers in using surface irrigation and reduce dependability on ground water based irrigation; help in maintaining soil moisture specially in tail end
		-	
B.2- Minor Canal (L4) and Chak Infra			
I. Restoration of carrying capacity (Earth work for re-sectioning) of other Minor/ Sub-minor (LVL 4)	De-siltation of identified reaches of Canal system	1246.98 Km.	Selected canal section where design capacity has reduced significantly will fulfill project objective; Impact on irrigation supply will be limited to working stretch selected for resectioning at a particular time- entire canal stretch will not be impacted; easy to reuse of small quantum of excavated material in canal bank leveling and sectioning work; benthic communities of intervention stretch will only be impacted; Presence of benthic communities in non-intervention stretch at downstream and upstream will help in reaeration to maintain aquatic biosystem

Sub-component/ Investment activity	Initially Selected	Final Selected	Reason of Selection
II. Slope stabilization of critically affected reaches of Minor / Sub-minor	Entire earthen portion of canals	182.3 Km.	Bed lining will restrict ground water recharge and impact on natural aquatic bio-diversity; Slope lining will reduce seepage losses and stabilize canal banks; Chances of breaching in
(LVL 4) by PCC Block lining	portion of culture		high filling reaches of canals will be reduced; Slope lining will help in maintaining canal morphology by maintaining smooth water flow and restricting soil erosion and downstream sediment transportation
III. Rehabilitation and upgradation of canal regulating structures of Minor / Sub-minors (L 4)	All damaged structure	744 Nos.	Rehabilitation and upgradation of only selected damaged structure will fulfill project objective of improving irrigation supply and minimize water losses from damage structure; These rehabilitated and upgradated structure will help in recharging ground water as well; Improve irrigation distribution and management system; Rehabilitation and upgradation of only selected damaged structure will reduce burden of generated C&D waste disposal; Generated less quantum of C&D waste can be reutilized in backfilling of damaged village road and sold to local contractor;
IV. Construction of gates/ shutters at uncontrolled existing outlets	All uncontrolled outlet structures	6000 Nos.	Selected number will reduce water loss/ seepage loss significantly; this will help in recharging ground water as well; Improve irrigation supply and management; limited obstruction to natural water flow due to strategic selection of outlet structure;
V. Irrigation through installation of pressured supply	Semi critical (ground water) blocks	2 nos. sump	This is a promotional activity; reduce water loss due to flood-based irrigation; supply of irrigation to tail end and high land; help in promoting high value horticulture crop; reduce stretch on ground water resources
VI. Construction of water retaining structure over minor channel (Banka, Khari, Behula & Gangur) to create storage for use in rabi crops		Location to be finalised post investigation	Improved access to irrigation water during lean period; Help in recharging ground water recharge as well; All these structures will be constructed over small river channel with very low tidal flow; Height of structure will be restricted within 1.5 meter height hence limited obstruction on natural channel flow;
C. Flood Management I. Desiltation of Mundeswari river from Beguahana to further down stream	10-12 km.		Entire 19.67 km. stretch is silted up with 2 meter thick sediment; Bed height of these stretch is more than 2m than Amta channel. Desiltation will improve water holding and carrying capacity and reduce flood frequency and damage; improve environmental flow; improve proportionate distribution of water to Mundeswari And Amta river and reduce stretch to Amta river specially during high discharge from upstream dam/ barrage.
II. Desiltation of other 41 drainage channels	42 Canal (211 Km.)	41 Canal (195.15 Km.)	Drainage channels are silted up due to inadequate maintenance and uncontrolled human activity in last 5-6 decade; improve water holding and carrying capacity and flood discharge; improve and maintain environmental flow;
III. Armouring of Damodar Right Dwarf embankment to act as Broad Crested Weir to allow controlled spilling of flood water	Broad Crested Weir- 23 Km.	19.25 Km.	Benefit of armoring technology/ model is already tested in Bakpota area; Stretches are selected where there is precedence of embankment breaching or weaker portion of embankment; eliminate or reduce bank erosion and strengthen embankment; help in control spilling without causing/ minimizing structural damage;

Sub-component/ Investment activity	Initially Selected	Final Selected	Reason of Selection
	Concrete Road over embankment - 23 Km.	15.89 Km.	Improve road accessibility in embankment stretch; strengthen embankment; generated C&D waste from demolition activities proposed under other project activities can be reutilised as back filling material for road concretization work;
IV. Improving Damodar Protected Left Embankment by providing adequate free board to withstand flood through construction of flood walls at identified locations	45 Km.	40.93 Km.	Weaker section of embankment is selected for flood wall with sheet pile work; Significantly reduce any chances of breaching of left embankment and improve security to valuable public/ private and community asset located left side of Damodar River; Protech embankment from bottom scouting;
V. Improving Upper Rampur & Hurhura Channels by providing adequate freeboard through provision of flood wall	41 Km.	31 Km.	
VI. Strengthening of countryside existing earthen embankments to its design section	52.03 Km.	58.93 Km.	Weaker section of embankment is selected for earthen strengthening; Concrete toe wall/ bullah piling is proposed in country side in case of presence of pond on Embankment toe line; Portion of stretch, where reasonably strong basement of concrete structure is present on country side is avoided to the possible extent considering its property to act similar to Flood wall;
VII. Protection / River training works	51.95 Km.	33.83 Km.	Stretch is selected judiciously- any stretch where desilting/ sectioning/ flood wall with sheet piling is proposed is not considered for protection work; Reduce bottom scouting effect and protect embankment; Reduce soil erosion and downstream sediment transportation;
VIII. Remodelling & Reconstruction of sluices at the outfalls of drainage	Remodelling- 122 nos	63 Nos.	Only eroded and critically derelict structures are selected for remodeling/ reconstruction; Improved management of flood discharge; Selected number will reduce water loss/ seepage
channels	Reconstruction- 12 Nos.	19 Nos.	loss significantly; this will help in recharging ground water as well;
	New-2	1 Nos.	

5.3 **Technical Alternatives**

Technical alternatives were considered for selective project activities. After considering all feasible technical options, most suitable options were selected for implementation. Project activity wise alternate technical options and finally selected most preferred option with benefit is tabulated below:

ible 64: Technical Alternative				
Sub-component/ Investment activity	Option 1	Option 2	Selected Option	Reason of Selection
B. Modernization of Irrigation Infrastructure				
B.1- Main and Distribution Canal (L1, L2 & L3) Modernization				
II. Slope stabilization of critically affected reaches by PCC Block lining	Lining with cast in situ concrete panels	Lining with precast concrete slabs	Lining with precast concrete slabs	 Precast walls are energy efficient due to a high thermal mass that enables materials to absorb and store temperatures at a more constant rate. Onsite impacts are minimal; This helps reduce the space needed on a job site; Less environmental impact on soil and agricultural land; Very little maintenance is needed over its life span
B.2- Minor Canal (L4) and Chak Infrastructure				
Modernization				
IV. Construction of gates/ shutters at uncontrolled existing outlets	Structure with M.S Gate and lifting arrangement	Structure with wooden Fall Board shutter	Structure with M.S Gate and lifting arrangement	Minimum maintenance requirement and easy to repair; life time is more than wooden fall board; preserve precious and scared natural resource wood;
C. Flood Management				
I. Desiltation of Mundeswari river from Beguahana to further down stream	Wet desiltation	Dry desiltation	Dry desiltation	Selected portion of Mundeswari river remain dry most of the years; Sediment transportation in downstream water will be minimum; Less water pollution hence minimum impact on aquatic flora and fauna; Dewatering related impact will be minimum; Minimum impact on benthic species
II. Desiltation of other 41 drainage channels	Wet desiltation	Dry desiltation	Dry desiltation	Drainage channels remain almost dry during non- monsoon period; Sediment transportation in downstream water will be minimum; less water pollution hence minimum impact on aquatic flora

IWD, Govt. of WB

Sub-component/ Investment activity	Option 1	Option 2	Selected Option	Reason of Selection
				and fauna; Dewatering related impact will be minimum; Minimum impact on benthic species
III. Armouring of Damodar Right Dwarf embankment to act as Broad Crested Weir to allow controlled spilling of flood water				
IV. Improving Damodar Protected Left Embankment by providing adequate free board to withstand flood through construction of flood walls at identified locations	Flood wall with 1.5 meter free board	Sheet pile with a capping beam	Flood wall with sheet pile and capping beam	Reduce use of construction material like sand, stone chips, cement due to sheet piling with capping beam technology; less land requirement for sheet piling; sheet pile has almost no erosion
V. Improving Upper Rampur & Hurhura Channels by providing adequate freeboard through provision of flood wall	Flood wall with 1.5 meter free board	Sheet pile with a capping beam	Flood wall with sheet pile and capping beam	property and easy to maintain; low maintenance cost; displacement of less number of private/ community and other structure located on river site of embankment
VI. Strengthening of countryside existing earthen embankments to its design section	Concrete toe wall with earth filling at 3:1 slope	Bullah piling with earth filling at 2:1 slope	Pond side bullah piling where Govt. land is available and Concrete toe wall where land is constraint	Eliminate additional land requirement with proposed concrete toe wall/ bullah piling;
VII. Protection / River training works	Boulder pitching over geo filter and toe protection with boulders/ HDPE bags	Brick bag filter	Boulder pitching over geo filter and toe protection with boulders/ HDPE bags	Geo-bag is environmentally friendly; Boulder is much more strengthen than brick hence no erosion property like brick;
VIII. Remodelling & Reconstruction of sluices at the outfalls of drainage channels	Complete demolition and reconstruction	Renovation	Renovation as well as reconstruction	Complete demolition and reconstruction will generated huge quantum of demolition waste whereas renovation will generate less waste; Low requirement of quarry material like sand/ stone chips and cement and reinforced material

5.4 Post Implementation Benefit

Table 65: Alternative by Project Activity

Table 65: Alternative by Project Activity		
Sub-component/ Investment	No Project Scenario	With Project Scenario
activity	1	
A. Irrigation Management		
A.1- Establishment of MIS and	Poor management due to no information;	Information available to help in planning water distribution,
Performance Monitoring	Difficult in planning.	planning, comparison, assessment
A.2- Improving Service Delivery	Dependency on man force;	Centralized Dissemination of information on water scheduling;
	High operating expenditure;	Real time analysis of water availability and distribution system;
	No prior knowledge on water availability and distribution system;	Prior planning and efficient execution mechanism.
	Prior planning is difficult and its execution;	
	Wastage due to human errors and inefficiencies	
A.3- Aquifer Management		
I. Establish a groundwater	No information and less awareness on ground water status and	Regular observation of ground water status; help in planning for
monitoring system	quality; unscientific and abrupt use of ground water;	ground water preservation and augment induced recharge; raise
II. Ground water situation analysis		awareness among ground water users
A.4- Capacity Strengthening	Handling with limited capacity in conventional way	Improvement in skill and knowledge base;
		Better management capability.
B. Modernization of Irrigation		
Infrastructure		
B.1- Main and Distribution Canal	(L1, L2 & L3) Modernization	
I. Restoration of carrying capacity	Decreased carrying capacity of Main Canal	The canals will carry their designed discharge;
(Earth work for re-sectioning) of	Actual area that could be irrigated is less than the CCA.	
Main, Branch and Distributaries		Sufficient water is available at headwork i.e. at the barrage head and
canals	Present carrying capacity/ maximum possible discharge that can	this water will be conveyed and distributed with canal having
	be released is 217.54 cumec in Right Bank Main Canal at Head	increased carrying capacity;
	Carrying capacity with no project at RBMC middle is 124.00	
	cumec	The carrying capacity will increase and remain at 260 cumec in
		Right Bank Main Canal at Head;
	Carrying capacity with no project at LBMC tail is 102.84 cumec	
		Carrying capacity with project at LBMC middle will be 143.55
	Likewise carrying capacity with no project at RBMC middle is	cumec;
	31.19 cumec	
		Carrying capacity at LBMC tail will be 132.70 cumec;
	3,32,000 hectare (ha) of command area under Kharif irrigation in	

Sub-component/ Investment	No Project Scenario	With Project Scenario
activity	no-project scenario.	Carrying capacity with project at RBMC middle will be 58.64 cumec;
	41,037 ha is being irrigated in Rabi and Boro season.	Farmers will use surface water from canals and the quantum of
	This is likely to decrease year after year.	extraction from ground water will reduce that may threat environmental stability in future without the project;
	Farmers having land within the CCA are not getting their required water from Canals.	After the project, the area irrigated will increase to 3,76,000 ha in
	in semi-critical Blocks 17,012 hm of surface water is supplied for	Kharif season; 57,064 ha will be irrigated in Rabi and Boro season
	irrigation through canals in Rabi and Boro season;	Help in ground water recharge; Availability of irrigation water during Rabi & Boro season.
	Inadequacy of supply will further aggravate. Farmers are resorting to extract ground water to irrigate their	In semi critical blocks, 33,871 ham of water will be supplied through canal irrigation i.e. almost 100% increase to the no project
	crops and incur substantial expenditure on irrigation.	scenario.
	In no project scenario Ground Water Extraction is 168511 ham	This will increase recharge from canal component and ground water status will become better.
		Ground water extraction will reduce due to increased availability surface water thereby helping in restoration process of ground water in depleted areas.
		The scenario with project will be 94,206 ham ground water extraction (44% decrease) which will reduce cost being incurred in ground water irrigation thereby help in achieving national goal of doubling farmers' income.
		Total annual irrigation water supply from surface sources through DVC canal will increase from 1,52,377 ham to 255,285 ham, i.e., by around 68%
II. Slope stabilization of critically affected reaches by PCC Block	Required side slopes of canals will not be maintained; Carrying capacity will further reduce;	Risk of breaching of canal banks will reduce; Cross section of canal will be maintained; Reduce leakage and
lining	Actual irrigated area will reduce year after due to reducing canal carrying capacity of different canals.	irrigation water loss; reduce soil erosion and sediment transportation at downstream;

Sub-component/ Investment activity	No Project Scenario	With Project Scenario
III. Rehabilitation and upgradation of canal regulating structures IV. Providing controlled structures	Loss of irrigation water; Due to non-functioning of gates of regulating structures, water flows continuously in canals; This results in to a water regime favouring paddy cultivation and poses restriction for crop diversification. In no project scenario, required depth is not maintained for giving	Increased irrigation efficiency; Better management of irrigation supply system; Better regulation and control; improvement in ground water table due to increased recharge; increase on irrigated area specially during Rabi & Boro season and increase on crop productivity Required depth in tail reach of canal will be maintained;
(Duckbill weirs) to maintain required FSD	required water through outlets; Inequitable water distribution; Inefficient water management practice.	At outlets desired head for passing design discharge will be available; Improved irrigation supply specially at tail end farmers; Improvement in ground water table due to increased recharge; Increase on irrigated area specially during Rabi & Boro season and increase on crop productivity;
B.2- Minor Canal (L4) and Chak I	Infrastructure Modernization	
I. Restoration of carrying capacity (Earth work for re-sectioning) of	Decreased carrying capacity of LVL -4 Minor/ sub-minor Canal Actual area that could be irrigated is less than the CCA.	Minor/ sub-minor canals will carry their designed discharge.
other Minor/ Sub-minor (LVL 4)	41,037 ha is being irrigated in Rabi and Boro season. This is likely	Availability of irrigation water during Rabi & Boro season.
	to decrease year after year.	Help in recharging ground water and ground water status will become better.
	Farmers having land within the CCA are not getting their required water from Canals. in semi-critical Blocks 17,012 hm of surface water is supplied for irrigation through canals in Rabi and Boro season;	Ground water extraction will reduce due to increased availability surface water thereby helping in restoration process of ground water in depleted areas.
	Inadequacy of supply will further aggravate. Farmers are resorting to extract ground water to irrigate their crops and incur substantial expenditure on irrigation.	The scenario with project will be 94,206 ham ground water extraction (44% decrease) which will reduce cost being incurred in ground water irrigation thereby help in achieving national goal of doubling farmers' income.
	In no project scenario Ground Water Extraction is 168511 ham	Total annual irrigation water supply from surface sources through DVC canal will increase from 1,52,377 ham to 255,285 ham, i.e., by around 68%;
		Improved irrigation supply at field level; Help in maintain soil moisture of agricultural field; Increase on irrigated area specially during Rabi & Boro season and increase on crop productivity;

Sub-component/ Investment activity	No Project Scenario	With Project Scenario
II. Slope stabilization of critically affected reaches of Minor / Sub- minor (LVL 4) by PCC Block lining	Required side slopes of canals will not be maintained; Carrying capacity will further reduce; Actual irrigated area will reduce year after due to reducing canal carrying capacity of different canals.	Cross section of canal will be maintained; Design cross section of will be maintained; Reduce leakage and irrigation water loss; reduce soil erosion and sediment transportation at downstream;
III. Rehabilitation and upgradation of canal regulating structures of Minor / Sub-minors (L 4)	Loss of irrigation water; Due to non-functioning of gates of regulating structures, water flows continuously in canals; This results in to a water regime favouring paddy cultivation and poses restriction for crop diversification.	Increased irrigation efficiency; Better management of irrigation supply system; Better regulation and control; improvement in ground water table due to increased recharge; increase on irrigated area specially during Rabi & Boro season and increase on crop productivity; Increase in cultivated area and increase in crop productivity;
IV. Construction of gates/ shutters at uncontrolled existing outlets	Without gates, water flows through outlets to fields, whether it is required or not; Rotational water distribution will not be practiced.	Better control of available canal water; Ease in managing and distribution of available water for irrigation; Automation in canal operation; Increased irrigation efficiency;
V. Irrigation through installation of pressured supply	Poor water use efficiency; Lower water productivity; High conveyance loss; Reduced command coverage; Disproportionate water distribution keeping tail end dry / less water availability.	Conservation of irrigation water; Optimum utilization of water; Increase in Boro and Rabi area coverage; Facilitate cultivation of high value horticulture products; Improved water efficiency and productivity; Reduction in water logging;
VI. Construction of water retaining structure over minor channel (Banka, Khari, Behula & Gangur) to create storage for use in rabi crops	Non-availability of adequate surface irrigation; additional stretch of ground water table due to extraction for irrigation purpose; crop failure due to unavailability of adequate surface irrigation;	Availability of water for irrigation in Rabi and Boro season will be assured at semi-critical ground water blocks in the project area; Higher recharge of ground water and increase in ground water table in semi critical blocks; increase in Rabi & Boro acreage using surface irrigation;
	on and support in Horticulture, providing infrastructure of cultivatio ticulture	
1) Providing subsidy for area expansion and planting material to promote less water consuming fruits and vegetables	Cultivation of traditional variant of crop that may be more susceptible to pest & diseases; Comparatively less productivity; Low income of farmers from unit area of cultivation.	Increased productivity hence increased income of farmers; Less affected by environmental stress, insect pests and plant diseases
 2) Providing subsidy for construction of Shade-net house 3) Providing subsidy for infrastructure development for promotion of vermi compost, protected cultivation and post- harvest infrastructure 	Continuity in high use of synthetic fertilizer; Less scope for production of high value horticultural crops in unprotected and uncontrolled conditions; Comparatively less scope for post-harvest management (PHM) and value addition	Promotion and increased use of organic manure and hence reduced input cost and cost of production; Creating scope for off-season vegetable cultivation / growing high value crops in protected structures; Improved PHM, better market price realization and reduction in spoilage.
VIII. Agriculture Marketing - Agric	ulture Marketing Dept.	

Sub-component/ Investment activity	No Project Scenario	With Project Scenario
1) Construction of aggregation centre/ pack house for temporary/ intermediate storage of farm produces (1/ FPC)	Continuation of "as is" practice; Non-availability of store house/ common point for aggregation / segregation of agricultural / horticultural produces; Spoilage due to improper packaging resulting is loss of income. Limited access to market segment that required packed / product in hygienic form.	Improved facility for product collectivization and primary processing; Improved packaging and handing of produces in hygienic conditions; Better market price in comparison to unpacked produces.
2) Transport subsidy to each FPC for procurement of motorized van (4.5 lakh/ FPC)	High cost of transportation for agricultural produces; High transit time increase grater spoilage of perishable items; Non-availability of vehicle on time of need;	Reduced transportation cost with bulk transportation to a specific market point; Reduced transit time as management will be under the control of FPC; Less spoilage of commodities, hence less financial loss.
IX. Promotion of cage based piscic	ulture in the main and branches of irrigation canals.	
 Providing 8 no. cages with appurtenant to each SHG/ FPGs Providing fish seed, fish feed etc. to SHG/ FPGs as one-time sustenance support 	Restricted pisciculture only at ponds; Less / no utilization of other sources which can fetch income to fishers.	Creating options for fisher community; Promoting captive fish farming hence increase income, production and productivity.
C. Flood Management		
I. Desiltation of Mundeswari river from Beguahana to further down stream	 Frequent flooding due to spill and inundation both from Amta Chanel and Mundeswari Channel of Damodar river system. The flood affected area in the current year, i.e. 2018 is 393.6 Sq. Km. and maximum during the past 18 years period (1999-2017) is 604 Sq. Km. Projected flood affected area in no project scenario to 1065.2 sq. km. in the year 2060. (An increase of 271 % to the affected area in year 2018 and 176 % to the maximum affected area during last 18 years) 	With completion of project, the inundation in lower Damodar areas due to flood will be almost reduced to zero from frequency of almost every year in Amta Channel to every 4 (four) years during low flood stage. In case of Mundeswari river the flooding will be almost reduced to zero from every 2.6 years to every 4 (four) year; Improvement in environmental flow; use of water for irrigation purpose; quick discharge of flood water; reduce stretch on embankment hence less incidence of embankment breaching; Enhance security to crop, property, human and animal life;
II. Desiltation of other 41 drainage channels	Drainage congestion and subsequent inundation of crop lands.	Drainage congestion cleared and no inundation and crop loss due to water logging; Improvement in environmental flow; quick discharge of flood water will solve prolonged water logging problem; reduce stretch on embankment hence less incidence of embankment breaching
III. Armouring of Damodar Right Dwarf embankment to act as	Un controlled spilling of flood water at the locations. Threat of over topping and breach exists	Controlled spilling. Flood will be well managed and damage will be minimized; reduce probability of embankment breaching; better

Sub-component/ Investment activity	No Project Scenario	With Project Scenario
Broad Crested Weir to allow		approach road throughout the embankment; reduce soil erosion and
controlled spilling of flood water		downstream sediment transportation;
IV. Improving Damodar Protected	High occurrence of flood as it has been;	Flood discharge will be routed in the river channel with increased
Left Embankment by providing	Continuation of high impact on life and livelihood;	carrying capacity due to freeboard etc;
adequate free board to withstand	High social and economic loss;	Flood walls will protect area from flood in the event of high/ intense
flood through construction of flood	Flood water entering to agricultural land at these locations.	precipitation;
walls at identified locations		Minimization in the occurrence of flood;
V. Improving Upper Rampur &	High occurrence of flood as it has been;	Minimization in breaching incidences;
Hurhura Channels by providing	Continuation of high impact on life and livelihood;	Less probability of flood occurrence and inundation; reduce soil
adequate freeboard through	High social and economic loss;	erosion and downstream sediment transportation; Enhance security
provision of flood wall	Embankment breaching	to crop, property, human and animal life;
		Scouting effect on embankment site will be reduced;
VI. Strengthening of countryside	Continuity in embankment breaching during flood;	Minimizing chances of embankment breaching;
existing earthen embankments to		Less probability of flood occurrence and inundation;
its design section	Soil erosion	Strengthen flood protecting embankment; Enhance security to crop,
		property, human and animal life;
VII. Protection / River training	Threat persists on the river banks	With project investment and taking of river training works,
works	River bank erosion is taking place	embankments will be protected, bank erosion risk is reduced;
		Scouting effect on embankment site will be reduced;
VIII. Remodelling &	Back flow takes place when rivers are in spate;	Drainage out fall is well managed;
Reconstruction of sluices at the	Non-functional damaged sluices are not able to give performance	Back water entering at confluence of drainage channels to rivers in
outfalls of drainage channels	for which they are constructed	no project state is minimized helping in reduction of flood risk; easy discharge of flood discharge; manage water logging problem

Chapter-6: Potential Environmental and Social Impacts and Mitigation

6.1 Introduction

Environmental Impact Assessment (EIA) is a process to forecast the future social and environmental conditions of the project area that might be expected to occur because of implementation of the sub-projects / activities. Amongst several techniques suggested for prediction of impacts due to various project activities spread throughout the project cycle, the present EIA study refers to a combination of "activities and impact evaluation checklist method".

6.2 Approach and Methodology

The basic approach is adopted for conducting the environmental impact study for the proposed project to assess the existing environmental scenario in and around the project area, components and activities of the project having potential environmental impacts, analyse the project proposals with respect to prevailing institutional and legislative setup of the Government of India (GoI), Govt. of West Bengal and World Bank Safeguard Policies on this subject.

The main approaches for the assessment covers:

- 1. Identification and analysis of positive and negative impacts, direct and indirect impacts, and short-term and long-term impacts likely to result from project intervention;
- 2. Identification of feasible and cost-effective mitigation measures to minimize negative impacts and enhance positive impacts by incorporating in the preliminary engineering design.
- 3. Exploration towards the opportunities for environmental enhancement;
- 4. Preparation of Environmental Management Plan for effective implementation of environmental mitigation measures at different stages of the project.

6.2.1 Criteria for Determining degree of Importance of Impacts

Many social and environment components cannot be reliably quantified due to inherent association of complex inter-relationships. Most impacts have been predicated qualitatively justifying its importance for the project point. Significance of impacts regulated by the degree of importance of impacts covering the areas is (i) Area of Impact, (ii) Duration, (iii) Intensity and (iv) Reversibility factors.

6.2.2 Environmental Screening

Screening exercises are carried out to delineate the potential environmental and social impacts due to the project components / activities and defining the scope for further analysis depending upon the significance and extent of the impacts. Screening of impacts is presently considered for pre-construction, construction & operation stages. The steps followed for screening are detailed below.

6.2.3 Categorization of Components

Categorization of components is necessary to assist in determining the environmental and social consequences with regards to their severity, significance and duration. It ultimately entails convenient approach for deciding appropriate mitigation measures or a long-term management intervention.

SN	Category	Criteria
1	Category 1 (C.1)	Components which have major social & environmental impacts require specific
		management plan and close monitoring of mitigation measures
2	Category 2 (C.2)	Components which have moderate social and environmental impacts, which can be
		mitigated with certain precautionary measures.
3	Category 3 (C.3)	Components which have "negligible" or 'no' social & environmental impacts and
		does not require any mitigation measures.

Table 66: Categorization Criteria

6.2.4 Categorisation of Project Aspects

Based on the social and environment parameters, taking all components and activities in to account, the project aspects are categorised in the following manner. Project component and activity wise categorisation is presented in the below table.

SN	SN Category 1 (High) SN		SN	Category 2 (Medium)		Category 3 (Low)		
1	De-siltation	of	1	Irrigation Modernisation Activities	1	Establishment of MIS and		
	Mundeswari Rive	er				Performance Monitoring		
2	Desiltation of	41	2	Flood Management Activities excluding	2	Improving Service Delivery		
	drainage canals			Desiltation of Mundeswari river and 41				
				drainage canals				
			3	Agricultural Infrastructure	3	Aquifer Management		
	4		4	Promotion of farm Activities like crop		Capacity Strengthening		
				diversification.		·		
			5	Cage Culture				

Table 67: Categorization of Project Activities based on Impact Category

Table 68: Categorization of Project Planned Activities

Project	Sub-component/ Investment activity	C.1	C.2	C.3
Component				
A. Irrigation	A.1- Establishment of MIS and Performance Monitoring			\checkmark
Management	A.2- Improving Service Delivery			\checkmark
	A.3- Aquifer Management			
	I. Establish a groundwater monitoring system			\checkmark
	II. Ground water situation analysis			\checkmark
	III. Identification of opportunities for groundwater recharge			\checkmark
	A.4- Capacity Strengthening			\checkmark
В.	B.1- Main and Distribution Canal (L1, L2 & L3) Modernization			
Modernization	I. Restoration of carrying capacity (Earth work for re-sectioning) of			
of Irrigation	Main, Branch and Distributaries canals			
Infrastructure	II. Slope stabilization of critically affected reaches by PCC Block lining		\checkmark	
	III. Rehabilitation and upgradation of canal regulating structures		\checkmark	
	IV. Providing controlled structures (Duckbill weirs) to maintain required FSD		\checkmark	
	B.2- Minor Canal (L4) and Chak Infrastructure Modernization			
	I. Restoration of carrying capacity (Earth work for re-sectioning) of other Minor/ Sub-minor (LVL 4)		\checkmark	
	II. Slope stabilization of critically affected reaches of Minor / Sub- minor (LVL 4) by PCC Block lining		\checkmark	
	III. Rehabilitation and upgradation of canal regulating structures of Minor / Sub-minors (L 4)		\checkmark	
	IV. Construction of gates/ shutters at uncontrolled existing outlets		\checkmark	
	V. Irrigation through installation of pressured supply		\checkmark	
	VI. Construction of water retaining structure over minor canals (Banka, Khari, Behula & Gangur) to create storage for use in rabi crops		\checkmark	

Project	Sub-component/ Investment activity	C.1	C.2	C.3					
Component									
	VII. Demonstration for diversification and support in Horticulture, providing infrastructure of cultivation and construction of low cost storage structure - Department of Food Processing Industries and Horticulture								
	1) Providing subsidy for area expansion and planting material to promote less water consuming fruits and vegetables		\checkmark						
	2) Providing subsidy for construction of Shade-net house		\checkmark						
	3) Providing subsidy for infrastructure development for promotion of vermi compost, protected cultivation and post-harvest infrastructure		\checkmark						
	VIII. Agriculture Marketing - Agriculture Marketing Dept.								
	1) Construction of aggregation centre/ pack house for temporary/ intermediate storage of farm produces (1/ FPC)		\checkmark						
	2) Transport subsidy to each FPC for procurement of motorized van (4.5 lakh/ FPC)		\checkmark						
	IX. Promotion of cage based pisciculture in the main and branches of irrigation canals								
	1) Providing 8 no. cages with appurtenant to each SHG/ FPGs		\checkmark						
	2) Providing fish seed, fish feed etc. to SHG/ FPGs as one-time sustenance support		\checkmark						
C. Flood Management	I. Desiltation of Mundeswari river from Beguahana to further down stream	\checkmark							
	II. Desiltation of other smaller rivers and drainage channels (41 nos.)	\checkmark							
	III. Armouring of Damodar Right Dwarf embankment to act as Broad Crested Weir to allow controlled spilling of flood water		\checkmark						
	IV. Improving Damodar Protected Left Embankment by providing adequate free board to withstand flood through construction of flood walls at identified locations		\checkmark						
	V. Improving Upper Rampur & Hurhura Channels by providing adequate freeboard through provision of flood wall		\checkmark						
	VI. Strengthening of countryside existing earthen embankments to its design section		\checkmark						
	VII. Protection / River training works		\checkmark						
	VIII. Remodelling & Reconstruction of sluices at the outfalls of drainage channels		\checkmark						

6.3 Screening of Environmental & Social Impacts

An essential step in environmental & social impact assessment is to identify all potential environmental and social impacts and examine critically to find out the major impacts (both beneficial and adverse), which are then analysed in detail. Based on description of present environmental settings of the project area and the proposed project components and activities, a scientific evaluation on various impacts that are likely to influence the environment is presented in this chapter. To overcome the various environmental problems, possible mitigation measures have been suggested in the Environment and Social Management Plan.

In the present study, likely impact and its extent on various environmental and social parameters were studied by assessing the baseline environmental status of the area and estimations were made as how this will change with commencement of project activity. The mitigation measures have been worked out with a view to bring down the levels of impacts within limits. In each of the areas of impact, measures have to be taken to mitigate adverse impacts and where these are beneficial in nature such impacts are to be enhanced. The potential environmental impacts due to the project has been studied for different stages of the project, i.e., design and pre-construction stage, construction stage and operation stage.

Activities	Purpose	Anticipated	Impact	Remarks /
		Impacts	Category	Significance
		ruction Phase		
		Impact on livelihood; Temporary / Permanent relocation of people / households; Change in landscape	Negative (C.2) Negative (C.2)	Long term impact on permanently relocated families; Management plan to be used Felling of 788 trees outside forest area
	strengthening;	microclimatic conditions		Impact would be direct, long term and irreversible in nature; Adherence to Management Plan
Disruption or demolition of Social infrastructure such as temple, cremation structure, public utilities	For constructional activities such as (1) flood wall and (2) embankment strengthening;	Impact on religious and cultural rights of people; Disruption in availability of public utilities	Negative (C.2)	Direct, short term impact High severity Reversible Impacts Adoption of management plan Moderate social impacts
		ction Phase		
Establishing Construction Workers Camps	Housing labour force of contractor	wood; Safety and Security of women workers; Hygiene and health of workers Waste generation and its open disposal Non-Acceptance of host population	(C.2)	Direct, short term impact Low severity Reversible impacts Adoption of management principles Moderate social impacts
Desiltation of river bed	Desiltation of river bed up to design section for flood management	Air and Water pollution from desilted materials	Negative (C.1)	Direct and short-term impact Medium to high severity Adoption of mitigation measure to minimize impact
Operation of Heavy Machinery	For desiltation operation For flood wall construction Strengthening embankment For transportation	Air pollution Noise pollution Possible spillage of oil	Negative (C.2)	Direct and short-term impact Low severity

Table 69: Screening of Environmental and Social Impact

Activities	Purpose	Anticipated Impacts	Impact Category	Remarks / Significance		
				Adoption of mitigation measure to minimize impact		
	Transport of Construction materials to site of work; Haulage of machinery	Increased Traffic Air pollution, Noise pollution Exposure of local people	Negative (C.2)	Direct, short term impact Adherence to mitigation measures		
Material Handling and Storage	Stacking of different construction materials Sheds for equipment & construction materials	Soil pollution Water pollution Exposure of workers	Negative (C.2)	Direct and short-term impact Insignificant impact for the locality Adoption of mitigation measures		
Running of Batching Plants	Concrete mix for construction works	Air Pollution Noise level Soil pollution	Negative (C.2)	Direct & short-term impact Low severity Adoption of mitigation measure		
Generation of construction and demolition waste	Demolition of existing regulating structures; Rehabilitation / reconstruction of new structures; Alignment and lining of canals; Strengthening of embankments	degradation Pollution of water	Negative (C.2)	Direct & short-term impact Low severity Adoption of mitigation measure		

Note: Screening checklist (as proposed in ESMF) of each project location where C-1 and C-2 category activities are proposed under Flood Management components are presented in Annexure -9.

Table 70: Impact Areas Within Project Cycle

Natural Environment	Biological Environment	Pollution Social Environme		
 Changes in land use pattern Landscape degradation & soil erosion 	 Flora and Fauna (including aquatic fauna) Loss of Green Cover (Tree Felling) Environmental and Social Safeguard measures 	 Air Pollution due to construction and desiltation activities Noise Pollution (machineries) Water Pollution (Surface Water) Soil pollution (Including Sediment transport in river water) Pollution resulting from construction and demolition wastes 	encroachers / squatters 2. Temporary labour Camps	

In the above impact evaluation process, the severity of impacts is assigned to each activity on a most rational basis and are denoted by C.1, C.2 & C.3 corresponding to serious impacts, moderate impacts and no impacts / negligible impacts respectively.

Though, the project will not involve in acquisition of private land, eviction of encroachers and squatters from the current location will impact on their livelihoods. Secondly, the embankments and its nearby surrounding which are identified as the working zone are having a number of utility structures, cultural properties and vegetation which are anticipated to be affected due to construction works (strengthening of embankment). Disruption or demolition of social infrastructure such as temple, cremation structure and public utilities may be required due to execution of such activities. Looking at the expected impact, this is rated as C.2 for which detail management and mitigation plan is prepared under RAP.

Desiltation of river bed of Mundeswari and 41 drainage channels is an important activity under the project. It will generate significant amount of sand, silt, clay and sediment which need to be utilized appropriately and/or disposed-off scientifically. Since huge quantity of desilted materials will be generated because of this activity and its stocking and disposal will remain a challenge, this activity is considered as C.1. A detail management plan is suggested to ensure that desilted materials will not have adverse impact on the environment.

Remaining activities, based on the assessed impacts are either 'C.2' or 'C.3' category which is common attributes of the implementation / construction phase of the project. All 'C.2' category impacts i.e. moderate impacts will be addressed through Mitigation Measures.

6.4 Avoidance Principles

Avoidance (Non-Permissible Activities)

The project will not support following activities which may have severe, irreversible, long-term, adverse environmental impacts.

List of Non-permissible Activities / Project Financing Limitations

- 1. Any activity located within a notified Eco Sensitive Zone (ESZ) and is prohibited from being implemented within an ESZ;
- 2. Any activity that converts or leads to conversion and/or degradation of significant areas of critical natural habitats (areas officially protected) and/or other natural habitats (including wetlands of significance) and designated forest areas;
- 3. Any activity that promotes or supports pesticides that are banned by the Government of India⁵;
- 4. Any activity that promote or support pesticides that are in Classes Ia, Ib and II of the WHO classified pesticides by hazard⁶;
- 5. Any activity that involves construction within 100 meters from an archeological site/monument.
- 6. Any activity that involves use of Asbestos Containing Materials (e.g., AC pipes for irrigation, AC sheets for roof);
- 7. Any activity that violates the provisions of applicable National and State laws;
- 8. Construction of any new irrigation reservoir dam;
- 9. Construction of new canals, new branch canals and new offtake structures;
- 10. Acquisition of private land on permanent basis

6.5 Impacts and Mitigations

6.5.1 Impacts During Design & Pre-Constructional Phase:

6.5.1.1 Impact on Topography & Land Use

The proposed project includes irrigation modernization, under which 2632.49 Km of main and branch canal will be restored. The slope stabilization with PCC block lining will be done in 458.95 Km of critically affected reaches canal systems which includes branch canals, distributaries, minor and subminor canals. The canal regulating structures will be rehabilitated / upgraded (1515 Nos.). To control and manage flood, project proposes desiltation of Mundeswari river for a length of 19.24 Km and upstream channel of Damodar (undivided, 430.0 Mtr.). De-siltation will also be taken up in other 41 drainage channels flowing in flood plain areas of Howrah & Hooghly district. Apart from de-siltation of Mundeswari river and 41 drainage channel, re-sectioning of canal system, flood wall construction, and armoring Damodar Right embankment, river training works will also be taken up by the project in Damodar and Mundeswari river, Hurhura and Rampur *khal*.

 ⁵ For list of pesticides banned in India, refer to: <u>http://cibrc.nic.in/ibr2012.doc</u>
 ⁶ For list of pesticides in WHO classes Ia, Ib and II, refer to:

http://www.who.int/ipcs/publications/pesticides_hazard_2009.pdf

Though, framed activities under irrigation modernization and flood management are limited to the existing irrigation and river systems, topography and land use change is expected due to such activities. Topographical and land use change will be permanent on the embankments as Govt. land available on both side of embankment will be used for such activities. The project will also involve clearance of government land (no additional land acquisition is proposed) which would be used for embankment strengthening and for other project uses like stocking of materials, machineries etc.

Mitigation Measures:

- 1. The alignment has been restricted to the minimum to avoid widespread impacts;
- 2. Tree felling in non-forest area will attract the provision of West Bengal Trees (Protection and Conservation in Non-Forest Areas) Act, 2006 and Rules, 2007 and accordingly prior permission for tree felling will be obtained from District Forest Officer;
- 3. Compensatory afforestation will be done in the ratio of $1:5^7$ in and around the embankment and available places;
- 4. All the affected household/ people will be compensated for the loss as per GITANJALI scheme of Govt. of West Bengal and RAP of the project before commencement of Construction works;
- 5. The construction and demolition materials will be reused to the possible extent and balance surplus material will be carefully disposed-off in dumping area.

Residual Impact:

The residual negative impact will be loss of mature trees and associated impact on resident faunal species.

6.5.1.2 Impact on People due to Eviction from Properties

Although the project does not require acquisition of private land, habitation has been recorded in and around the work zones where 1) Flood wall with sheet piling and 2) Embankment strengthening work has been proposed. As per the baseline survey, the identified work zones consist of encroachers / squatters, presence of CPR, public utilities. Even though the proposed project is within the existing river and canal systems, the project envisages eviction from various commercial and residential structures and displacement of Non-titleholders (NTH) either temporarily or on permanent basis. Altogether 2637 private structures, apart from other utilities and cultural properties (temple / Pandals) are likely to be affected due to the project activities. Only 19 ST household will directly be affected due to proposed eviction of encroachers / squatters. These impacts have been described in details under Resettlement Action Plan. Location of each structure anticipated to be impacted is plotted in map and given in Annexure-11.

Table 71: Private Structure to be affected (in nos.) due to Flood wall and Embankment strengthening Private Structure Damodar Left Hurhura Left Upper Rampur Damodar Total							
Private Structure to be affected (in nos.)	Damodar Left	Hurnura Left	Upper Rampur Left	Damodar Right	Total		
Residential	495	231	100	250	1076		
House Cum Shop	49	9	14	6	78		
Boundary Wall	29	2	4	26	61		
Toilets	94	12	14	38	158		
Cattle Shed	191	62	29	46	328		
Business Shop	443	65	122	65	695		
Sheds	85	29	24	31	169		
Private Bedi	5	2	1	4	12		
Other	29	6	7	18	60		
Total	1420	418	315	484	2637		

11 71 0 .

Note: BEDI refers to cemented / non-cemented platforms used for individual / community purposes / socio-cultural use.

⁷ Source: Compulsory plantation of trees. 7. (1)- West Bengal Trees (Protection and Conservation in Non-Forest Areas) Act, 2006 and Rules, 2007

Project Affected Population

The project is likely to affect 7270 persons in 2253 households, i.e., average of 3.23 persons per affected family. About 57.76 percent of the likely to be affected persons are male and remaining 42.24 percent are female. Age group wise distribution of affected population reflects that of the total male, 71.52 percent male are in the age group of 18-60 years, followed by 13.36 percent in 60+ age group and 11.98 percent are in 6-18 years age group. In case of female, highest percentage of are in 18-60 years age group (71.48 percent) followed by 14.85 percent in 6-18 years age group and 8.69 percent in 60+ age group. Distribution of Households by Age and Sex is presented in the below table.

Age Group	Male		Female	•	Total		
	No. of Persons		No. of Persons		No. of Persons		
< 6 Years	132	46.32	153	53.68	285	100	
>=6 & <18 Years	503	52.45	456	47.55	959	100	
>=18 & <60 Years	3003	57.77	2195	42.23	5198	100	
>= 60 Years	561	67.75	267	32.25	828	100	
Total	4199	57.76	3071	42.24	7270	100	

Table 72: Project Affected Persons by Age and Sex

Mitigation Measures:

- 1. No private land will be acquired for the project purpose but its temporary utilization may be required for stocking / placing machineries and related activities. In such cases, consent of the concerned farmer is mandatory;
- 2. Early identification of affected persons for compensation and advance planning to Compensate the Losses;
- 3. All the affected people will be compensated for the loss as per the State Government Norm before the commencement of construction works;
- 4. Entitlement against loss of property will be decided by the collector and district magistrate of the project district;
- 5. Payment to each PAF / PAP will be made as per the decided package (GITANJALI Scheme);
- 6. For crop loss due to temporary use of land for project purpose, crop-based compensation will be provided to the farmer along with rental value of the land for the period of use;
- 7. Other Benefits/ Entitlements as decided by the Government would be awarded to the PAFs / PAPs. (refer RAP for details).

Residual Impact:

Loss of public, private, commercial, community property is unavoidable where flood wall with sheet piling and embankment strengthening work is proposed. There may be change in livelihood pattern during and after project implementation as few people will lose their commercial shop. In-house commercial activities will also be impacted due to proposed eviction. However, residual impact will be temporary and minimum, and reversible with compensation. Evection process will cause inconvenience to all effected household/ people. There will be temporary road congestion and increase in traffic in village road during demolition of existing structure. Air pollution, noise pollution and vibration will be other aspects due to demolition work and movement of vehicle and machineries.

6.5.1.3 Impact on Pond

Baseline study reflects that there are 112 no. of ponds located on country side embankment toe line where country side embankment strengthening work is prposed. All these ponds are either private or community pond used for domestic purpose. Average size of ponds varies between 6 - 20 katha (4320 to 14400 Sq. ft.). These ponds sections are vulnerable to breach due to weakness. However, water spread area of any pond will not be reduced due to proposed embankment strengthening work. Bullah piling work in pond section is proposed only to strengthen section of embankment. Pond may be dewatered

because of bullah pilling work. During execution of this activity, there may be soil deposition on pond which may reduce water retaining capacity.

Mitigation Measures

- 1. Pond side Bullah piling is proposed for each pond located on countryside embankment toe line to strengthen embankment.
- 2. Project shall consult with pond owner / local community / gram panchayat (in case of community pond) well before initiation of bullah piling work;
- 3. Owner shall be informed at least before 15 days from initiation of piling work to allow them to catch out fishes;
- 4. Bullah piling work will be carried out only during non-monsoon period when water level is relatively less;
- 5. Dewatering shall be done by the contractor;
- 6. Water should not be drained out to nearby habitation / dwelling / agricultural field with standing crops (if the crop does not require additional water) and other structures that have socio-cultural importance for the people. Water may be drained out to river / canal or can be stored in other suitable place for further use in agricultural or domestic purposes.
- 7. All deposited soil material will be excavated immediately after bullah piling work;

Residual Impacts

The residual negative impact is expected to be negligible as most impacts are limited to the construction phase and can be mitigated.

6.5.1.4 Impact on Utilities & Infrastructural Facilities

The baseline study has revealed that utility services such as irrigation supply, electricity supply line, school and Anganwadi centres are located in the vicinity of the embankment. These infrastructures and utilities will need to be relocated from their present position due to the proposed alignment. Such type of impacts due to the project is inevitable. On the embankment / river bank, there is road network (motorable) connecting different habitations. Construction of flood protection work, realignment of the embankment and its armoring will intersect these facilities and utilities for certain period of time, i.e., during construction stage. In addition to the above features, 31 number of temples, 3 crematoria, 46 bedi and other structures will be affected due to the project.

Utilities / Facilities to be impacted	Number	Impact
School (< 25 % Impact)	1	Portion of the building/ boundary wall likely to be
Anganwari (< 25 % Impact)	1	affected
Club (< 25 % Impact)	19	
Office of Political Parties (< 25 % Impact)	4	
Temple (< 25 % Impact)	31	
Bedi (< 25 % Impact)	46	Structure may be affected
Burning Ghat (< 25 % Impact)	3	Few areas will be covered by embankment strengthening
		work
Bus Stop	4	Shed may be affected
Bridge	6	Not expected to be affected
Transformer	9	Will require relocation
Tube well	12	Property loss
Electric Pole/EP	396	Will require relocation
Light Post	1	Will require relocation
RLI (Pump house)	9	Will require relocation
Pond	112	Impact is limited only during pond side bullah piling

Table 73: Utilities / Facilities to be impacted due to flood wall and embankment strengthening work

Note: BEDI refers to cemented / non-cemented platforms used for individual / community purposes / socio-cultural use.

Mitigation Measures:

- 1. Shifting and relocating utilities like electric poles, water supply system to a safe place before the commencement of the construction / strengthening work. Concerned department will be consulted before hand for this purpose and the project will bear all the cost involved in shifting / relocating these utilities / infrastructures;
- 2. The scheduling of the construction works will be shared with the line department (irrigation supply, electricity, Road & transport) for ensuring uninterrupted services during construction;
- 3. The community structures, affected in the process, will be duly compensated for reconstruction / rehabilitation.

Residual Impact:

The residual impact will be inconvenience to the local community due to shifting of utilities/facilities from their existing locations (for example, increased commuting distance).

6.5.1.5 Impact on Non-Forest Trees

The baseline has identified a number of trees on the river bank / embankment. These trees have been planted either by the local people residing in the area or by the government (irrigation / forest dept.). However, trees will be impacted only due to flood wall with sheet piling, embankment strengthening and embankment armoring work proposed in left embankment of Damodar, Hurhura, Upper Rampur, and right embankment of Damodar. Tree felling is not anticipated due to any other activities like river/ canal desiltation, PCC block lining, Rehabilitation and upgradation of canal regulating structures and etc. activities proposed under WBMIFMP project. As per the estimate, about 788 trees will be affected and required to be uprooted. This anticipated impact would be long term and irreversible. The Major impacts associated with loss of vegetation are landscape degradation, disturbance to Fauna living on trees and change in micro climate. The baseline study indicates that there is no threatened species of tree found in the project area. However, *Ficus religiosa (Peepal*) which is not evaluated by IUCN but is holy tree in India is found in the project area. Different tree species observed during enumeration of the plant wealth. Tree proposed to be removed during construction of flood wall and embankment strengthening are as followed:

Embankment	Country Side		River Side			G.	
	$GBH \ge 50 \le$	GBH > 80	Total	$GBH \ge 50 \le$	GBH > 80	Total	Total
	80 cm	cm		80 cm	cm		
Damodar Left Embankment	76	51	127	92	47	139	266
Damodar Right Embankment	19	3	22	21	7	28	50
Hurhura Left Embankment	71	33	104	56	27	83	187
Upper Rampur Left	117	51	168	74	43	117	285
Embankment							
Total	283	138	421	243	124	367	788

Table 74: Embankment wise tree required to be removed

Mitigation Measures:

- 1. Permission of tree cutting will be obtained from the Forest Department before felling any tree;
- 2. All efforts will be made to preserve trees by restricting tree cutting within the working zone.
- 3. Special attention will be given for protecting large trees with higher canopy size and locally important trees that are having cultural importance for the local people; cutting of holy tree *Ficus religiosa (Peepal)* should be avoided to the possible extent. Local community shall be consulted and their view shall be considered before deciding felling of any holy tree.
- 4. Compensatory plantation will be carried out by the project in the ratio of 1:5 in and around the project area or based on the availability of land in consultation with the forest department;
- 5. Other than compensatory afforestation, avenue plantation, embankment plantation around the project location, plantation on waste dumps etc. are to be taken up.

- 6. Mixed plantation with locally grown species will be promoted in consultation with Forest Department and local community / Gram Panchayat;
- 7. Bamboo palisade will be provided around plantation area; after care measures for a period of thee year will be taken up

Residual Impact:

Loss of mature trees and associated impact on resident faunal species.

6.5.2 Impact on National Parks/Wildlife Sanctuary

The analysis of baseline study reflects that there is no ecological protected area such as national park, wildlife sanctuary, notified eco-sensitive area located within 3 km of project influence area of any category 1, 2 project activity, so any impact on such feature due to the project is not visualized. However, Ramnabagan WLS (at Bardhhaman -1) is located at a distance of 2.5 km. away from DVC canal and 3.7 km away from Damodar river. Only restoration of carrying capacity of canal, PCC block lining and renovation work of few irrigation structure is proposed in this area. Endangered species like Fishing Cat, Mongoose, Otter, Turtles, Jungle Cat, Jackel, Varanus and etc. are found in an around area of Mundeswari river, where river desiltation work is proposed. However, there is no migratory route situated in an around the project area.

Mitigation Measures:

- 1. Workers shall not perform any kind of hunting/ poaching of any such animals or birds/ migratory bird;
- 2. The contractor and its workers will be educated / sensitized on endangered/ vulnerable species and its protection measures;
- 3. Contractor shall inform local authority of WLS or Zoological Survey of India (ZSI) on observing any such animal;
- 4. Any kind of work proposed under WBMIFMP within 2 km. periphery of Ramnabagan WLS or desiltation of Mundeswari river shall be limited within 6 A.M 6 PM,
- 5. Silencer shall be provided with all noise generating machineries operating in this area;
- 6. Reducing the noise produced from a vibrating machine by vibration damping i.e. making a layer of damping material (rubber, neoprene, cork or plastic) beneath the machine;
- 7. Explosion or blasting operation shall not be performed within 2 Km. periphery of Ramnabagan WLS;

Residual Impact:

Any kind of residual impact on Ramnabagan WLS is not anticipated due to implementation of any project activities proposed within 3 km. influence area of Ramnabagan WLS. Project activities like resectioning, lining proposed in this area are limited within existing canal section.

6.5.3 Impacts During Construction Phase

Most of the anticipated adverse environmental impacts are related to construction works which are inevitable but are manageable through practices that are environment friendly. The negative environmental effects can be taken care of at an early stage through proper engineering design and through the contract during construction practices.

The construction works will involve are site clearance, desilting / re-sectioning, filling of earth materials, concreting, laying of bituminous mixtures, handling of hazardous materials like bitumen, diesel, etc., dumping of unusable debris materials, transportation of materials from production site to construction site, and other construction activities and associated works like mobilization of construction equipment, setting up of different construction plants, setting up of workforce camps, material storage etc. These activities have certain impacts of various magnitudes on different components of environment. As component wise work packages are not done at this stage, package

wise exact locations for establishing worker camps not been finalized for various project. Location of work package wise camp site will be determined during tendering stage considering various environmental and social factors proposed in camp site mitigation plan. Facilities in work camp shall be provided and mitigation measures to be followed in accordance with guidance provided in Table 87. The anticipated impacts due to all these activities have been discussed below:

6.5.3.1 Impact on Land Resources

Clearing, grubbing and excavation of the river bed within the extent of formation width of the proposed alignment are the primary activity to prepare the bed for foundation works and strengthening of embankments. The desiltation of Mundeswari river and other 41 drainage channel will lead into generation of huge quantum of desilted materials which would mainly sands, silt and sediments. All the suitable materials will be reused as fill materials, aggregates, embankment, etc. to minimize the disposable quantity. The unsuitable and unutilized excavated material will be disposed-off in a scientific manner.

Estimated quantity of excavated materials to be generated due to desiltation estimated to be 1,17,57,929 Cum. As per the disposal plan desilted material will be utilized for road construction works, building construction and filling of the low-lying areas. Current sand mine owners have expressed their interest to lift the desilted material (sand) for selling purpose.

Proposed Intervention	Length (in Km.)	Bed Width (in meter)	Depth (in meter)	Quantity of Desilted Material (in Cum)
Desiltation of Mundeswari River	19.24	150	2	71,13,763
Desiltation of upstream channel	0.43	150	2	3,53,930
in undivided Damodar				
Desiltation of Madaria Khal	12.9	100		35,96,509
Desiltation of Roner Khal	13.79	100		6,48,188
Desiltation of 4 nos. Drainage Khal	29.94	12		19,307
Desiltation of 7 nos. Drainage Khal	25.24	7		14,554
Desiltation of 28 nos. Drainage Khal	113.28	5		11,678
Total				1,17,57,929

Table 75: Intervention wise generation quantity of excavated material

Source: Feasibility Study report of WBMIFMP

Mitigation Measures:

- 1. Prepared and submit desiltation plan including disposal plan with action time chart and risk management plan prior to carrying out desiltation operations.
- 2. All cross bund/ ramp bund constructed across Mundeswari river shall be removed and entire work zone shall be levelled properly before monsoon to minimise soil and sediment transportation to downstream.
- 3. Sediment trapping system shall be adopted during desiltation work to arrest sediment release on downstream;
- 4. No stacking of desilted material on river bed or agricultural field during monsoon period;
- 5. Desilted material shall extensively be utilized in road construction and civil work proposed under this project;

Residual Impact:

It is estimated that 30% of the sediment will remain to be disposed by backfilling of low lying areas after 70% has been reused or sold for construction purposes.

6.5.3.2 Impact on Top Soil

The site clearance process will involve excavation and vegetation clearance. Site clearance activity will induce loss of top soil. Since vegetation clearance shall be confined to the minimum area required for construction works on the embankment, the area affected would be limited to the identified zones where embankment strengthening and flood wall construction is proposed. The activities associated with the site preparation and excavation plus movement of vehicles can disturb the surrounding land. There is chance of loss to top soil due to various activities such as temporary camp site, stockyards, workshops, and other ancillary sites.

Mitigation Measures:

- 1. The top soil will be preserved separately and will be reused for landscaping, grass turfing and site restoration work;
- 2. The top soil will be stripped to a specified depth of 6-8 inches and stored in stockpiles of height not exceeding 2 m. Piling of the top soil should be made away from water ways. The heap of the top soil will be covered with tarpaulin cover to minimize air pollution;
- 3. The stored topsoil will be spread back to maintain the soil physio-chemical and biological activity. The preserved top soil will be used for restoration of sites, in landscaping and avenue plantation;
- 4. The preserved top soil should be used for plantation as soon as possible to prevent loss of quality and quantity

Residual Impact:

The residual negative impact is expected to be negligible.

6.5.3.3 Soil Erosion:

The problem of soil erosion may arise due to restoration of carrying capacity of LVL-1, 2, 3 & 4 canal, desiltation of Mundeswari river and 41 nos. other drainage canal. Construction of cross bund over river/ canal for dewatering purpose during construction work/ ramp across Mundeswari river for transportation purpose may lead to soil and sediment transportation in downstream if not removed properly after completion of work. As per FSR, nine (9) primary, twelve (12) intermediate cross bundhs across Mundeswari and three (3) cross bunds across mouths of other out falling drainage channels will be constructed to facilitate desiltation work. To facilitate carriage of desilted materials from the point of desiltation, access road over river bed has been considered for a length of 25.50 Km., including ramps. The desiltation activities may aggravate the erosion problem in the area if not addressed properly. The earthen embankment may suffer with soil erosion problem if it is not properly compacted. The disilted area may also face the problem of sediment deposition due to erosion.

Mitigation Measures

- 1. The earthen embankments will be provided with chutes and drains, where ever required, to minimize soil erosion;
- 2. All cross bund/ ramp constructed for dewatering or transportation of vehicle/ machineries shall be removed immediate after completion of proposed work; all bund/ ramp shall be cleared and leveled properly before monsoon season to maintain natural water flow;
- 3. Stone pitching and retaining walls will be made at embankments in critical areas.
- 4. The slopes of the embankment will have Rip Raps, where ever required, as per design;

Residual Impact:

There will minimal soil and sediment transport to downstream river water which will lead to increased TDS and water pollution.

6.5.3.4 Soil Contamination

Contamination of soil during construction stage is primarily due to construction and allied activities. The sites where construction vehicles are parked and serviced are likely to be contaminated because of leakage or spillage of fuel and lubricants. Refuse (garbage and rubbish) generated from temporary labour camps can also contaminate the soil. Contamination of soil during construction might be a major long-term residual negative impact. Unwarranted disposal of construction spoil and debris will add to soil contamination. This contamination is likely to be carried over to water bodies in case of dumping being done near water body locations.

Mitigation Measures:

- 1. The provision for oil interception chamber for treating the waste water generated from vehicle washing, refilling and maintenance areas.
- 2. Fuel storage and refilling sites should be kept away from water sources / water bodies and water supply sources;
- 3. The petroleum products will be stored in containers / drums and should be kept in raised impervious platform;
- 4. All spoils shall be disposed-off and the site shall be maintained cleaned;
- 5. The movement of construction vehicles will be restricted to only designated route;
- 6. Designated storage site with proper sign board for oil, lubricants and similar produces.

Residual Impact:

With implementation of the waste management plan, the residual negative impact is expected to be negligible.

6.5.3.5 Impact on Water Resources

The baseline study indicates that the water table in most of the areas, excluding 19 blocks, falls under safe zones. There will be increased load on existing drinking water sources for consumption of workers. The water demands for the construction work will not pose any serious stress on the public water supply as water of the river / canal will be utilized for construction activities through lifting and storing mechanism. In semi-critical ground water level, measures will be taken to filter the surface water supply through RO/UV filter instruments to make it portable. However, there will be requirement for the use of supply / ground water for consumptive use in work places / sites. In addition to that, tube well will be installed in each camp site for withdrawal of water for consumption purpose.

Mitigation Measures

Use of public water supply sources for fetching water for consumptive will be a requirement and, in such cases, local people / GP should be intimated and consulted accordingly. However, any major impact on ground water table in the project area is not anticipated due to consumption use at the camp and working sites.

- 1. Water for construction and other related activities shall be met from existing river / canal/ pond by pumping to the possible extent; Use of ground water for construction purpose shall be avoided to the possible extent;
- 2. Additional tube well on requirement will be provided to each camp site for ground water extraction for drinking purpose.

Residual Impact:

The residual negative impact is expected to be negligible.

6.5.3.6 Impact on Water Quality

No permanent impact is anticipated on water quality due to the project. Construction, desiltation of Mundeswari river and other 41 drainage canal and resectioning of irrigation canal activity may temporarily deteriorate surface water quality near the alignment through increase in turbidity as well as spill of oil and grease. Waste water from the construction area charged with cement slurry, Grease and

oils etc. are likely to flow to the nearest water body causing contamination of water. The water contamination may be caused due to waste discharge from construction camps and labour camps. These short-term impacts will be mitigated with the adoption of following measures.

Mitigation Measures:

- 1. Desiltation of Mundeswari river and other 41 drainage canal and resectioning of irrigation canals operation will be carried out only during non-monsoon period;
- 2. The Contractor will take all precautionary measures to prevent the wastewater generated during construction works from entering into water bodies;
- 3. Generated waste and earth will be properly disposed-off so as to avoid its in-flow to the water source;
- 4. The camp sites, plant site, stockyards and servicing centres will be established sufficiently away from water sources (river stream, canal and nearest water bodies) and will be provided with proper drainage system to regulate water flow from such sites;
- 5. All water and liquid wastes arising from construction activities will be properly disposed-off and will not be discharged into river / canal / water bodies around the project area without treatment;
- 6. No construction materials / spoils will be stored along the water bodies and adequate provision will be made for preventing spillage of materials into these water bodies.
- 7. All construction vehicle parking location, fuels/lubricants storage sites, vehicles, machinery and equipment maintenance sites are located at least 100 m away from any water body. It should be ensured that spillage of fuels and lubricants do not contaminate the ground.
- 8. Collection and storage of oily wastes and its handing over to the authorized hazardous waste collector;
- 9. Deposit the excavated material only at the specified site without disturbing the natural drainage.
- 10. Water quality to be monitored periodically, at least once in three months

Residual Impact:

River water quality will temporarily deteriorate due to soil and sediment transport from desilted/ excavated river/ canal site (until the bed and surface material stabilizes) and due to mixing of oil and grease from construction equipment and vehicles.

6.5.3.7 Impact on Ambient Air Quality

Deterioration of air quality due to various construction activities along the project site is the most common impact. However, such impacts associated with construction activities are mainly localized and temporary in nature. Anticipated cause of air pollution during construction phase are because of desiltation of Mundeswari river and other 41 drainage canals and resectioning of irrigation canals, embankment strengthening, river training and other construction activities like disposal of wastes, construction spoils & debris, movement of vehicles and machineries, running of batching plant, mixing plant and dismantling of existing structures (sluice gates and other water regulating structures). These activities are expected to generate fugitive dusts which can be settle down quickly. The effect will be localized in nature but may have spread over effect on local habilitations that are close to the embankment. The construction activities may give rise temporary deterioration of air quality in the habitation areas near the proposed project sites and will have impact on human health.

Mitigation Measures:

- 1. Water will be sprayed frequently during construction phase, in earth handling sites, plant sites and other excavation areas for suppressing fugitive dust. Special attention will be given when working near settlement areas, educational institutions and health centers;
- 2. All possible precautionary measure to control dust nuisance at all the construction and allied sites where works are under progress;

- 3. The crushers and the batching plants will be located at least one km in the downwind direction from the nearest human settlement;
- 4. The equipment and machinery will be fitted with dust suppression devices, as appropriate;
- 5. All vehicles, equipment and machinery used for construction will be regularly maintained to ensure that pollution emission levels are below the prescribed CPCB standards;
- 6. Pollution Under Control (PUC) certificates will be mandatory for all vehicles / equipment / machinery to be used for the project works;
- 7. Transporting of loose earth, sand and other construction materials with tarpaulin cover during the construction stage;
- 8. Mandatory provision of Personal Protective Equipment (PPE) for workers at the mixing sites to reduce the chances of ill effect of emission;
- 9. Dust emission from stockpiles of excavated material will be controlled either by covering the stockpiled or by spraying water over it;
- 10. As soon as construction is over in a specific zone, all the unutilized and surplus earth will be will be removed from the site and disposed-off properly;
- 11. Periodical monitoring of fine Particulate Matters (PM10 and PM2.5) will be carried out.

Residual Impact:

The residual negative impact is expected to be negligible.

6.5.3.8 Impacts on Ambient Noise Level

The noise pollution generated due to different construction activities is a temporary affair. Each type of activity can generate different type and levels of noise that continue for a short period during the operations of those activities. Operation of heavy machineries; movement of heavy vehicles, stone crushing aggregate mixing activities, operation of DG Set, demolition of existing structure, bullah piling generates high noise increasing the ambient noise level in the surrounding. However most of the construction activities will be confined to the project area (inside the river / canal systems, embankment site) away from habitation area. There will be noise impacts on sensitive receptors like School & Hospital located within 100 meter radius from Flood wall with sheet piling, armouring of embankment, road construction on embankment, embankment strengthening and river desiltation site.

Embankment	Sensitive Receptor	Availability within 100 m radius from river/ Canal embankment					
		Left / Right	Distance (in Meter)	Lat	Long		
Mundeswari River	Nil						
Hurhura Left	Mostafapur Gandhi high School	Right	103.36 m	22.658481	87.90203		
Damodar Left & Right	High School	Left	32.65 m	22.665562	87.996938		
	Damodar Public Park	Left	54.03 m	22.723106	87.988942		
	Kansona park	Right	53.06 m	22.643879	87.984285		
	Bokpota Eco park	Right	5.0 m	22.723472	87.989380		
Upper Rampur	Pursuraha PHC	Right	10.28 m	22.825256	87.954478		
Madaria Khal	Purash high School	Right	81.92	22.681215	88.034816		
41 Drainage Canal	Nil						

Table 76: Avalability of School, Hospital within 100 meter periphery

Likely impact on noise pollution in the surrounding area will not be significant. However, workers working near the noise generating equipment and plants are likely to be exposed to high noise level. Noise generated due to various activities in the construction camps may affect health of the workers if they are continuously exposed to high noise level. For reasons of occupational safety, impact of noise should not exceed 140 dB(A) (peak acoustic pressure). Implementing proper mitigation measures will reduce noise pollution that will arise due to construction activities.

Mitigation Measures:

- 1. All plants and equipment used in construction shall strictly conform to the CPCB noise standards:
- 2. All noise generating equipment will be installed sufficiently away from settlement areas and sensitive receptors like school and hospital;
- 3. Any kind of demolition or other heavy noise generating activity will not be permitted within 100 meter radius of sensitive receptors/ silence area or zone (i.e. school/ college/ hospital) during active working hours (10 AM to 5 PM); work in sensitive receptors/ silence area shall preferably be carried out on weekend and holiday or between 6 A.M to 10 A.M and 5 PM to 9 PM of other weekdays.
- 4. Reducing the noise produced from a vibrating machine by vibration damping i.e. making a layer of damping material (rubber, neoprene, cork or plastic) beneath the machine.
- 5. All the construction sites within 100m periphery of the nearest habitation, noisy construction work such as crushing, concrete mixing will be stopped during the night time between 7.00 pm to 6.00 am.:
- 6. The stationary noise producing sources such as generator sets shall be provided with noise shields around them. The noise shields can either be a brick masonry structure or any other physical barrier which is effective in adequate attenuation of noise levels;
- 7. Vehicles and equipment used will be fitted with silencer/ noise barrier and maintained as per the regulation; Any noise generating machineries used within 100 m periphery of Hospital shall be provided with noise shields/ barrier and vibrating damper.
- 8. All the workers working very close to the noise generating machinery shall be provided earplugs to avoid any ill impacts on their health.
- 9. Noise levels to be monitored as per monitoring plan and if the noise level at any time found to be higher than immediate measure to reduce noise in that area will be ensured.

Residual Impact:

Periodic spikes in noise levels are expected from construction/ demolition/ desilting activity. However, these will be limited to the construction phase.

6.5.3.9 Impact on Ecological Resources

The significant faunal species in the project area include the Fishing Cat, Mongoose, Asian Small Clawed Otter, Fresh Water Turtles/Terrapins, Jungle Cat, Jackal, Monitor Lizard, etc., in addition to several species of birds including the White-eyed Pochard. There are also a few threatened fish species found in the Damodar river.

The flora species of significance include Eclipta alba (a medicinal plant) and Ficus religiosa (a culturally significant tree). About 788 large trees are identified to be uprooted for flood wall construction and embankment strengthening work. Many other small trees, shrubs, and aquatic plants (including weeds such as Water Hyacinth) located within the active work zone will be removed.

The project activities will lead to loss of vegetation and loss of or disturbance to the natural habitat. To mitigate such impacts, the following measures may be taken:

Mitigation Measures:

- 1. No tree felling will be allowed beyond the identified working zone; cutting of *Ficus religiosa* (*Peepal*) shall be avoided to the possible extent;
- 2. All the trees located in camp site, stockyards, disposal area and other allied sites will be preserved;
- 3. The construction and excavated materials will be staked at a safe distance from tree located in such areas to avoid any damage to the trees;

- 4. The Contractor will submit the record of trees located in such areas to the DPIU and should be verified by the DPMU. These trees will be inspected periodically to check any damage and appropriate corrective action will be taken to preserve the trees;
- 5. In case of felling of trees, prior permission from forest dept. shall be obtained and compensatory afforestation at 1:5 ratio shall be done;
- 6. No migration route is reported in the project area, so any impact on migratory route in not anticipated due to the project.
- 7. In case of finding of any fauna during construction, safeguard measures will be taken, i.e., (1) no harm to any fauna by the construction workers, (2) care by the construction vehicles to avoid accidents to fauna, (3) information to forest dept. in case of any encounter takes place with wild animals.
- 8. Vibration measures shall be performed before initiation of desiltation work at Mundeswari River to allow species to come out from their cave and migrate to surrounding places;
- 9. Weed clearing on Mundeswari river shall be restricted to active work zone, this will allow fauna species to migrate in nearby bushes;
- 10. Fishing cat which is State animal of West Bengal shall be protected from any kind of damage; occurrence of damage to any endangered, near threatened wild species shall be reported to Dept. of Biodiversity on regular basis;
- 11. Workers shall not perform hunting of such fauna species for eating or any kind of trading purpose;

Residual Impact:

Loss of mature trees and displacement of resident faunal species.

6.5.4 Impact on Fishers and Fishery Activity

Damodar river being seasonal in nature remains dry throughout the years except monsoon and few months during post-monsoon season. Fishing practice on Damodar river water has decreased drastically mainly due to non-availability of water. Fish catching activity on Damodar river is mainly confined during monsoon season. Consultation with fishery dept. has reviled no such noticeable fishing practice on Damodar river in present year. Eventually any kind of natural breeding point on damodar river within project area is recorded by Fishery dept. in recent years. However, there happens to be natural breeding point over Damodar river years ago. Pisciculture in this area is mainly limited to private/ community pond.

Initial 20 km stretch, starting from Buguahana point to Arunabera (up to which desiltation is proposed) of Mundeswari river remain dry throughout the year because of 2 meter high bed level than Amta channel. Mundeswari river gets flooded only after discharge more than 30,000 cusec. Even during field study in the month of September, 2018 (during monsoon) entire 20 km. stretch of Mundeswari river was remaining dry barring a few patches were shallow water level was observed.



Figure 30: View of Mundeswari River in the month of September, 2018



Figure 31: View of Mundeswari River near Markunda Village in the month of September, 2018

Fishing activity may be found in further downstream of Mundeswari river which is not proposed for any project activity. Commercial fishing activity is recorded on Rupnarayan river; confluence point of Mundeswari and Rupnarayan River is aerially about 36 km away from Arunabera area (up to which desiltation of Mundeswari is proposed).

However, project will be implemented only during non-monsoon season. Any kind of impact on fish catching is not anticipated due to proposed implementation of project activities proposed under WBMIFM project.

6.5.5 Impact on Environmental flow

The project intervention will enhance grater sharing of flood water between Mundeswari and Amta and hence will ensure better flow of flood water in Mundeswari. It is expected to increase the flow from 14.0 percent to 100.0 percent with a discharge of 503.03 m3/s. With increased flood discharge, percentage of sharing gets more balanced causing reduction in the occurrence of flood and return period.

Flood	Flood Discharge	Current Sharing (%)		Prospective Sharing (%)	
Frequency	(m3/s)	Mundeswari	Amta Channel	Mundeswari	Amta Channel
1	503.03	14.0	86.0	100.0	0.0
1.3	2152.36	33.4	67.6	75.6	24.4
2	3590.14	49.0	51.0	74.6	25.6
2.6	4631.00	57.8	42.2	74.0	26.0
3	4789.29	59.0	41.0	74.0	26.0
4	5590.57	59.6	40.4	74.0	26.0
5	6210.18	59.4	40.6	73.9	26.1

Table 77: Flood Discharge and Sharing

Source: Feasibility Study Report of WBMIFMP

Based on this, it can be concluded that while the water flow in Mundeswari is dependent upon the discharge from the barrage, which happens in monsoon, there is no flow of water in other seasons. Secondly, current level of flow of water is more in Amta than Mundeswari. Hence, adverse impact of the project on current water flow or creating obstruction in maintaining the environmental flow can be negated. Rather, the project is expected to improve water sharing and enhancing the flow during monsoon and reducing socio-economic and environmental vulnerability.

6.5.6 Generic Impact Mitigation Measures

The mitigation measures are proposed to address identified negative impacts as well as anticipated potential adverse impacts that may arise due to the implementation of various activities of the project. The mitigation measures shall be applied during pre-construction, construction and operation stage. Project shall first try to avoid any adverse impact due to implementation of proposed project activities. Wherever, avoidance is not possible, impact minimization approach shall be adopted either by changing project location or change in design alternatives. Any adverse impact arising during project implementation stage shall be addressed using appropriate mitigation measures. Unforeseen impact raised during implementation shall be bought to the notice of respective concern department as well as safeguard specialist of The World Bank. Mitigation measures shall be adopted accordingly, as per the direction from respective authority or safeguard specialist of The World Bank.

Mitigation Measures:

Mitigation measures are measures to remove or reduce the potential adverse environmental and social impacts of the project activities. These include generic mitigation measures that are applicable to all project supported activities and specific mitigation measures that are specific to each activity.

The mitigation measures are presented as follows:

- 1. Mitigation measures applicable to all or majority of the project activities based on the activity typology;
- 2. Construction related Mitigation Measures for all project activities involving construction;
- 3. Mitigation Measures specific to each activity type presented as part of activity-specific Environmental and Social Management Plan.

6.6 Generic Mitigation Measures

This section provides details of the generic mitigation measures applicable to all relevant project activities.

	Aitigation Measures for All Project Activities
	Generic Mitigation Measures
Aspect	
Site Selection & Materials	1. The site selected for the activity must not be in areas that are protected areas (National Parks or Wildlife Sanctuaries), archaeological sites, and other sites that are of critical conservation importance.
	 Materials required for construction are of specified quality and are only procured from authorized suppliers.
Resource Conservation	1. Promotion of water conservation measures by the use of efficient irrigation methods such as drip and sprinkler irrigation, mulching, ridge and furrow method etc. based on its field suitability and applicability;
	 Restricted use of ground water and optimizing surface water for irrigation (conjunctive water use);
	3. Emphasis on crop diversification; discouraging water intensive crops and encouraging less water consuming crops;
	4. Encourage adoption of renewable energy where ever feasible (e.g., solar lights, solar water pumps, etc.);
	 Adopt energy efficient farm equipment / machinery (e.g., BEE 3-5 star rated pumps). Use of PPC cement in all civil measures like concrete lining/ flood wall construction/
D 11 .:	renovation of existing structure and construction of new structure.
Pollution	1. All vehicles to be used for the work should have a valid Pollution Under Control
Control	(PUC) certificate;Use of generator sets (diesel, petrol, kerosene, LPG, CNG) that meet CPCB noise and emission control standards;
	 Meeting CPCB prescribed "Ambient Air Quality Standards";
	4. Avoid release of waste water into water bodies, streams, etc., without any treatment.
	5. All waste water meets the 'CPCB General Standards' prior to disposal;
	6. Use of construction machinery / equipment that conforms to CPCB noise standards;
	7. Dispose toxic and non-biodegradable wastes at locations specified by the government / local body.
	8. Proper disposal plan for desilted material and its adherence by the engaged contractor;
	9. No burning of generated wastes (crop residues, leaf litter, plastic wastes, etc.).
Biodiversity	1. Avoid felling of trees in the embankment, work place or camp sites;
Conservation	2. Obtain permission from Dept. of Forest in case tree felling is unavoidable;
	3. In case tree felling is unavoidable, compensatory plantation should be done with not less than 5 times of the number of plants cut down / uprooted;
	4. Avoid mono species plantation and promote mixed plantation with locally grown species.
Health and Safety	1. Adopting prescribed safety practices during handling of equipment, manual labour, handling of pesticides, etc.
	 Provision of required safety measures at the work sites and labour camps (fire safety, chemical safety, etc.)
	 Mandatory use of personal protection gears by workers (helmets, safety harness while working at heights, etc.).

Chapter 7: Environmental and Social Management Plan (ESMP)

7.1 Overview of Environmental and Social Management Plans (ESMPs)

A brief overview of different type of management plan with their status and future action plan is tabulated in below table. Contract package specific ESMP shall be developed by respective PIU with support from safeguard specialist at PMC and Contractor's ESMP shall be prepared by contractor with guidance from safeguard specialist at PMC and vetted by SPMU.

Name of	Timeframe for	Responsibility	Approved	Key features of the ESMP
the ESMP	development	for development	By	•
Project ESMP	Developed (presented in Chapter 7 of this document).	Developed by SPMU - WBMIFMP with support from ESIA Consultant.		Provides mitigation measures specific to each project activity under component. ESMP Includes mitigation plans on the following: Activity specific ESMP given in Table 80 and Table 81 C&D Waste Management Plan given in Section 7.3.1; Hazardous Waste Management Plan given in Section 7.3.2; Disposal plan for desilted material given in Section 7.3.3; Labor Influx and Construction Workers Camp Management plan given in Section 7.5; Management plan for Construction related issues given in Section 7.6.
Contract package ESMP	To be developed for each subsequent contract package parallel to the contract package development.	PIU with support from safeguard specialist at	SPMU	Provides mitigation measures specific to the contract package with relevant links to the items in the Bill of Quantities and to the contract conditions. Includes management plans on the following critical issues: Activity specific ESMP; Waste Management Plan
Contractor's ESMP	To be developed for each contract package within 14 days of delivery of letter of acceptance.	Contractor with guidance from safeguard specialist at	SPMU	Provides action plan for implementation of mitigation measures including details of quantities, locations, tie-ups with third party entities, etc. Includes implementation plans on the following critical issues: Waste Management; Labor Influx and Construction Workers Camp Management; Construction related issues.

Table 79: Overview of ESMP

7.2 Mitigation Measures Specific to Each Activity Type

Project activity specific ESIA is undertaken for all activities belonging to category 1, and, a Rapid assessment was undertaken for all activities belonging to category 2. For both category 1 and 2 activities, an activity-specific mitigation plan is prepared. This section provides activity-specific mitigation measures.

- 1. Mitigation measures for Modernization of Irrigation Infrastructure component;
- 2. Mitigation measures for activities under Flood Management component;

In addition to the above, the following mitigation plans are prepared for additional emphasis on critical issues:

- Waste Management Plan
- Labor Influx and Construction Workers Camp Management Plan
- Management plan for construction related issues

Expected Impact	Project Stage	Mitigation Measures	Responsibility
B.1 & B.2 (common activit			
		anch and Distributaries canals (A.1) for re-sectioning) of other Minor/ Sub-minor (LVL 4) – (A.2)	
Top soil exposure due to denudation leading to soil erosion	Implementation	The clearing of vegetation in sections will ensure only areas of the land to be developed at a particular time are exposed to agents of erosion. This will also ensure the cleared areas of the land are not left bare over long periods as development at the cleared areas will be carried out immediately. This will minimize erosion at the project site.	Contractor
Impact on flora/ fauna during weed cleaning	Implementation	Contractor shall take reasonable precaution to prevent his workers from damaging any flora or fauna of the area specially during vegetation clearance.	Contractor
operation		Vegetation clearance shall be limited to portions of the canal to be excavated at a particular time. The entire land will not be cleared at a time and this will allow any fauna to migrate to adjoining areas.	Contractor
Organic pollution due to improper dumping of	-	Possibility shall be explored to engage Food Processing Industries and Horticulture Department for using removed weed/ hyacinth in vermi composting promoted under this project.	
removed aquatic weeds (mostly water hyacinth) leading to unhygienic conditions, inconvenience to local commuters, odour, etc	Implementation	 The management and disposal of this waste will be as follows (details are provided in the ESMP for waste management): Local community will be allowed to use the weeds for domestic use such as using it as fuel (shrub stem, root), animal fodder or for composting. Identification of temporary storage locations for drying and temporary storage of the aquatic weed waste in consultation with the IWD site engineers and the local government authority. The locations will not be within 100 m of the identified Sensitive Receptors (listed in Table 36 under Section 4.16). The Contract Package ESMP and Contractor's ESMP will list and provide map of the identified locations. Temporary storage of the aquatic weed waste at identified locations for a period not exceeding 10 days. Sale or free lifting of dry/semi-dry aquatic weed waste for onward processing into compost, ropes (for handicrafts and furniture making), fodder, etc. The Contract Package ESMP and Contractor's ESMP will be disposed in this way along with details of interested parties. The following Dos and Don'ts are to be followed for management of aquatic weed waste: The aquatic weed waste is not to be undertaken. Dumping of aquatic weed waste at unauthorized locations is not to be undertaken. In case on onward sale of the aquatic weed waste, the sale agreement will include prohibition of environmentally harmful practices (open burning of semi-wet waste, dumping of waste residues in unauthorized locations including water bodies, etc.). 	Contractor
	Implementation	Contractor shall not adopt practice of burning weeds;	Contractor

Table 80: ESMP for Modernization of Irrigation Infrastructure

Expected Impact	Project Stage	Mitigation Measures	Responsibility	
Air Pollution due to Burning of weeds		Discouraging local community in burning of weeds;	DPIU	
Flooding of nearby	Implementation	Most of the restoration work will be carried out when the canal bed is dry.	Contractor	
agricultural field during dewatering before re- sectioning		Else, earthen bund shall be constructed for dewatering of active work zone; Canal water shall not be pumped out for dewatering purpose to nearby agricultural field to avoid any kind of crop damage as well as agricultural land pollution (although probability of land/ soil pollution is very low; as this water is being used for irrigation purpose).		
		Crop compensation shall be paid to affected farmers on occurrence of crop damage due to dewatering. In case canal water is pumped out for dewatering the following do and don'ts will be followed: Ensure that the pumped-out water will not deteriorate the water quality of the receptor water bodies. Undertake prior consultation, secure agreement and give adequate notice to other users of receptor water bodies. Don't let the water out onto roads, areas close to habitations that are prone to water logging, etc.		
Crop damage due to interrupted irrigation supply	Implementation	Contractor shall submit work plan with canal closure timeline for each restoration site to DPMU at-least before 45 days of any crop season;	Contractor	
		Restoration plan shall not be approved by DPMU, if not submitted at-least 45 days prior to any crop season;	DPMU	
		Subsequent to receive and approve of work plan, farmers should be informed about canal closure plan at- least before 30 days of any crop season. Canal closure notice board shall be displayed at local panchayat/ irrigation/ fishery and BDO office.	DPMU	
Sediment transport in downstream canal water leading to increased TDS	Implementation	All earther bund constructed for dewatering purpose shall be removed and entire work zone shall be levelled properly before monsoon period to maintain natural canal flow, minimise soil and sediment transportation to downstream and water pollution.	Contractor	
and turbidity		Immediate collection and clearance of excess muck/soil from canal bed to minimize the erosion potential and sediment transportation into canal water which may cause increased water turbidity or TDS;		
Stripping, stocking of generated earth on agricultural field may damage top soil of agricultural field	Implementation	Formulate and submit site specific temporary storing and reuse plan for generated earth material from re- sectioning.	Contractor/ DPMU	
		Identification of temporary storage locations for the generated earth material in consultation with the IWD site engineers and the local government authority. The Contract Package ESMP and Contractor's ESMP will list and provide map of the identified locations. Temporary storage of the generated earth material at the identified locations for a period not exceeding		
		30 days. Muck may be stored on either side of embankment / canal bank and Government land along canal bank for temporary period;	Contractor	
		Storing of excavated material on nearby agricultural field shall be avoided to the extent possible;		
WD, Govt. of WB		Page 119 of 241	CTRAN Consultir	

Expected Impact	Project Stage	Mitigation Measures	Responsibility
		Generated earth material shall not be stored or dumped in unauthorized locations including water bodies and wetlands.	
		Available private land may be used for temporary stocking after discussion and willingness of the land owner;	
		The land owner will be paid compensation for the period of use of land;	
		Land should be restored to its previous condition after lifting excavated materials;	
		Bund shall be provided around storage area of muck to restrict littering and leaching.	
		Entire soil material shall be re-used for on-site and off-site works (such as canal backfilling, lining, levelling, embankment raising & strengthening, construction of temporary diversion road, filling and levelling of access road) that require soil/ earth to the extent possible. Entire muck shall be reused before monsoon season;	
		Safe temporary access routes / by-pass route will be provided for community members to access their farms during the canal re-sectioning period, if no alternative is available.	
Dust and air pollution from flying of dried up earth generated from re- sectioning work	Implementation	Regular water sprinkling arrangement on desilted material specially during hot-summer season to maintain soil moisture and minimise dust pollution;	Contractor
		All truck shall be tarpaulin covered while transporting desilted material; At canal stretches in proximity of sensitive receptors, the following additional mitigation measures will	
		be implemented: The Contract Package ESMPs and Contractors ESMPs will specify the list of sensitive receptors. (the list of sensitive receptors – educational institutions, healthcare institutions and etc. are provided in Table 36 under Section 4.16).	DPMU
		Quarterly air quality monitoring shall be carried out at the Sensitive Receptor locations.	M & E Agency
Littering during transportation of excavated material	Implementation	All transportation vehicle shall be provided lining arrangement while transporting muck to restrict littering on road.	Contractor
Fishing by labour in canal may lead to conflict with local people;	Implementation	Reasonable precaution to prevent workers from performing fishing activity in canal or waterbody to avoid conflict with local community;	Contractor
Disturbance in fishing by local fisher community	Construction	Local fishers will face disturbance in catch at active zone of canal re-sectioning work due to construction of bund. However, fisher community may perform fishing on other part of canal, where bund is not constructed.	Fishers Cooperative
		Contractor shall submit work plan with canal closure timeline for each restoration site to DPMU at-least before 45 days of construction of bund for dewatering purpose;	Contractor
		Restoration plan shall not be approved by DPMU, if not submitted at-least 45 days prior to initiation of work at each site;	DPMU
WD, Govt. of WB		Page 120 of 241	CTRAN Consultin

Expected Impact	Project Stage	Mitigation Measures	Responsibility
		Subsequent to receive and approve of work plan, local fisher community should be informed about canal	DPMU
		closure plan at-least before 30 days from bund construction. Canal closure notice board shall be displayed	
		at local panchayat/ irrigation/ fishery and BDO office.	

II. Slope Stabilization of Critically Affected Reaches of Main, Branch and Distributaries canals by PCC Block Lining (B.1) **II.** Slope stabilization of critically affected reaches of Minor / Sub-minor (LVL 4) by PCC Block lining (B.2)

Impact due to construction activity	Construction	ESMP for construction activity shall be applied	Contractor
Top soil exposure due to denudation leading to soil erosion	Implementation	The clearing of vegetation in sections will ensure only areas of the land to be developed at a particular time are exposed to agents of erosion. This will also ensure the cleared areas of the land are not left bare over long periods as development at the cleared areas will be carried out immediately. This will minimize erosion at the project site.	Contractor
Impact on flora/ fauna during weed cleaning operation	Implementation	Contractor shall take reasonable precaution to prevent his workers from damaging any flora or fauna of the area specially during vegetation clearance. Vegetation clearance shall be limited to portions of the canal slope to be lined at a particular time. The entire land shall not be cleared at a time and this will allow any fauna to migrate to adjoining areas.	Contractor
Organic pollution due to improper dumping of	Pre- implementation	Possibility shall be explored to engage Food Processing Industries and Horticulture Department for using removed weed in vermi composting promoted under this project.	Contractor & DPIU
removed weeds, shrub stems, stumps, roots,		The management and disposal of this waste will be as follows (details are provided in the ESMP for waste management):	Contractor
twinges and leave on canal side embankment leading to inconvenience to local commuters; odour pollution.	Implementation	Local community will be allowed to collect the shrub stems, stumps, roots for use as fuelwood and fencing material and weeds for domestic use such as using it as fuel, animal fodder or for composting. Identification of temporary storage locations for drying and temporary storage of the weed waste in consultation with the IWD site engineers and the local government authority. The locations will not be within 100 m of the identified Sensitive Receptors (listed in Table 36 under Section 4.16). The Contract Package ESMP and Contractor's ESMP will list and provide map of the identified locations. Temporary storage of the weed waste at identified locations for a period not exceeding 10 days. Sale or free lifting of dry/semi-dry weed waste for onward processing into compost, ropes (for handicrafts and furniture making), fodder, etc. The Contract Package ESMP and Contractor's ESMP will be details of quantity to be disposed in this way along with details of interested parties. The following Dos and Don'ts are to be followed for management of weed waste:	Contractor
		 Weed waste will not be stored at unauthorized locations. Contractor shall not burn weed waste. Dumping of weed waste at unauthorized locations is not to be undertaken. In case on onward sale of the weed waste, the sale agreement will include prohibition of environmentally harmful practices (open burning of semi-wet waste, dumping of waste residues in unauthorized locations including water bodies, etc.). 	

Expected Impact	Project Stage	Mitigation Measures	Responsibility
Air Pollution due to Burning of weeds, shrub stems, stumps, roots, twinges and leave	Implementation	Contractor shall not adopt practice of burning weeds, shrub stems, stumps, roots, twinges and leave; Discouraging local community in burning of weeds, shrub stems, stumps, roots, twinges and leave;	Contractor
Tree felling due to PCC lining activity	Pre-Implementation	Avoidance of tree cutting to the possible extent with locational and design alternatives;	Contractor/ DPIU and DPMU
		Chainage wise requirement of tree felling shall be counted with their species; Consult with local community as well as DPIU in identifying suitable local indigenous tree species; available community land or Govt. vacant land for compensatory plantation.	Contractor/ DPIU Contractor/ DPIU
		Tree felling shall be commenced only after obtaining permission from Dept. of forest. Shrub stems, stumps, roots shall be uprooted properly to eliminate any chance of void under PCC lining.	Contractor Contractor
		To compensate loss of tree and to improve the local aesthetic value, compensatory tree plantation at 1: 5 ratios will be carried out.	
Loss of top soil	Implementation	Generated small quantity of top soil shall be preserved and suitably reused for levelling, back filling purpose. Top soil may be temporarily staked in either side of embankment for field reuse;	Contractor
Dust pollution due to stocking of top soil on embankment site	Implementation	Regular water sprinkling shall be provided to maintain moisture content- which in turn will reduce dust pollution; In case of transportation of top soil, tarpaulin cover shall be provided to restrict dust pollution during transportation.	Contractor
		At canal stretches in proximity of sensitive receptors, the following additional mitigation measures will be implemented:	
		The Contract Package ESMPs and Contractors ESMPs will specify the list of sensitive receptors. (the list of sensitive receptors – educational institutions, healthcare institutions and etc. are provided in Table 36 under Section 4.16).	
		Quarterly air quality monitoring shall be carried out at the Sensitive Receptor locations.	M & E Agency
Sediment transport in streams, canal, water odies leading to increased TDS and turbidity.	Implementation	Immediate collection and clearance of excess muck/soil from canal slope/bed to minimize the erosion potential and sediment transportation into canal water which may cause increased water turbidity or TDS.	Contractor
		Slopes of embankments to be constructed and maintained at a stable gradient according to design specifications to minimize gully erosion;	
		Embankments shall not be left un-compacted during construction works to minimize wind and water erosion.	
WD, Govt. of WB		Page 122 of 241	CTRAN Consulti

Expected Impact	Project Stage	Mitigation Measures	Responsibility
Littering on road due to transportation of earth from borrow areas	Implementation	All transportation vehicle shall be provided with tarpaulin lining.	Contractor
III. Rehabilitation and upg IV. Providing controlled st	radation of canal re ructures (Duckbill w	gulating structures of Main, Branch and Distributaries canals (sub-component under B-1) gulating structures of Minor / Sub-minors (sub-component under B-2) eeir) at tail end of canals and other locations of Level 4 canals (sub-component under B-1) ed outlets (sub-component under B-2) ESMP for construction activity shall be applied	Contractor
activity			
Air and dust pollution due to demolition work; health impact on workers	Construction	All structure and demolition sites shall be wetted regularly before and after demolition work, to minimise air and fugitive dust pollution. Demolition site shall be covered from all site to arrest fine particle as well as to reduce air pollution. Demolition workers shall be provided with PPEs to minimise health impact due to dust and air pollution	Contractor
Noise pollution & vibration and its impact on workers and community health	Implementation	Demolition site shall be covered from all site to arrest / restrict spreading of noise due to demolition work. All demolition work shall be restricted between day time (7.0 AM to 8.0 PM). Local people shall be made aware in advance regarding specific time duration of demolition work. Sign board showing site of demolition work and time shall be provided at demolition site; Demolition work will not be permitted at any silence area or zone (100 metres from hospital, school) during active working hours (10 AM to 5 PM); work in silence zone shall preferably be carried out on weekend and holiday or between 7 A.M to 10 A.M and 5 PM to 8 PM of other weekdays. Heavy noise emitting equipment shall be fitted with silencer. Noise barrier shall be provided to generator set. Reducing the noise produced from a vibrating machine by vibration damping i.e. making a layer of damping material (rubber, neoprene, cork or plastic) beneath the machine. Explosion or blasting operation shall not be performed within 500 meters periphery of nearby local habitat or structure. Contractor shall conduct vibration testing during blasting operation (if any) by engaging any third party at-least at ten (10 - for whole project) location. Testing location shall be identified in consultation with DPMU and submit vibration report to DPMU. Demolition workers shall be provided with PPEs (earmuff) to minimise health impact due to noise pollution	Contractor
Vertical water fall with high velocity on the	Operation	Apron/ wave breaker where ever required shall be provided for decapitation of excess energy	Contractor

Expected Impact	Project Stage	Mitigation Measures	Responsibility
downstream side of crest	Ū Ū		
may cause erosion			
Water and land pollution	Implementation	Reuse of dismantled materials to the possible extent;	Contractor
due to debris from	-	Unused / unusable materials shall be auctioned as per the procedures of Govt. / IWD or Left-over C&D	
dismantling structures and		waste shall be disposed-off in the nearby sanitary landfill site.	
spoil			
.2- Minor Canal (L4) and			
. Irrigation through insta			
Impact due to construction	Construction	ESMP for construction activity shall be applied	Contractor
of storage sump on canal			
Consumption of	Operation	Along with electrification, use of solar panels for energising the water extracting pumps and channelizing	Operating Agency
conventional energy for		water to the fields	
pumping and water			
distribution which will			
increase economic cost of			
production			
I Construction of motors		nun minen eenele te enerte eteme ee fen mee in mehi enere (un den enk eenmenent D-2)	
		ver minor canals to create storage for use in rabi crops (under sub-component B-2)	
mpact due to construction	Construction	ESMP for construction activity shall be applied	Contractor
activity			
Flooding of nearby	Implementation	Construction work shall be carried out when the canal bed is dry.	Contractor
agricultural field during	Implementation	Else, earthen bund shall be constructed for dewatering of active work zone;	Contractor
dewatering before		River/ canal water shall not be pumped out for dewatering purpose to nearby agricultural field to avoid	
construction		any kind of crop damage as well as agricultural land pollution (although probability of land/ soil pollution	
construction		is very low; as this water is being used for irrigation purpose).	
		Crop compensation shall be paid to affected farmers on occurrence of crop damaged due to dewatering.	
		Crop compensation shall be paid to affected farmers on occurrence of crop damaged due to dewatering.	
Crop damage due to	Implementation	Contractor shall submit work plan with canal closure timeline for each restoration site to DPMU at least	Contractor
interrupted irrigation	Implementation	before 45 days of any crop season;	Contractor
		River/ canal closure plan shall not be approved by DPMU, if not submitted at least 45 days prior to any	DPMU
supply		crop season;	DPMU
		Subsequent to receive and approve of work plan, farmers should be informed about canal closure plan at-	DPMU
		least before 30 days of any crop season. Canal closure notice board shall be displayed at local panchayat/	
		irrigation/ fishery and BDO office.	
VD, Govt. of WB		Page 124 of 241	CTRAN Consult

Expected Impact	Project Stage	Mitigation Measures	Responsibility
Sediment transport in streams, canal leading to increased TDS and turbidity	Implementation	All earther bund constructed for dewatering purpose shall be removed and entire work zone shall be levelled properly before monsoon period to maintain natural canal flow, minimise soil and sediment transportation to downstream and water pollution. Muck/ soil may be stored at canal set back zone or either side of embankment for temporary period. Immediate collection and clearance of excess muck/soil from canal bed to minimize the erosion potential and sediment transportation into canal water which may cause increased water turbidity or TDS;	Contractor
Fish migration in water courses may be restricted	Operation	Height of retaining structure shall be kept within design height of 1.5 m. from channel bed to allow fish species to move between up and downstream water	Contractor

VII. Demonstration for diversification and support in Horticulture, providing infrastructure of cultivation and construction of low cost storage structure - Department of Food Processing Industries and Horticulture

1) Providing subsidy for area	expansion and plan	ting material to promote less water consuming fruits and vegetables	
Agriculture run off may be containing excess fertilizer promotes the excessive growth of aquatic plants (such as algae, weed and water hyacinth).	Operation	Optimum use of fertilizer, promotion of the use organic manure and bio-fertilizer. Prevention of agricultural runoff to flow in to the canal / river / water bodies by adoption of efficient irrigation methods; Promotion of IPNM strategies among the farmers in the command area by training, demonstrations and hand holding support (Pest management plan is given in Chapter 9). Supply of IEC materials on specific doses of application of fertilizer for different crops during different seasons, in accordance with the earlier researches.	
Deterioration of groundwater quality	Operation	 Promotion of organic farming that encourages use of organic fertilizers and pesticides. Optimum use of chemical fertilizer and pesticides. Discouraging ground water extraction for agricultural and meeting high water consumption requirements in critical / semi-critical / unsafe zones. Sensitization / awareness of farmers on ground water extraction potential and ground water conservation. 	
Soil quality degradation due to excess use of Fertilizer and pesticide	Operation	 Training farmers for promoting adoption of integrated weed and pest management practices such as use of certified and disease tolerant seed varieties, use of early maturing seed varieties, proper land preparation, early planting, following recommended planting space between rows and plants, timely/early weeding, suitable water management practices and the use of agrochemicals where necessary. This will minimize the rate of agrochemical use. Dept. of Horticulture and Agriculture will ensure successful implementation of Pest Management Plan (given in Chapter- 9). Dept. of Horticulture and Agriculture will sensitize farmers to, preferentially, use selective pesticides with low environmental impact quotient (EIQ) where appropriate, rather than broad-spectrum products, to minimize impacts on non-target species. 	
IWD, Govt. of WB		Page 125 of 241	CTRAN Consultin

Expected Impact	Project Stage	Mitigation Measures	Responsibility
		Sensitize farmers on non-use of WHO banned pesticide Classes Ia, Ib and II;	
		Under minimum/reduced tillage, the stocks and leaves of harvested crops will be left on the field as much	
		as possible to serve as mulch to conserve soil moisture and also improve soil biological condition on	
		decomposition.	
		The farmers will be encouraged to use organic manure to minimize the use of inorganic manure and improve soil biological conditions.	
2) Providing subsidy for cons			
		nt for promotion of vermi compost, protected cultivation and post-harvest infrastructure	
Construction activity	Construction	ESMP for construction activity camp site management plan shall be applied	
Use of agricultural land for	Construction	Use of irrigated agriculture land for PHI will be avoided,	Department of Food
construction of Post-		Exploring availability of Govt./ GP land for construction PHI,	Processing
Harvest Infrastructure (PHI)		In PPP mode of infrastructure creation, the private body (FPC/ SHG), individual entrepreneur should arrange land in case of non-availability of Govt. land.	Industries and Horticulture /Farmer/ FPC
Soil contamination due to storing of construction material on agriculture field	Construction	Construction work shall not be carried out during monsoon season; to minimize impact on cultivated crop, construction work shall be carried out only when firm land is devoid of any crop; any left-out waste or construction material shall be stored and collected and disposed properly; metal waste shall be sold to authorized recycler. ESMP for construction work given in Table 87 under section 7.6 shall be implemented.	
VIII. Agriculture Marketin	g - Agriculture Ma	keting Dept.	
		for temporary/ intermediate storage of farm produces (1/ FPC)	
Impact due to construction activity	Construction	ESMP for construction activity shall be applied	Contractor
Use of agricultural land for construction of aggregation	Design	Use of irrigated agricultural land for aggregation centre / pack house will be avoided;	Farmer Producer Company (FPC)
centre / pack house		Exploring availability of Govt. land / GP land for PHI;	
		In PPP mode of infrastructure creation; private body should arrange land in case of non-availability of govt. land	
Soil contamination due to generation of solid waste	Implementation	Solid waste shall be collected regularly to maintain aesthetic value of nearby area and maintain hygiene condition.	FPC
Procurement and use of machineries that does not comply to standards resulting with poor energy efficiency	Implementation	The machineries / instruments to be procured / installed should have ISI mark and energy efficiency certification.	FPC
WD Govt of WB		Page 126 of 241	CTRAN Consulti

Expected Impact	Project Stage	Mitigation Measures	Responsibility		
2) Transport subsidy to each	2) Transport subsidy to each FPC for procurement of motorized van (4.5 lakh/ FPC)				
Procurement and use of vans that are not as per the standard for agricultural commodity transportation	Implementation	The van to be procured should comply to prescribed standards for transportation of agricultural commodities;	FPC		
IX. Promotion of cage base	ed pisciculture in the	main and branches of irrigation canals			
1) Providing 8 no. cages with	h appurtenant to each S	SHG/ FPGs			
2) Providing fish seed, fish f	eed etc. to SHG/ FPGs	s as one-time sustenance support			
Pollution from	Operation	Avoiding overfeeding;	Fish Producers		
overstocking and	-	Avoiding or minimize or control use of medication	Group (FPG)/ Self		
overfeeding			Help Group (SHG)		
Risk of cultivation of	Operation	Maintaining proper stocking density;	FPG/ SHG		
exotic species that may	-	Avoiding stocking exotic and invasive species;			
impact native populations					

Expected Impact	Project Stage	Mitigation Measures	Implementing Entity
. Desiltation of Mundeswari river fo I. Desiltation of 41 nos. other draina		from Beguahana to further downstream (including 430 metre u/s of undivided Damodar)	
Top soil/ sand exposure due to denudation leading to soil erosion	Implementation	The clearing of vegetation in sections will ensure only areas of the land to be developed at a particular time are exposed to agents of erosion. This will also ensure the cleared areas of the land are not left bare over long periods as development at the cleared areas will be carried out immediately. This will minimize erosion at the project site.	
Impact on flora/ fauna during weed cleaning operation	Implementation	Contractor shall take reasonable precaution to prevent his workers from damaging any flora or fauna of the area specially during vegetation clearance. Vegetation clearance shall be limited to portions of the river/ drainage channels to be desilted at a particular time. The entire land will not be cleared at a time and this will allow any fauna to migrate to adjoining areas.	
Organic pollution due to improper dumping of removed weed on river/ drainage channels side embankment	Pre- implementation	Possibility shall be explored to engage Food Processing Industries and Horticulture Department for using removed weed/ hyacinth in vermi composting promoted under this project.	Contractor & DPI
leading to inconvenience to local commuters; odour pollution	Implementation	The management and disposal of this waste will be as follows (details are provided in the ESMP for waste management): Local community will be allowed to use the weeds for domestic use such as using it as fuel (shrub stem, root), animal fodder or for composting.	Contractor
		Identification of temporary storage locations for drying and temporary storage of the aquatic weed waste in consultation with the IWD site engineers and the local government authority. The locations will not be within 100 m of the identified Sensitive Receptors (listed in Table 36 under Section 4.16).	
		The Contract Package ESMP and Contractor's ESMP will list and provide map of the identified locations. Temporary storage of the aquatic weed waste at identified locations for a period not exceeding 10 days.	
		Sale or free lifting of dry/semi-dry aquatic weed waste for onward processing into compost, ropes (for handicrafts and furniture making), fodder, etc. The Contract Package ESMP and Contractor's ESMP will provide details of quantity to be disposed in this way along with details of interested parties.	

Expected Impact	Project Stage	Mitigation Measures	Implementing Entity
		 The aquatic weed waste will not be stored at unauthorized locations. Burning of aquatic weed waste is not to be undertaken. Dumping of aquatic weed waste at unauthorized locations is not to be undertaken. In case on onward sale of the aquatic weed waste, the sale agreement will include prohibition of environmentally harmful practices (open burning of semi-wet waste, dumping of waste residues in unauthorized locations including water bodies, etc.). 	
Air Pollution due to Burning of weeds	Implementation	Contractor shall not adopt practice of burning weeds;	Contractor
All I onution due to Durning of weeds	Implementation	Discouraging local community to burn weeds;	DPIU
Flooding of nearby agricultural field during dewatering before desiltation	Implementation	 Most of the desiltation work will be carried out when the river/ drainage channels bed is dry. Else, bund shall be constructed for dewatering of active work zone; River/ drainage channels water shall not be pumped out for dewatering purpose to nearby agricultural field to avoid any kind of crop damage as well as agricultural land pollution (although probability of land/ soil pollution is very low; as this water is being used for irrigation purpose). Crop compensation shall be paid to affected farmers on occurrence of crop damaged due to dewatering. In case channel/ river (undivided Damodar) water is pumped out for dewatering the following do and don'ts will be followed: Ensure that the pumped-out water will not deteriorate the water quality of the receptor water bodies. Undertake prior consultation, secure agreement and give adequate notice to other users of receptor water bodies. Don't let the water out onto roads, areas close to habitations that are prone to water logging, etc. 	Contractor
Crop damage due to interrupted irrigation supply	Implementation	Contractor shall submit work plan with river/ drainage channel closure timeline for each desiltation site to DPMU at least before 45 days of any crop season; Desiltation plan shall not be approved by DPMU, if not submitted at least 45 days prior to any	Contractor DPMU
		crop season; Subsequent to receive and approve of work plan, farmers should be informed about river/ drainage channel closure plan at-least before 30 days of any crop season. River/ drainage channel closure notice board shall be displayed at local panchayat/ irrigation/ fishery and BDO office.	DPMU

Expected Impact	Project Stage	Mitigation Measures	Implementing Entity
Sediment transport in river/ drainage channel leading to increased TDS and turbidity.	Implementation	All bund constructed for dewatering purpose shall be removed and entire work zone shall be levelled properly before monsoon period to maintain natural river/ drainage channel flow, minimise soil and sediment transportation to downstream and water pollution. Immediate collection and clearance of excess sand/ muck/soil from river/ drainage channel bed to minimize the erosion potential and sediment transportation into river/ drainage channel water which may cause increased water turbidity or TDS;	Contractor
Over desiltation and/or desiltation in unplanned area / manner may	Pre- implementation	Contractors having prior experience of river/ drainage channel desiltation and well-trained staff should only be selected for desiltation of Mundeswari river & other 41 drainage channel.	DPMU/ SPMU
aggravate environmental impact		Contractor shall conduct site specific testing of desilted materials to assess the appropriateness for different users.	Contractor
		Preparation of Safety and Security plan by the Contractor before initiation of desiltation work. Prepared and submit desiltation plan including disposal plan with action time chart and risk management plan to DPMU and SPMU for approval prior to carrying out desiltation operations. Desiltation plan should be prepared considering its location w.r.t environmental sensitive locations/ archaeological locations/ cultural festival/ pollution influx in the area/ quality & texture of desilted material/ available depth etc. through local sources and past experience.	Contractor Contractor
Health impact on workers and local	Implementation	Desilting contractor should follow the defined safety procedures to avoid accidents and spills.	Contractor
community due to desiltation operation	1	Inform local community prior to desiltation operation to avoid any conflict arising from desiltation operation.	Contractor/ DPIU
	T 1 4 4		
Dewatering of desilted material and associated water and soil contamination and sediment transportation	Implementation	Desilted material should be temporarily stored on setback zone to drain out water; tail water shall properly be channelized in a sump to settle down sediment; sediment free filtrate water will be discharged into downstream river water. Sediment settling sump shall be cleaned regularly to avoid over-flow. Tail water shall not be discharged directly to downstream river water without sediment trapping; Regular monitoring of the excess water at sediment trapping system shall be done. This will help in assessing the efficiency of sediment trap system provided at site.	Contractor
Sediment release, transportation and mixing with water during desiltation	Implementation	No stacking of desilted material on river bed or agricultural field during monsoon period; Immediate shifting of desilted materials from stream to temporary stacking point; Early evacuation of desilted material/ dewatered sand material from set-back zone to next point to minimize the potential for erosion into river water which may cause soil and sediment transportation in downstream. Proper levelling of work zone before monsoon.	Contractor

Expected Impact	Project Stage	Mitigation Measures	
Soil pollution due to temporary	Implementation	Desilted waste management plan given in Section 7.3.3 shall be applied	Contractor
stacking of desilted materials; stocking on agricultural field	<u>r</u>	Desiltation material will temporarily be stored on river set back zone located on both side of river and bank of drainage channel.	
		Storing of excavated material on nearby agricultural field shall be avoided to the extent possible;	
		In case of unavoidable circumstances, agreement of farmer is mandatory for use of land for temporary stocking;	
		Compensation to farmers for temporary stacking;	
		Earmarked land shall be developed by removing top soil for temporary stacking.	
		Bed lining using brick paving and thick tarpaulin in the area of stocking to restrict it's mixing with top soil;	
		Bund around temporary storing area of desilted material;	
		Top soil shall be preserved and levelled properly after removal of entire desilted material;	
		Restoration of land to its previous position or its improvement	
		Desilted material shall be reused before monsoon season;	
Disposal of excess desilted material-	Implementation	Desilted material should not be disposed-off in river banks or agricultural field;	Contractor
Impact on Soil quality.		Reuse of desilted material to the possible extent and disposal of remains;	
		Filling up of vacant low-lying Government land identified and approved both by the IWD and by the local government authority	
		In case, if the desilted materials found unsuitable for field or other application, it would be disposed-off as per the sediment disposal plan given in Section- 7.3.3.	
		If desilted material is found contaminated with heavy metal at any particular location, material should be disposed at nearby approved TSDF site.	
Dust and air pollution from flying of dried up desilted material; littering	Implementation	Regular water sprinkling arrangement on desilted material specially during hot-summer season to maintain soil moisture and minimise dust pollution;	Contractor
during transportation		All truck shall be tarpaulin covered while transporting desilted material;	
		Transportation vehicle with bed lining arrangement while transporting desilted material to restrict littering on road.	
		At canal stretches in proximity of sensitive receptors, the following additional mitigation measures will be implemented:	
		The Contract Package ESMPs and Contractors ESMPs will specify the list of sensitive receptors. (the list of sensitive receptors – educational institutions, healthcare institutions and etc. are provided in Table 36 under Section 4.16).	DPMU
		Quarterly air quality monitoring shall be carried out at the Sensitive Receptor locations.	M & E Agency

Expected Impact	Project Stage	Mitigation Measures	
Impact on fauna including Vulnerable mammal (Fishing Cat, Asian Small- clawed Otter) and Snake (King Cobra)	Implementation	Desiltation operation shall be carried out only during non-monsoon period when major portion of river/ drainage channel bed remains dry;	Contractor
		The contractor and its workers will be educated / sensitized on endangered/ vulnerable species and its protection measures;	
		Hunting or poaching of Vulnerable mammal (Fishing Cat, Asian Small-clawed Otter) and Snake (King Cobra) shall be strictly restricted. On observation, any such species shall be allowed to migrate in nearby area.	
		Not using any threatened/ near threatened species for commercial purpose;	
		Desiltation work at Mundeswari river shall be restricted between 6 AM to 6 PM; any kind of work on river bed shall NOT be performed during night time (6 PM to 6 AM)	
		All sources of light on Mundeswari river bed shall be switched off during night time (7 PM to 6AM)	
		Vibration measures shall be performed before initiation of desiltation work at Mundeswari River to allow species to come out from their cave and migrate to surrounding places;	
		Weed clearing on Mundeswari river shall be restricted to active work zone, this will allow fauna species to migrate in nearby bushes;	
		Fishing cat which is State animal of West Bengal shall be protected from any kind of damage; occurrence of damage to any vulnerable, threatened species shall be reported to Dept. of Biodiversity on regular basis;	
		Silencer shall be provided with all noise generating machineries operating during desiltation operation;	
		Reducing the noise produced from a vibrating machine by vibration damping i.e. making a layer of damping material (rubber, neoprene, cork or plastic) beneath the machine;	
Impact on aquatic fish and benthic	Implementation	Desiltation operation shall be carried out only during non-monsoon period when major portion	Contractor
communities		of river/ drainage channel bed remains dry;	
		The contractor and its workers will be educated / sensitized on vulnerable (3), endangered (1), near threatened (3) and near extinction fish species and its protection measures;	
		Not performing fishing activity during desiltation work in river/ drainage channel or near- around area water-bodies,	
		Not using any threatened/ near threatened species for commercial purpose;	
		Any vulnerable (3), endangered (1), near threatened (3) and near extinction fish species found during dewatering of active desiltation zone shall be preserved and immediately release to downstream river/ drainage channel water.	

Expected Impact	Project Stage	Mitigation Measures	Implementing Entity
Impact on socioeconomic environment	Implementation	Limiting desiltation operations to day time only, i.e. 7:00 Am-8:00 PM; Use of machineries equipped with noise reduction / masking equipment; Log book should be maintained for recording the accidents at site. Analysis shall be carried out to assess the reason for the accident / mortality and measures should be taken to prevent repetition of the event.	Contractor
Disruption of livelihoods due to temporary stocking of desilted material in agricultural land located at set back zone	Implementation	To the extent possible areas with habitation / business establishments / cultivable areas will be avoided; In case of any loss of livelihood, PAP will be compensated under the project.	Contractor
Impact on livelihood of local fisher community	Implementation	Allowing fishing in other locations, excluding the working zone on temporary basis;	Contractor/ DPIU

III. Armouring of Damodar Right Dwarf embankment to act as Broad Crested Weir to allow controlled spilling of flood water

IV. Improving Damodar Protected Left Embankment by providing adequate free board to withstand flood through construction of flood walls at identified locations V. Improving Upper Rampur & Hurhura Channels by providing adequate freeboard through provision of flood wall on Left Embankments

VI. Raising & Strengthening of countryside existing earthen embankments to its design section of Damodar Left, Hurhura Left & Lower Rampur left embankments VII. Protection / River training works on river Damodar / Mundeswari, Hurhura Khal, Upper Rampur and Lower Rampur Khal

Impact due to construction activity	Construction	ESMP for construction activity shall be applied	Contractor
Top soil exposure due to denudation leading to soil erosion	Implementation	The clearing of vegetation in sections will ensure only areas of the land to be developed at a particular time are exposed to agents of erosion. This will also ensure the cleared areas of the land are not left bare over long periods as development at the cleared areas will be carried out immediately. This will minimize erosion at the project site.	
	.		
Impact on flora/ fauna during weed cleaning operation	Implementation	Contractor shall take reasonable precaution to prevent his workers from damaging any flora or fauna of the area specially during vegetation clearance.	Contractor
		Vegetation clearance shall be limited to portions of the embankment at a particular time. The entire land will not be cleared at a time and this will allow any fauna to migrate to adjoining	
		areas.	
Organic pollution due to improper dumping of removed weeds, shrub	Pre- implementation	Possibility shall be explored to engage Food and Horticulture Department for using removed weed in vermi composting promoted under this project.	Contractor & DPIU
stems, stumps, roots, twinges and leave on canal side embankment	Implementation	The management and disposal of this waste will be as follows (details are provided in the ESMP for waste management):	Contractor

Expected Impact	Project Stage	Mitigation Measures	Implementing Entity
leading to inconvenience to local commuters; odour pollution		Local community will be allowed to use the weeds for domestic use such as using it as fuel (shrub stem, root), animal fodder or for composting.	
		Identification of temporary storage locations for drying and temporary storage of the aquatic weed waste in consultation with the IWD site engineers and the local government authority. The locations will not be within 100 m of the identified Sensitive Receptors (listed in Table 36under Section 4.16).	
		The Contract Package ESMP and Contractor's ESMP will list and provide map of the identified locations.	
		Temporary storage of the aquatic weed waste at identified locations for a period not exceeding 10 days.	
		Sale or free lifting of dry/semi-dry aquatic weed waste for onward processing into compost, ropes (for handicrafts and furniture making), fodder, etc. The Contract Package ESMP and Contractor's ESMP will provide details of quantity to be disposed in this way along with details of interested parties.	
		The following Dos and Don'ts are to be followed for management of aquatic weed waste:	
		 The aquatic weed waste will not be stored at unauthorized locations. Burning of aquatic weed waste is not to be undertaken. Dumping of aquatic weed waste at unauthorized locations is not to be undertaken. 	
		• In case on onward sale of the aquatic weed waste, the sale agreement will include prohibition of environmentally harmful practices (open burning of semi-wet waste, dumping of waste residues in unauthorized locations including water bodies, etc.).	
Air Pollution due to Burning of weeds, shrub stems, stumps, roots, twinges	Implementation	Contractor shall not adopt practice of burning weeds, shrub stems, stumps, roots, twinges and leave;	Contractor
and leave		Discouraging local community in burning of weeds, shrub stems, stumps, roots, twinges and leave;	
	· ·		~
Water and soil pollution due to coal tarring of bulah; health impact on	Implementation	Coal tarring of bullah on agricultural land or river bed/ bank shall be avoided to the possible extent;	Contractor
workers		Impervious lining arrangement shall be provided at coal tarring area;	
		Worker shall use full set of protective gear (hand gloves, shoes, mask, etc.) while handling coal tar; a first-aid kit will be available;	
Felling of trees (total 788, 526 with $GBH \ge 50 \le 80$ and 262 with $GBH \ge$	Pre- Construction	Avoidance of tree cutting to the possible extent with locational and design alternatives;	Contractor and DPMU
		Chainage wise requirement of tree felling shall be counted with their species;	Contractor/ DPIU

Expected Impact	Project Stage	Mitigation Measures	Implementing Entity
80 nos.) due to flood wall construction and embankment strengthening works		Consult with local community as well as DPIU in identifying suitable local indigenous tree species; available community land or Govt. vacant land for compensatory plantation.	Contractor/ DPIU
		Tree felling shall be commenced only after obtaining permission from Dept. of forest. No tree felling will be allowed beyond the identified working zone; cutting of holy tree <i>Ficus religiosa</i> (<i>Peepal</i>) shall be avoided to the possible extent;	Contractor
		The construction and excavated materials will be staked at a safe distance from tree located in such areas to avoid any damage to the trees;	
		Shrub stems, stumps, roots shall be uprooted properly to eliminate any chance of void.	Contractor
		To compensate loss of tree and to improve the local aesthetic value, compensatory tree plantation at 1:5 ratio will be carried out.	Contractor through Dept. of Forest/ GP
		Maintaining bio-diversity in compensatory afforestation and avoid mono species plantation; Mixed plantation with locally grown species will be promoted in consultation with Forest Department and local community / Gram Panchayat;	
		Bamboo palisade will be provided around plantation area; after care measures for a period of thee year will be taken up	
Loss of top soil Implementation		Generated small quantity of top soil shall be preserved and suitably reused for levelling, back filling purpose.	Contractor
		Top soil may be temporarily staked in either side of embankment for field reuse;	
Dust pollution due to stocking of top soil on embankment site	Implementation	Regular water sprinkling shall be provided to maintain moisture content- which in turn will reduce dust pollution;	Contractor
		In case of transportation of top soil, tarpaulin cover shall be provided to restrict dust pollution during transportation.	
		At canal stretches in proximity of sensitive receptors, the following additional mitigation measures will be implemented:	
		The Contract Package ESMPs and Contractors ESMPs will specify the list of sensitive receptors. (the list of sensitive receptors – educational institutions, healthcare institutions and etc. are provided in Table 36 under Section 4.16).	DPMU
		Quarterly air quality monitoring shall be carried out at the Sensitive Receptor locations.	M & E Agency
Littering on road due to transportation of earth from borrow areas; dust pollution	Implementation	All transportation vehicle shall have tarpaulin lining.	Contractor
Impact on public utilities and	Implementation	Consideration of design and locational alternative for minimum dispution of sublicity interview.	DPMU
Impact on public utilities and disruption of services	Implementation	Consideration of design and locational alternative for minimum disruption of public utilities. Relocation of affected public utilities in consultation with concerned dept.;	Concerned Dept.
		Relocation of affected public utilities in consultation with concerned dept.;	Concerned Dept.

Expected Impact	Project Stage	Mitigation Measures	Implementing Entity
		Reconstruction of demolished community facilities or provision of compensation in consultation with GP / local community;	Contractor DPMU
		Necessary permission shall be obtained from respective Govt. agency;	
Impact on assets and livelihood; due to	Implementation	To the extent possible, eviction will be avoided;	DPMU
eviction from encroached land	I	In case of any eviction, the affected persons/families to be identified in advance and will be compensated at replacement value for the lost asset; (Refer RAP for detail)	District Administration/
		The affected person will be compensated / assisted before taking physical possession of the asset;	DPMU
		Option for temporary relocation, till the end of construction, will be explored	
		Loss of crop to be compensated financially in case of temporary use of land;	
Cultural properties such as Mandir- 31, burning ghat- 3 located on the both sides of the embankment	Pre-Implementation	Re-examination of CPR before commencement of the work and list down CPR to be affected. Design and location shall be modified to the possible extent to protect all cultural property and / or to minimize impact on it;	Contractor/ DPIU DPMU
		•	DPMU/ Contracto
VIII. Remodelling & Reconstruction	of sluices at the outfal	ls of drainage channels	
Impact due to construction activity	Construction	ESMP for construction activity shall be applied	Contractor
Air and dust pollution due to demolition work; health impact on	Construction	All structure and demolition sites shall be wetted regularly before and after demolition work, to minimise air and fugitive dust pollution.	Contractor
workers		Demolition site shall be covered from all site to arrest fine particle as well as to reduce air pollution.	
		Demolition workers shall be provided with PPEs to minimise health impact due to dust and air pollution	
		The Contract Package ESMPs and Contractors ESMPs will specify the list of sensitive receptors (given in Table 36 under Section 4.16).	
		Regular monitoring of air emissions at the Sensitive Receptor locations.	M&E Agency
Noise pollution & vibration and its impact on workers and community	Implementation	Demolition site shall be covered from all site to arrest / restrict spreading of noise due to demolition work.	Contractor
health		All demolition work shall be restricted between day time (7.0 AM to 8.0 PM).	

Expected Impact	Project Stage	Mitigation Measures	Implementing Entity
		Local people shall be made aware in advance regarding specific time duration of demolition work.	
		Sign board showing site of demolition work and time shall be provided at demolition site; Demolition work will not be permitted at any silence area or zone (100 metres from hospital, school) during active working hours (10 AM to 5 PM); demolition work in silence zone shall preferably be carried out on weekend and holiday or between 6 A.M to 10 A.M and 5 PM to 8 PM of other weekdays.	
		Heavy noise emitting equipment shall be fitted with silencer. Noise barrier shall be provided to generator set.	
		Reducing the noise produced from a vibrating machine by vibration damping i.e. making a layer of damping material (rubber, neoprene, cork or plastic) beneath the machine.	
		Explosion or blasting operation shall not be performed within 500-meter periphery of nearby local habitat or structure.	
		Contractor shall conduct vibration testing during blasting operation (if any) by engaging any third party at least at ten (10 - for whole project) location. Testing location shall be identified in consultation with DPMU and submit vibration report to DPMU.	
		Demolition workers shall be provided with PPEs (earmuff) to minimise health impact due to noise pollution	
		The Contract Package ESMPs and Contractors ESMPs will specify the list of sensitive receptors (given in Table 36 under Section 4.16).	
		Regular monitoring of air emissions at the Sensitive Receptor locations.	M&E Agency
Vertical water fall with high velocity on the downstream side of crest may cause erosion	Operation	Apron/ wave breaker where ever required shall be provided for decapitation of excess energy	Contractor
Water and land pollution due to debris from dismantling structures and spoil	Implementation	Reuse of dismantled materials to the possible extent (C&D waste management plan given in Section 7.3.1 shall be applied;	Contractor
с і		Unused / unusable materials shall be auctioned as per the procedures of Govt. / IWD or Left- over C&D waste shall be disposed-off in the nearby sanitary landfill site.	

7.3 Waste Management Plan

Management of the following types of waste generated from the construction activity is a key aspect of the ESMP:

- 1. General construction and demolition waste
- 2. Hazardous Waste
- 3. Waste from river and canal de-siltation

For each construction contract, within 30 days of the appointed date, the contractor is required prepare and submit a Waste Management Plan to Sr. Environmental Expert at SPMU level (as one activity maybe may be packaged as one or as multiple contracts). The Contractor's obligation for proper waste management must be included in contract document.

These plans spell out specific measures that will be undertaken to segregate, store and appropriately dispose wastes generated from the proposed construction activities.

7.3.1 Construction and Demolition Waste Management Plan

Construction and demolition activity lead to generation of solid wastes, which include sand, gravel, concrete, stone, bricks, wood, metal, glass, plastic, paper etc. The management of construction and demolition waste will be a major concern of WBMIFMP project due to the huge quantum of demolition's rubble, shortage of dumping sites, cost involvement for transportation and disposal and above all growing concern about pollution and environmental deterioration.

C&D waste will be generated due to 1) Rehabilitation and upgradation of canal regulating structures and 2) Remodeling & Reconstruction of sluices at the outfalls of drainage channels activity proposed under WBMIFMP, demolition of private, commercial and community structure due to flood wall with sheet piling work and embankment strengthening work. Total 14,87,004 cum Cement Concrete and 1,48,414 cum reinforced waste will be generated. Entire quantity will be utilized as per utilization plan given in below table.

Sl.	Type of structure	Total C&D Waste (te (in Cum)	um) Reuse Plan	
No.			Cement	Reinforced		Quantity
			Concrete	material		
1	Fall cum Cross Regulator/	216	2,51,476	29,422	Backfilling for 15.89 Km. concrete	1,15,000
	Cross Regulator				road over DR embankment	
2	HP Syphon/ Syphon	112	33,555	18,267	Making haul road	80,000
3	Aqueduct	15	1,52,744	69,369	Distributing local people	1,00,000
4	Inlet & Big Outlet	102				
5	Re-construction of Sluice	82	4,029			
6	Demolition of Private,	449	10,45,200	31,356	Allow owner of structure to	3,92,004
	commercial and community				possess	
	structure				Restoration of village road	1,00,000
					Use in construction work for void	7,00,000
					filling	
	Total	976	14,87,004	1,48,414		14,87,004

Table 82: Utilization plan for C&D waste

Note: Only regulating structure on LVL-1 and 2 canals are considered. Quantity of C&D waste arrived using sample unit wise generation of C&D waste provided in draft feasibility study report. Considering structural different of each regulating structure, 70 % of estimated C&D was considered for arriving total C&D waste generation from all structure demolition.

All generated construction and demolition waste material will be stored temporarily occupier land or else it will be stored on adjacent river/ or canal side setback zone. Occupier of property (affected household) will first be allowed to take concrete as well as reinforced material. In such case, occupier will make arrangement for storing C&D waste in his custody at his own cost. Else, C&D waste will

temporarily be stored on river/ canal site set-back zone. Reinforce material will be auctioned to authorized recycler as per IWD rate and concrete material will be distributed to local interested people. Excess concrete material will extensively be used for road construction and restoration of damage road under WBMIFM project. Local contractor will be allowed to take concrete material for using in backfilling in construction industry.

However, contractor shall prepare site specific plan for generation and utilization of C&D waste generated due to demolition activity proposed under WBMIFM project.

Guideline for preparing C&D Waste Management Plan:

- Contractor shall segregate construction and demolition waste and deposit at collection center or handover it to the authorized processing facilities.
- Shall ensure that there is no littering or deposition so as to prevent obstruction to the traffic or the public or drains.
- Contractor (who generate more than 20 tons or more in one day or 300 tons per project in a month) shall prepare and submit comprehensive waste management plan for waste generated within their jurisdiction and get appropriate approvals from the local authority (UDD in the State Government) before starting construction or demolition or remodeling work,
- Contractor shall segregate the waste into four streams such as concrete, soil, steel, wood and plastics, bricks and mortar, keep the concerned authorities informed regarding the relevant activities from the planning stage to the implementation stage and this should be on project to project basis.
- Contractor shall ensure that other waste (such as solid waste) does not get mixed with this C&D waste and is stored and disposed separately.
- Contractor shall have environment management plan to address the likely environmental issues from construction, demolition, storage, transportation process and disposal / reuse of C & D Waste.
- Contractor shall remove all construction and demolition waste in consultation with the concerned local authority (UDD in the State Government) on their own or through any agency.
- Contractor shall pay relevant charges for collection, transportation, processing and disposal as notified by the concerned authorities;

7.3.2 Hazardous Waste Management Plan

WBMIPM project does not envisage use or generation of any hazardous material except use of coal tar in piling work. Mitigation measures for safe use of this material is already included in activity specific ESMP (given in Table 81). However, quantity of coal tar will be very small and limited only to pond site bullah piling work. In addition to coal tar, there will also be generation of waste engine oil from the machinery/vehicles.

Package specific hazardous waste management plan shall be formulated in packages specific ESMP. It will be responsibility of PMC to prepare package specific ESMP. Detail quantification of hazardous waste utilization and generation and reuse plan shall be developed and included in package specific ESMP. Package specific hazardous waste management plan shall be included in bid document and contractor's contract.

- Contractor shall follow following steps for management of hazardous and other wastes (a) prevention; (b) minimization; (c) reuse (only non-hazardous waste) and (d) safe disposal.
- The contractor shall implement safe and environmentally sound management practice for handling of hazardous and other wastes.
- The hazardous and other wastes generated at any of project site shall be sent or sold to an authorised actual user or shall be disposed of in an authorised disposal facility.

- The hazardous and other wastes shall be transported from a project site to an authorized actual user or to an authorized disposal facility in accordance with the provisions of Hazardous and other Wastes (Management and Transboundary Movement) Rules, 2015.
- To prevent accidents and limit their consequences on human beings and the environment, contractor shall consider all the safeguard aspects, provide appropriate training, equipment and necessary information to the persons involved in managing hazardous and other wastes to ensure their safety.
- Contractor shall obtain Consent to Establish (CtE), Consent to Operate (CtO) and Authorization letter from WBPCB for handling and management of hazardous and other wastes
- Handling and management of any hazardous and other wastes by contractor (implementing project activities) shall be limited to collection, storage, packaging, transportation, offering for sale, transfer activities. Treatment, processing, use, destruction, recycling, recovery, pre-processing, co-processing, utilization, disposal of the hazardous wastes shall not be permitted to the contractor implementing project activities. However, contractor may reuse and dispose only construction and demolition waste, other non-hazardous waste.
- Contractor shall maintain a maintain records of hazardous and other wastes generation, reuse (only non-hazardous waste), sale and dispose. Record book (in a passbook issued by the State Pollution Control Board) shall contain name and address of purchaser, area of dispose with date wise quantity.
- The contractor shall not store any kind of hazardous and other wastes for more than ninety days and shall maintain a record of sale, transfer, storage, reuse (only non-hazardous waste) and disposed quantity.
- Contractor shall ensure proper packaging and leveling (as per Form 8) of all hazardous and other wastes in a manner suitable for safe handling, storage and transport. The label shall be of non-washable material, weather proof and easily visible.
- The contractor shall provide the transporter with the relevant information in Form 9, regarding the hazardous nature of the wastes and measures to be taken in case of an emergency.
- In case of transportation of hazardous and other waste for final disposal to a facility existing in a State other than the State where the waste is generated, the contractor shall obtain 'No Objection Certificate' from the State Pollution Control Board of both the States.
- In case of transportation of hazardous and other waste, the responsibility of safe transport shall be either of the sender (contractor) or the receiver whosoever arranges the transport. This responsibility should be clearly indicated in the manifest.
- The authorization for transport from the concerned State Pollution Control Board shall be obtained either by the sender (contractor) or the receiver on whose behalf the transport is being arranged.
- Where an accident occurs at the facility of the contractor handling hazardous or other wastes or during transportation, the contractor shall immediately intimate the State Pollution Control Board through telephone, e-mail about the accident and subsequently send a report in Form 11.
- The contractor and receiver of the disposal facility shall be liable for all damages caused to the environment or third party due to improper handling and management of the hazardous and other waste.

7.3.3 Desilted Waste Management Plan

Total 19,67 Km. stretch of Mundeswari river (including 430 meters of undivided Damodar river) will be desilted up to a depth of 2 meter and 150 m width. Proposed desilted Length, Depth and Width of all 41 drainage channel is given in Annexure- 7. Estimated quantity of excavated materials to be generated due to desilting estimated to be 1,17,57,929 Cum. As per the disposal plan of desilted material will be utilized for road construction works, building construction and filling of the low-lying areas. Desilted material will temporarily be stored in alongside available set-back zone. There are approx. 150 – 250 meter wide setback zone available alongside of Mundeswari river, Madaria and Roner khal. Desilted material of Mundeswari river is mainly sand in nature which are currently being excavated by almost 8 local sand miners. This sand material is suitable for filling as well as construction purpose.

Testing carried out by RRI mention non-presence of any mine or city, from where chances of disposal or accumulation of toxic or heavy metals are more on vacant land, in nearby areas of Mundeswari river. Natural moisture contents of samples indicate medium to stiff consistency; which represent similar feature of older alluvium (distinctly different to the grey Gangetic alluvium) of the other Rath plain (parts of Birbhum, Bankura, Bardhhaman, Hooghly and West Medinipur) sites. Finally, RRI has recommended to safely use these silted materials without any further processing for embankment or road construction. Sieve analysis of silt from Mundeswari river is given in Annexure-15 (a).

In addition to that, soil testing of Mundeswari river and other drainage channel considered for desiltation also was carried out by engaging MoEF&CC and WBPCB approved laboratory- Report given in Annexure- 15(b). Heavy metal (Copper, Chromium, Zinc, Lead and Cadmium) concentration in sediment samples were found within Probable Effect Level (PEL)⁸. Copper and Cadmium concentration in all sampling location is recorded above Threshold Effect Level (TEL) but within PEL. Cadmium concentration at sampling location at Connecting point of Kamaria, Raner and Madaria khal (4.2 mg./ kg. dry) has just touched threshold PEL limit. Adverse biological effects would frequently occur only after crossing the PEL limit of 4.2 mg./ kg. for Cd. However, Zinc, Lead and Cadmium concentration, in river water sample collected from same location, was surprisingly below detectable limit (BDL) of <0.05, <0.05 and <0.01 mg/L respectively. As a confirmation measures, contractor is also given responsibility for carrying out sediment quality testing from each desilting river/ channel before commencement of desiltation work. Any such contaminated sediment if found after testing by contractor shall be disposed at WBPCB approved nearby TSDF site.

SPMU- WBMIFMP has explored various options for reutilization of desilted material. Discussion was initiated with Public Work Department (PWD), local sand owners, local community in identifying probable users of desilted material. Local sand owners and building & road contractor has shown their interest in purchasing sand material directly from desiltation site. Eventually they assured to make all arrangement for temporary stocking of desilted material in nearby area. They will arrange land for stocking of desilted material at their effort. Sand miners and construction contractor will negotiate with land owners for temporary stocking of desilted materials.

Finally, it was decided that, desilted material will either be stored temporary at set-back zone and transferred to designated places within 5 km. radius or directly transferred to designated places. Few Govt. land is available within 5 km. radius will be used for temporary storing of desilted material.

Local sand miners and civil contractor have shown interest for purchase of sand material directly from desilted sites. Sand miners/ civil contractors will evacuate desilted material directly from desilted site.

⁸ Heavy mental parameters were compared against US EPA standard for sediment quality in absence of any related national standard in India.

Sand material will also be re-used for construction of flood wall, armoring and concrete road over Damodar right embankment and re-construction of irrigation regulating structure and sluice gates proposed under WBMIFMP project. Desilted material will be used to backfill low lying area or to raise low lying nearby villages. IWD is in the process of earmarking low-lying Govt. land and low-lying villages require raising up. In case of temporary storage on Government land and disposal through backfilling of vacant low-lying Government land, it will be ensured that the land is identified and approved both by the SPMU- WBMIFMP and by the local government authority.

After fulfilling above three demands, excess desilted material will be stored in nearby area. It will be responsibility of desilting contractor to arrange land for temporarily storing of excess land. Contractor will negotiate with local person interested to store desilted material in his own land. Contractor will pay one time premium to land owner for storing sand material in his land.

Desilted material will be sold either by land owner or District Magistrate (DM) to designated users. Land owner will sell desilted material and pay royalty amount to DM or DM will directly sell it to different end users.

SPMU- WBMIFMP has already initiated discussion with Public Works Department (PWD) for re-using of desilted sand material in road construction by PWD. Possibility of use of desilted material in backfilling of road will be finalized immediate before excavation/ during excavation work in consultation with PWD.

Desilted material from other 41 drainage canal is mainly mixture of sand and clay. Entire quantity will be consumed by WBMIFM Project itself. It will be utilized mainly for embankment strengthening work proposed for 58.93 Km. long embankment of Damodar left & Right, Hurhura left, Upper & Lower Rampur left and Gaighata. Any excess material will be sold directly to local interested traders by excavating contractor. However, royalty amount will be deducted from contractor bill of payment.

Reutilization plan of generated desilted material is given in below table.

	Proposed Intervention	Quantity of Desilted Material (in Cum)	Temporary Stocking	Possible Re-use	Quantity Re-used
А.	Desiltation of 71,13,763 Mundeswari River		Alongside set- back zone (width varies between 150 to 250 m/	Re-use of sand in Construction of Flood wall, irrigation structure rehabilitation, armouring of DR	3%
	Desiltation of upstream	n of 3,53,930	3,53,930 alongside) Govt. land within	Filling of nearby low-lying area within 5 km radius	10%
	channel in undivided			Raising of nearby low-lying villages	10%
	Damodar			Direct Selling to local sand miners	57%
			Private vacant land (Providing compensation and making agreement)	Backfilling of upcoming and ongoing road project by PWD/ NHAI	20%
	Sub Total	74,67,693.13			100%
B.	Desiltation of Madaria Khal	35,96,509	Alongside set- back zone	Left Embankment Strengthening of Damodar river, Upper & Lower Rampur, Hurhura channel, and Damodar right and Gaighta for a stretch of 58.93 Km.	70%

Table 83: Re-utilization plan of desilted material

SN.	Proposed Intervention	Quantity of Desilted Material (in Cum)	Temporary Stocking	Possible Re-use	Quantity Re-used
	Desiltation of Roner Khal	6,48,188	Govt. land within 5 Km. radius	Filling of nearby low-lying area within 5 km radius	15%
	4 nos. Drainage Khal	19,307		Direct Selling to local people and trader	15%
	7 nos. Drainage Khal	14,554	Private vacant land (Providing		
	28 nos. Drainage Khal	11,678	compensation and making agreement)		
	Sub- Total	42,90,236			100%
	Total	1,17,57,929			100%

SPMU- WBMIFMP or implementing contractor shall considered following guidelines while preparing site specific utilization plan for disposal of desilted materials.

Guideline for Sediment Management:

The project intends to minimize siltation in the river by adopting desiltation of Mundeswarii river and other 41 drainage canal flowing in flood prone area of Howrah and Hooghly district. Desiltation involves the removal of deposits and their conveyance to some other point, while water storage is being maintained. While desilting, suitable measures would be taken to prevent deposition of the desilted silt in the natural channel where it is discharged. The following basic principles should be followed for silt management.

- Management of desilted material is made a part of the overall environment management plan of the project with exclusive focus on its disposal.
- Where justified, silt management actions must follow best practice to minimize damage to the environment / river morphology.
- Annual silt requirement for different users may be estimated and critically aggrading river reaches and their sections in the vicinity may be analyzed in their physical mode for supplementing.
- Natural rock or hard deposits located in the riverbed may act as riverbed controls and/or may increase aquatic habitat diversity. Care should be taken during desiltation of Mundeswari River not to dislodge any hard deposits and restrictions concerning natural rock deposits will have to be dealt case by case basis.
- Desilting close to river banks have a high potential to adversely impact the stability of those banks, especially when desilting occurs near the outside of sharp river bends. Bank erosion induced by such desilting can result in the loss of land, damages to man-made structures, and adverse impact to environmental resources. Therefore, no desilting will be allowed within a minimum of 60 m of the most upstream and downstream point of such banks.
- The modus operandi for disposal of desilted material should be finalized before carrying out desiltation. The methodology to be adopted should be clearly laid down before starting the desiltation work.
- Contractor shall formulate environmentally acceptable, practically possible disposal plan for desilted material and get it approved from SPMU before commencement of desiltation operation;
- Contractor shall obtain permission from local Gram Panchayat (GP) or local authority for temporary staking of desilted material in Govt. Land/ barren land/ fallow land. Contractor shall also make agreement with loan owner for temporary staking of desilted material;

- Negative impact on ecology and environment due to desilting may also be studied as per instruction from SPMU- WBMIFMP.
- Since it is very difficult to find lands for disposal of huge quantum of desilted material, therefore it should be ensured that all desilted material should be utilized for various purpose.
- Under no circumstances, disposal should create any contamination of water bodies, harmful to the flora and fauna existing adjacent to the disposal sites or disposed material should come back into the river again.
- Desilted material should not be used for filling up of wetlands and water bodies, as these are important for recharging the ground water and providing base flow in rivers during lean season.
- Post desiltation, sediment flux studies may be carried out. This shall be responsibility of SPMU-WBMIFMP to engage any other third-party river research agency to quantify the amount of silt likely to be deposited in future.

7.4 Generic Waste Management Plan

This section provides a generic waste management plan which may be used as a reference by the contractor to prepare a contract specific plan. In addition to the details presented in Table 84, the plans must provide basic information including: inventory of wastes to be generated (types, description and quantities), location and layout of the waste segregation and temporary storage area, test report of sediment/silt samples, etc.

Table 84: Waste Management Plan

	Activity	Site	Monitoring Bognongibility
Dro	ject Planning and Design Stage	Responsibility	Responsibility
1.	Preparation of guidelines for locating waste disposal sites for toxic and non-toxic wastes;		Sr. Environmental Expert at SPMU
2.	Identify existing landfill sites, if available, for disposal of toxic materials;	Expert at DPMU (in	
1.	In case no existence of landfill sites in the district, identification of landfill site located in nearby district by DPMU	consultation with APD)	
2.	Site specific plan should be prepared based on guideline provided at section 7.3- to minimise waste generation, its possible reuse, recycling and disposal;	Contractor	Sr. Environmental and Social safeguard specialist at the DPMU
3.	Identify the type of wastes as well as sources of waste during construction and suggest options for possible reuse;		level
4.	Obtaining required site-specific clearances from appropriate authorities.		
5.	Waste disposal plan should be a part of the bid document as special condition of contract which should be abided by the contractor.		
Pre	-Construction Stage		
1.	Identify the activities during construction, that have the potential to generate waste and work out measures for the same in the construction schedule to be submitted to the DPMU;	Contractor	Arrangements will be verified by the Sr. Environmental
2.	Identifying the location for disposal of non-toxic wastes in consultation with the local GP / dept. authorities. Priority should be given to existing waste disposal sites, if available.		Safeguard Specialist at DPMU level.
3.	The contractor shall implement safe and environmentally sound management practice for handling of hazardous and other wastes.		
4.	The hazardous and other wastes generated at any of project site shall be sent or sold to an authorised actual user or shall be disposed of in an authorised disposal facility.		
5.	Disposal of any toxic materials shall be in nearby existing landfill sites located at P. SSutahata Dist Purba Midnapore, Haldia-		

	Activity	Site Responsibility	Monitoring Responsibility
	 721 635 (W.B.)⁹ complying with Hazardous and other Wastes (Management and Transboundary Movement) Rules, 2015. Obtaining No-objection Certificate (NOC) from the land owner / community prior to disposal of construction and demolition wastes in the private / community land; Orientation of workers, supervisors and other persons associated with construction work on waste management principles, waste disposal mechanism, safety and security measures during waste disposal, management of disposal sites etc. 		
	Construction & Post Construction Phase		
2	 Either reuse, recycle or dispose the waste generated during construction depending upon the nature of waste; The reuse of waste shall be carried out by the contractor only after carrying out the specific tests and ascertaining the quality of the waste materials used and getting the same approved by the West Bengal Pollution Control Board (WBPCB); The contractor shall adopt required precautions while reusing wastes for construction; In case of filling of low-lying areas with the generated construction wastes, it needs to be ensured that the level of filling site matches with the surrounding areas; In cases where low lying area is used for filling with the generated non-toxic wastes, care should be taken that these low-lying areas are not part of water bodies; 	Contractor	The waste management practices adopted by the Contractor, including the management of wastes at construction camps shall be reviewed Jr. Environmental Safeguard specialist at DPMU level. He/she should submit periodic report to the SPMU on the progress and status of waste management as per the approved plan.
]	Post Construction Phase		
1	 Hand over the site after cleaning and clearing the site of all debris/wastes to the designated authority at the DPMU level and obtaining the handover certificate; In case of disposal of wastes on private land, certificate of Completion of Reclamation is to be obtained by the Contractor from the landowner that the land is restored to his satisfaction. Suitable species may be planted in the waste disposal site. 	Contractor	Handover certificate and completion certificate should be placed before DPMU for settlement of dues.

⁹ Source: <u>http://cpcbenvis.nic.in/tsdf.html#</u>

7.5 Labour Influx and Construction Workers' Camp Management Plan

During implementation phase, worker population is likely to influx in the project area. Management of this labour influx and of issues related to the labour campsite are a critical part of environmental and social management of the project. To address the probable impact due to labour influx, and establishment of labour / workers camp, a detail camp management plan is prepared to minimise and mitigate the environment and social impact.

For each construction contract, within 30 days of the appointed date, the contractor is required to prepare and submit a "Labour Influx and Construction Workers' Camp Management Plan" to the Sr. Environmental Expert at SPMU / DPMU level (as one activity may be packaged as one or as multiple contracts). The Contractor's obligation to provide and maintain these facilities and undertake these activities must be included in contract document.

These Plans spells out specific measures that will be undertaken to control degradation of the surrounding landscape due to the location and operation of the proposed construction camp and will minimize the impact on the local community. The Plans will include elements such as details on living condition and ancillary facilities, worker codes of conduct, training programs on HIV/AIDS, etc.

The key elements that will enable the preparation of the Labour Influx and Construction Workers' Camp Management Plan are:

- 1. List of key environmental and social aspects to be considered for preparation of a Labor Influx and Construction Workers' Camp Management Plan;
- 2. Guidelines for locating construction workers' campsites;
- 3. Labour Influx and Construction Workers' Camp Management Plan.

7.5.1 Workers' Camp Management Plan

The key environmental aspects to be considered for preparation of a Labour Influx and Construction Workers' Camp Management Plan include:

- 1. Sufficient supply of potable water to camps and working sites. If the drinking water is obtained from the intermittent public water supply then storage tanks must be provided;
- 2. Adequate washing and bathing facility must be provided in clean and drained condition;
- 3. Adequate sanitary facilities may be provided within camp. The place must be cleaned daily and kept in strict sanitary condition. Separate latrine must be provided for women;
- 4. Collection of camp wastes and its disposal should be carried out regularly;
- 5. The contractor must ensure that there is proper drainage system to avoid creation of stagnant water bodies;
- 6. Periodic health check-ups should be conducted for the camp workers. These activities should be conducted in consultation with the local health institutions / State Public Health Department;
- 7. In every camp, first aid facility may be provided, ambulance must be provided to take injured or ill person to the nearest hospital;
- 8. Adequate supply of fuel in the form of kerosene or LPG should be provided to construction labours to avoid felling of trees for cooking and other household activities. No open fires will be allowed in camps;
- 9. The sites should be secured by temporary fencing which can be disposed-off during dismantling of the camp;
- 10. Proper lighting and cross ventilation must be provided;
- 11. Construction camps may be located away from forest areas, settlements, cultural heritage & historical sites and water bodies;
- 12. It should be ensured by the construction contractor that area of the construction camp be cleared of the debris and other wastes deposited on completion of construction. The land should be

restored back to its original form and condition as it was prior to the establishment of the construction camps.

- 13. Mandatory and repeated training and awareness raising for the workforce about refraining from unacceptable conduct toward local community members, specifically women;
- 14. Informing workers about national laws that make sexual harassment and gender-based violence a punishable offence which is prosecuted;
- 15. Introducing a Worker Code of Conduct as part of the employment contract including sanctions for non-compliance, manual scavenging, engagement with local residents, child labour engagement, discrimination, harassment of co-workers including women and those belonging to SC and STs and other minority social groups,
- 16. Contractors adopting a policy to cooperate with law enforcement agencies in investigating complaints about gender-based violence, child labour engagement etc.;
- 17. Training programs on HIV/AIDS and other communicable diseases for the workers & staff of contractor/s;
- 18. Grievance redressal mechanism at the camp level to resolve issues, if any arise among the workers or workers and the host community.

Additional measures that aim to reduce engagement of workers with the local community would be by providing workers with the opportunity to spend their time off away from the host community, where feasible with a small transport allowance, ideally allowing workers to regularly return for brief visits to their families, spouses and friends, or to visit nearby urban centres for recreation / entertainment. For workers who need to travel further it may be attractive to forego weekends off in exchange for longer breaks that would allow for such home leave travel.

While clear and decisive measures by the contractor are critically important, the effectiveness of these measures often depends on complementary actions by the DPIU/ DPMU. Those are typically focused on public administration and law enforcement, such as: (i) reinforcing local police in a remote setting, where services may not be sufficiently staffed or equipped to maintain public order after the influx, (ii) ensuring that complaints about gender-based violence are taken seriously by local law enforcement, which may be supported by (iii) deploying female officers to the project area, and (iv) participating in preventive training with workers to demonstrate the presence of government authority in the project area.

 Table 85: Selection of Sites for Construction Camp Establishment

	Avoidance		Preference
1.	Lands within 500 m of habitations;	1.	Waste land;
2.	Irrigated agricultural land;	2.	Lands belonging to owners who look upon the
3.	Lands belonging to small farmers;		temporary use as a source of income;
4.	Lands under village forests;	3.	Community lands or government land not used for
5.	Lands within 100 m of community water		beneficial purposes;
	bodies and water sources such as rivers;	4.	Private non-irrigated lands where the owner is
6.	Lands within 100 m of watercourses;		willing; and
7.	Low lying lands, marshy areas;	5.	Lands with an existing access road
8.	Lands supporting dense vegetation		
9.	Grazing lands and lands with tenure rights		
10.	Lands where there is no willingness of the		
	landowner to permit its use.		

Table 86: Camp Site Management Plan Activity			sibility	Monitoring and Supervision		
Dere	Constant for Store	Primary	Secondary			
	-Construction Stage Selection:	Contractor	DPMU	1. The suitable sites shall be		
1. 2.	Selection: Identify the site for construction camp in consultation with the individual owners in case of private lands and the Gram Panchayat / concerned Dept. in case of government lands. Preference should be given to uncultivated fallow land / government land during site selection; The camp site shall be identified and located not less than 500 meters from the local habitation / village. As the state is densely populated, it is expected that habitations are relatively close to each other. In such case, suitable site may be	Contractor	DPMU	 The suitable sites shall be selected and finalized in consultation with the Sr. Environmental and Social cum gender safeguard specialist of the SPMU. Verification of finalised site by the Jr. Environmental and Social cum gender safeguard specialist of the DPMU and approval for site camp construction. Arrangements will be 		
3.	selected considering the local land availability. In case, no government land / fallow and unutilised govt. land is available and where use of private land is the only alternative, necessary arrangements should be worked out with the private owner of the land for setting up of facilities during the construction. The arrangement should have both facility creation and site restoration			 verified by the Sr. Environmental and Social cum gender safeguard specialist of the SPMU to avoid future conflict. 4. The agreement, layout plan and site restoration plan documents shall be submitted to the Jr. 		
4.	(pre-construction stage) component. The contractor shall obtain documents highlighting arrangements made with the private land owner / local GP / concerned Govt. Dept. for land use for construction, i.e., (1) Written No- objection certificate; (2) Extent of land required and duration of the agreement; (3) Photograph of the site in original condition; (4) Details of site redevelopment after completion. A detailed layout plan should be prepared for the			 Submitted to the Jr. Environmental and Social cum gender safeguard specialist of the DPMU for verification by the Sr. Environmental and Social cum gender safeguard specialist of the SPMU 5. The plan shall be finalized or approved by the 		
6.	development of construction camp, indicating the various structures to be constructed including the temporary structures to be put up, site roads, drainage, lighting and other facilities etc. and should be submitted to the DPMU. A site restoration plan should also be prepared detailing the measures for restoration of the			respective APD at SPMU.		
7.	campsite after the completion of the construction works. It should be ensured that there is no use of hazardous construction materials such as Asbestos Containing Materials (ACM) in the construction of the camp.					
8.	Provision of free of cost temporary living in the camp site for all the workers employed by contractor for the total work period.					
Fac	ilities:	Contractor	DPMU	Periodic verification of facilities		
1. 2.	The camp should have adequate space for accommodating the workers. In case of women workers and families, the accommodation units should provide adequate privacy. The camp should have all common minimum required facilities like ventilation, bed / bed roll			by the Sr. Environmental safeguard specialist of the SPMU.		

Table 86: Camp Site Management Plan

Activity		Respon	sibility	Monitoring and Supervision		
		Primary	Secondary			
3.	for the workers, electricity supply, water supply, kitchen, separate toilet and bathrooms for ladies and gents, etc. Identification of potable drinking water source/s and seeking permission from local authority / GP for accessing the source. In case, potable drinking water source is not available in the vicinity, provision of water filter should be made in the camps to make water potable. Storage of drinking water should be made in cleaned / hygienic containers and should be placed at a distance of not less than 15m from any wastewater / sewage drain, toilet or other source					
	of pollution.					
 1. 2. 3. 4. 5. 6. 	giene and Sanitation: Suitable washing facility for clothes and utensils at the camp level, with mechanism for proper draining and disposal of waste water. Separate bathing facility for male and female workers in conveniently accessible locations and shall be kept in clean and hygienic conditions. Sanitary arrangements, latrines and urinals in every work place. The type of latrine chosen must be culturally appropriate / acceptable. The latrines must be suitable for use in shallow groundwater / flood prone areas. Separate toilet facility for male and female works with proper sign board in language that are understood by the workers along with picture. For 15-20 female and male workers, separate toilet provision should be made. The latrines and urinals shall be adequately lighted and hygienic condition shall be maintained (proper cleaning and sanitisation). Water shall be provided in or near the latrines and urinals (piped water or by storing water in drums).	Contractor	DPMU	Supervision by Sr Environmental safeguard specialist of the SPMU from time to time and submission o camp / site specific report to re APD of SPMU.		
	rangements for Waste Disposal:	Contractor	DPMU	Supervision by Jr Environmental safeguar		
1. 2.	Disposal of sanitary wastes and excreta shall be into septic tanks. Dry sanitation (toilet) facility shall be provided at flood prone area. Kitchen wastes (excluding solid waste) shall be disposed into soak pits. Wastewater from campsites will be discharged and disposed in a kitchen soak pit located at least 15 meters away from any waterbody.			specialist of the DPMU from time to time and submission o camp / site specific report to Sr Environmental safeguard specialist of the SPMU.		
3.	Capacity of the pit should be at least 1.3 times the maximum volume of wastewater discharged per day.					
4.	The bottom of the soak pit should be filled with coarse gravel and the sides shored up with board, etc. to prevent erosion and collapse of the soak pit.					
5.	Solid wastes generated in the construction site shall be reused if recyclable or disposed-off in land					
He	fill sites approved by local authority. alth Care Management:	Contractor	DPMU	Periodic supervision of health care measures like first-aid box		

Activity		Respor	sibility	Monitoring and Supervision	
Au	ivity	Primary	Secondary	Womtoring and Super vision	
 1. 2. 3. 4. 5. 6. 	Availability of first aid box / facilities with all recommended medicines / non-consumables in each construction site. An educated person in the camp site should be oriented on administering first aid treatment and the box should be placed under his/her command. Arrangement should be made by which she/he would be available at the time of requirement. In case of any eventuality which demand hospitalisation, transport facility should be provided using available project vehicle or immediate transportation through ambulance service to nearby health facility. Periodic visit by a qualified medical doctor (PHC/CHC/SDH etc.) to the campsite for health check-up of workers, at least once in 15 days. A register of all health problems must be maintained by the doctor and available at the campsite. Provision of health insurance of all workers for stipulated period of their engagement in			regular site visits by a qualified medical doctor, register of health problems, etc., by the Jr. Environmental safeguard expert at DPMU. Copy of health insurance certificate available with DPMU.	
Sto	construction sites. rage Facility:	Contractor	DPMU	Periodic supervision by the Sr.	
1.	Storage site within the camp should be at a minimum distance of 30 meter from the living area of the workers.	Contractor	Drmo	Environmental safeguard specialist at SPMU	
2.	Liquids like oil / fuel / lubricants etc. should be stored at a height from the ground level for which a brick-based platform with sand flooring should be prepared to avoid soil and water contamination due to spillage. Similarly, cement can be stored at a height from				
Oth	the ground level in a damp-proof area. her Safety and Security Measures	Contractor	DPMU	Verification of installation of	
	Provision of fire extinguishers / Fire-fighting arrangements at the camps. Each area shall be earmarked based on fire zone category (Fire zone- 1, 2 & 3). Arrangement shall be available at each facility like living area, material storage area, hazardous building. At least one fire lift and water storage tank shall also be provided at each camp site. Display of fire station number in prominent place for easy visibility. In case the campsite has a common kitchen facility, it must be ensured that the common kitchen (and any other kitchens in the campsite) is	Contractor	DIMO	fire-fighting instruments in the camp/s and periodic supervision by the Sr. Environmental safeguard expert at SPMU.	
4. Co	located at least 20 m away from the living area. Only LPG stoves are to be used. Use of fuelwood stoves shall not be permitted for use in camp site. Provision of identity cards to labourers and residents of construction camps.				
1. 2.	Construction camps shall be maintained free from litter and in hygienic condition. It should be kept free from spillage of oil, grease or bitumen.	Contractor	DPMU	Verification of construction sites from time to time by the Jr. Environmental safeguard expert at DPMU and submission of	

Act	tivity	-	nsibility	Monitoring and Supervision
		Primary	Secondary	
3.	Any spillage should be cleaned immediately to avoid pollution of soil, water stored or adjacent water bodies. Precautions need to be taken in construction camps are like (1) no leaching of oil and grease into water bodies or water sources, including canals take place; (2) non-disposal of wastewater into water bodies; (3) collection and appropriate disposal of solid wastes on regular basis; (4) hygienic condition of the toilet, its regular maintenance and keeping it clean and (5) availability of first-aid care provision in the camp, (6) display of emergency numbers (fire, police, ambulance, medical hospital etc,) in a common place visible to others.			verification report to Sr. Environmental Expert at SPMU for necessary action.
Pos	st-Construction Phase			
1. 2. 3.	At the completion of construction, all construction camp facilities shall be dismantled and removed from the site. The site shall be restored to a condition in no way inferior to the condition prior to commencement of the works. Various activities to be carried out for site restoration are like (1) cleaning / removal of oil and fuel contaminated soil and its disposal in approved waste disposal areas. (2) construction campsite shall be grassed and planted with trees as per the restoration design; (3) Sealing / filling up of soak pits and septic tanks; (4) disconnection of electricity supply; (5) disposal of all garbage in the disposal site only (site approved by local authority).	Contractor	DPMU	The restored site shall be inspected by the Sr. Environmental safeguard expert at SPMU and verified as per the initial restoration plan. DPMU should issue a clearance certificate before final settlement of claims.

7.5.2 *Gender based violence*

To minimize or restrict gender-based discrepancies / violence, contractor shall take following measures at camp site as well as work site.

- 1. Establishment of workers camp site at least 500 meter away from local habitation to reduce chances of human trafficking and harassment of local women; establish 24 hours security at each camp site to restrict entry of outsider within camp boundary;
- 2. Provide separate toilet for women workers
- 3. Mandatory and repeated training and awareness raising for the workforce about refraining from unacceptable conduct toward local community members, specifically women;
- 4. Informing workers about national laws that make sexual harassment and gender-based violence a punishable offence which is prosecuted;
- 5. Introducing a Worker Code of Conduct as part of the employment contract including sanctions for non-compliance, manual scavenging, engagement with local residents, child labour engagement, discrimination, harassment of co-workers including women and those belonging to SC and STs and other minority social groups,
- 6. Contractors adopting a policy to cooperate with law enforcement agencies in investigating complaints about gender-based violence, child labour engagement etc.;
- 7. Training programs on HIV/AIDS and other communicable diseases for the workers & staff of contractor/s;

7.6 Mitigation Measures and Management Plan for Construction Related Issues

Issues/	Mitigation Measures	Implementing	Supervising
Expected		Entity	and Monitoring
Impact	and here the target and the target		Entity
	and hygienic conditions		CDMU
Occupational Health and	Engage experienced contractor with requisite licenses and well-trained workers for the construction works.		SPMU
Safety (OHS) issues	Contractor having well established Occupational Health & Safety (OHS) Policy to guide the construction activities.	DPMU/ SPMU	SPMU
	Regular OHS trainings (Monthly) to construction staff. Organize Health camps periodically.	Contractor	DPMU
	The contractor will provide and enforce the use of appropriate personal protective equipment (PPE) such as safety boots, rain coats, hand gloves, earplugs and nose masks.	Contractor	DPIU
	The selected contractor will have adequate training in first aid to treat minor ailments.	DPMU/ SPMU	SPMU
	Provision of first aid facilities and emergency vehicle. However, major cases will be referred to the nearest hospital or health centre.		
	Obligatory insurance of contractor's staff and laborers against accidents.	Contractor	DPIU/ DPMU
	Contingency measures in case of accidents;	Contractor	DPIU/ DPMU
	Provision of healthcare and medical care services in case of sickness.	Contractor	DPIU
	Periodic health-check-ups (monthly) of all laborers employed at the project site;	Contractor	DPIU
	Provision of safe drinking water supply at the working places by the Contractor.	Contractor	DPIU
	of machinery and equipment		
Soil and water contamination with oil / grease	Restriction on repair of vehicles and equipment on working sites without impermeable top soil cover at the repairing site.	Contractor	DPIU
spills	Avoiding washing of vehicles near the canal or river.		
spins	Ensuring proper storage and disposal of used oil etc.;		
	Adoption of good housekeeping practices at workshop areas;		
	Avoiding waste oil spill into soil and adjoining water source;		
	Appropriate arrangements such as usage of concrete base and drip pans to avoid spills during fuelling/oil change.		
	Oil interception chamber shall be provided at waste water discharge point		
Procurement		<u> </u>	D D D CT
Procurement of construction material	The construction material shall be procured from authorized vendor having required permission as far as possible. If Contractor wishes to procure from other sources he shall obtain the lease agreement of the supplier.	Contractor	DPMU
Com atoms -4'			
Construction we Noise pollution	Use of PPEs such as earplugs and earmuffs by the workers; avoid night time activity.	Contractor	DPIU
Land degradation: soil	Temporary stacking in identified locations with preventive measures (covering, sprinkling water etc.)	Contractor	DPIU

Table 87: Construction Related Issues and Mitigation Measures

Issues/ Expected	Mitigation Measures	Implementing Entity	Supervising and Monitoring
Impact			Entity
erosion; pooling of water and drainage problem	Disposal of demolished / excavated materials, after reuse, as per the plan.	Contractor	DPIU/ DPMU
Soil contamination	No waste effluents will be released to the nearby canal/ river.	Contractor	DPIU/ DPMU
Residual wastes; construction		Contractor	DPIU
material waste	Plastic (HDPD, plastic) and metal waste shall be collected and stored separately and sold to authorised recycler	Contractor	DPIU
Accident risks during	Provision of PPEs; Provision of first aid kits and emergency vehicle.	Contractor	DPIU/ DPMU
construction including demolition and welding operation	Contractor shall ensure use of PPEs by all workers specially during demolition and welding operation.	Contractor	DPIU
Loss of top soil	Top soil shall be preserved and reused in turfing activities. If excess, shall be distributed to farmers for using in the agricultural lands after quality test.	Contractor/ DPIU	DPMU
Stripping, stocking of	Storing of excavated material on agricultural field shall be avoided to the extent possible;	Contractor	DPIU
construction material on agricultural field	Tarpaulin lining shall be provided to arrest any kind of leaching from stored excavated material on agricultural	Contractor	DPIU/ DPMU
may cause damage to top soil of agricultural field	Safe temporary access routes will be provided for community members to access their farms during the construction period.	Contractor	DPIU
	For those whose farming land will be affected by the construction works, will be compensated;	Contractor	DPIU/ DPMU
Use of water for	construction and consumption		
Conflict with local water demand	The contractor has to make his own arrangements for meeting water required for construction ensuring that water availability and supply to nearby communities remain unaffected. While river water can be used for construction works, for consumptive use, there will be dependency on available local resources. Required measures should be taken in consultation with local people / GP for using available water sources for consumptive use.	Contractor	DPIU
	ng and transport of hazardous materials		
Work safety and human health risks	Provision of double containment for storage of hazardous material (if any).	Contractor	DPMU
Work site sanita	tion		
Unhygienic construction site environment may have health	Provide waste bins on site for collection and disposal of plastic waste, cans and food waste. These bins shall be frequently emptied at approved dump sites. Regularly remove and dispose construction waste such as metal scrap, wood chippings, rubber seals, nails, etc. for disposal at approved dumpsites.	Contractor	DPIU

Issues/	Mitigation Measures	Implementing	Supervising
Expected Impact		Entity	and Monitoring Entity
Imput	Provide temporary toilet facilities at the construction sites for use by the construction workers. The workers will be educated against open defecation or "free range" defecation.		
	Potable water shall be provided to workers at all time. Appropriately and immediately cover trenches and/or excavations after they have served their purpose to prevent accidents and collection of stagnant water which could serve as a breeding ground for disease causing vectors.		
Environmental	lamage during flood		
Environmental damage from accidental	Find alternative material handling sites that is located above flood plain, if possible.	Contractor	DPIU/ DPMU
release of toxic, infectious, or otherwise harmful material from construction site	Maintain design features, such as drainage structures, during construction and operation. Avoid constructing sanitation or other facilities that will use and store harmful materials at flood-prone areas. Chose dry sanitation options or closed disposal systems, instead of wet ones such as septic tanks or detention ponds		
during flooding			
Operation and n	novement of machinery and equipment including DG se	t	
Deterioration of air quality due to exhaust gases and dust emissions	Ensure that excavators, tractors and other machinery hired for excavation and land levelling and development works are in good condition and are well serviced, and the operators are experienced and well trained. Good conditioned and well-maintained equipment will reduce frequent breakdowns, noise nuisance and smoke emissions which could affect the operators' and other workers' health and safety.	Contractor	DPIU
	Proper engine tuning of machinery/equipment/ transport vehicle to avoid the exhaust emissions;	Contractor	DPIU
	Water sprinkling at dust prone areas particularly at work sites near the communities.	Contractor	DPIU
Noise from vehicles,	All vehicles and machineries should have a valid Pollution Under Control (PUC) certificate.	Contractor	DPIU/ DPMU
compaction rollers, concrete mixers and	Use of noise reduction devices; Regular inspection, maintenance and lubrication of the construction vehicle and equipment.	Contractor	DPIU
construction	Use of muffles (silencers) in vehicles to minimize noise;	Contractor	DPIU
equipment	Avoid night time traffic particularly near communities.	Contractor	DPIU
Chance of	of construction material Material transport in closed containers or covered with	Contractor	DPIU
accidents	canvas (Tarpaulin) sheets. Restrict vehicle speeds to 30km/h near habitations / settlements	Contractor	DITO
Damage to access roads/ infrastructure	Restore any damaged infrastructure to its pervious stage Regular repair of damaged roads throughout the construction period.	Contractor	DPIU/ DPMU
Accident risks	Public consultation to maintain community integrity and social links; Public awareness campaigns through displaying sign board at site and haulage routes; The contractor will use warning signs at vantage points to indicate ongoing works. The contractor will guard all	Contractor	DPIU

Issues/ Expected	Mitigation Measures	Implementing Entity	Supervising and Monitoring
Impact		•	Entity
	construction site including canals and drains with caution tapes.		
	Restriction on movement of machinery on the designated		
	haulage routes for transportation of materials;		
	The contractor will ensure that all haulage trucks comply		
	with the approved speed limit of 30km/hr within the		
	communities along the haulage road;		
	The contractor will adjust haul times to ensure trucks do not move to the communities during mornings when		
	school children may be crossing the road to school and		
	during closing time.		
	The contractor will enforce proper security at the project		
	site during works to limit entry of unauthorized persons,		
	non- working persons, particularly children to the project site;		
	Adequate signage to manage traffic at sites, haulage and		
	access roads;		
	pacts and traffic issues, Obstruction of access ways to cor		
Mobility	New roads provided in the designs will be constructed first	Contractor	DPIU/ DPMU
inconvenience to the local	to serve as alternative roads for the transport of materials obtained in-situ. This will ease pressure on existing		
community	community roads.		
e o mana mag	Safe alternative access routes shall be provided for access		
	ways that are obstructed/ destroyed during construction		
	works.		
	Provide sirens in vehicles to avoid any collision with	Contractor	DPIU
	human/animals Sign posts will be erected at vantage points to manage	Contractor	DPIU
	traffic, guide community members through safe	Contractor	DITO
	alternative access ways during construction works.		
	Repair and maintain damaged sections of the road located	Contractor	DPIU/ DPMU
	at project site throughout the construction period.	~	
	The contractor will ensure that all haulage trucks	Contractor	DPIU
	hired/contracted are in good condition to prevent breakdowns on roads.		
	Not allowing parking of the vehicle in areas which may	Contractor	DPIU
	create inconvenience in mobility such as blind turning		
	point or meeting point of village road with the		
	embankment.		
Chance of	While excepting or dismontling any structure if any	Contractor/	DPMU/ SPMU
finding	While excavating or dismantling any structure, if any fossils, coins, articles of value / antiquity and remains of	DPIU	Drivito/ Srivito
Archaeological	archaeological interest discovered on the site shall be the	2110	
property	property of the Government and shall be dealt with as per		
	the provisions of the relevant legislation.		
	The Contractor shall take reasonable precautions to		
	prevent his workforce or any other persons from damaging or removing any such articles. If any articles found shall		
	be brought to the notice of the concerned DPMU official		
	and shall seek the direction of ASI before contractor		
	recommencing the work.		

Chapter 8: Tribal People's Plans (TPP)

On the basis of the SIA and free, prior and informed consultation conducted as part of the process, a Tribal Peoples Plan (TPP) is prepared which is applicable to each project site as per the requirements under OP 4.10. The TPP will be applicable for the sub-projects / activities, depending upon the prevalence of ST people in the identified working sites. It is to note that concentration of STs in the identified project locations is about 0.8 percent and, in many locations, their presence is not ascertained during SIA study.

8.1 Introduction

The term "Indigenous Peoples" is used in a generic sense to refer to a distinct, vulnerable, social and cultural group possessing the following characteristics in varying degrees:

- i. Self-identification as members of a distinct indigenous cultural group and recognition of this identity by others;
- ii. Collective attachment to geographically distinct habitats or ancestral territories in the project area and to the natural resources in these habitats and territories
- iii. Customary cultural, economic, social, or political institutions that are separate from those of the dominant society and culture; and
- iv. An indigenous language, often different from the official language of the country or region.

The Indigenous People (IPs) in India are categorized as tribal who often become vulnerable in development projects because of their cultural autonomy which is usually undermined and also because this group endure specific disadvantages in terms of social indicators of quality of life, economic status and usually as subject of social exclusion.

8.2 ST Population in Project Locations

The SIA and RAP study reveals that the presence of tribal household is marginal with 0.84 percent in the identified project locations. Of the total tribal households, 94.7 percent are in Damodar left and remaining in upper Rampur. No tribal household is observed in the identified working zone in Damodar right and Hurhura left. Number of tribal households and their presence in different project locations are presented in the table.

Project Sites	SC		ST		Other		Total	
	No.	Percent	No.	Percent	No.	Percent	No.	Percent
Damodar Left	417	34.43	18	1.49	776	64.08	1211	53.75
Damodar Right	90	23.87	0	0.00	287	76.13	377	16.73
Hurhura Left	193	51.19	0	0.00	184	48.81	377	16.73
Upper Rampur Left	61	21.18	1	0.35	226	78.47	288	12.78
Total	761	33.78	19	0.84	1473	65.38	2253	100.00

Table 88: Social Categories of the Affected Households

8.3 Economic Condition of Tribal

All the tribal households reported to have in low income bracket, ranging between Rs.50,000 to Rs.2,00,000/-. Of the total tribal households, 53.3 percent are in the average annual income bracket of less than 50,000.00 whereas, 26.7 percent are in the average income level of Rs.50,000/- to Rs.1,00,000/-. Remaining 20.0 percent are in the income category of Rs.1,00,000/- to Rs.2,00,000/-. Average annual income of the tribal families in presented in the table.

14010 09.11	0	000	>=50	000 & 0000	>=100)000 & 0000	>=200)000 & 0000		000 & 0000	>=4	00000	Т	otal
	No.		No.		No.		No.		No.		No.		No.	
						Dan	nodar I	.eft						
SC	156	37.6	175	36.0	33	24.6	8	17.4	1	14.3	1	8.3	374	34.0
ST	8	1.9	3	0.6	3	2.2	0	0.0	0	0.0	0	0.0	14	1.3
OBC	27	6.5	41	8.4	15	11.2	4	8.7	0	0.0	0	0.0	87	7.9
General	224	54.0	267	54.9	83	61.9	34	73.9	6	85.7	11	91.7	625	56.8
Total	415	100.0	486	100.0	134	100.0	46	100.0	7	100.0	12	100.0	1100	100.0
							odar R	_						
SC	34	31.2	40	25.5	12	20.3	1	5.0	0	0.0	0	0.0	87	24.4
OBC	7	6.4	10	6.4	6	10.2	2	10.0	0	0.0	0	0.0	25	7.0
General	68	62.4	107	68.2	41	69.5	17	85.0	4	100.0	7	100.0	244	68.5
Total	109	100.0	157	100.0	59	100.0	20	100.0	4	100.0	7	100.0	356	100.0
							hura L		-					
SC	99	63.5	64	48.5	4	14.8	3	27.3	2	50.0	1	25.0	173	51.8
OBC	4	2.6	8	6.1	2	7.4	0	0.0	0	0.0	0	0.0	14	4.2
General	53	34.0	60	45.5	21	77.8	8	72.7	2	50.0	3	75.0	147	44.0
Total	156	100.0	132	100.0	27	100.0	11	100.0	4	100.0	4	100.0	334	100.0
0.0	20	20.0	17	10.1	0	Upper			0	0.0	0	0.0	5 4	01.7
SC	28	28.0	17	18.1	8	21.6	1	8.3	0	0.0	0	0.0	54	21.7
ST	0	0.0	1	1.1	0	0.0	0	0.0	0	0.0	0	0.0	1	0.4
OBC General	17 55	17.0 55.0	18 58	19.1 61.7	4 25	10.8 67.6	1	8.3 83.3	1	25.0 75.0	2	0.0 100.0	41 153	16.5 61.4
Total	<u> </u>	100.0	94	100.0	23 37	100.0	10	85.5 100.0	3	100.0	2	100.0	249	100.0
Total	100	100.0	94	100.0	57		Total	100.0	4	100.0	4	100.0	249	100.0
SC	317	40.6	296	34.1	57	22.2	10tal	14.6	3	15.8	2	8.0	688	33.7
ST	8	1.0	4	0.5	3	1.2	0	0.0	0	0.0	0	0.0	15	0.7
OBC	55	7.1	77	8.9	27	10.5	7	7.9	1	5.3	0	0.0	167	8.2
General	400	51.3	492	56.6	170	66.1	69	77.5	15	78.9	23	92.0	1169	57.3
Total	780	100.0	869	100.0	257	100.0	89	100.0	19	100.0	25	100.0	2039	100.0
I Cull	100	1 1					1 1			10050				1 1 1

Table 89: Average Income by Social Categories in Project Locations

Note: Income level data is available for 2039 households out of total 2253 total affected households.

Average annual income by social categories reveals that higher percentage of SC and general category people are in most of the income slabs due to their higher prevalence in the locality in comparison to ST households. Distribution of households by their social category in different income slabs are presented in the table.

8.4 **Objective of TPP**

The overall objective of the TPP is to give special attention and focus to the tribal issues and concern during the implementation of the project. Specific objectives of the TPP are to ensure that;

- 1. The tribal populations, based on their project location specific existence, are adequately consulted by the project;
- 2. Tribal take part in the entire process of preparation, implementation and monitoring of project activities;
- 3. Project benefits are equally accessible to the tribal living in the project area; they are provided with special assistance as per prevailing laws and policies to minimize further social and economic imbalances;
- 4. Developing an institutional and implementation arrangements as well as capacity building measures for the implementation of the TPP, associated disclosure mechanisms and addressing any grievances; and
- 5. Monitoring and reporting arrangements, including grievance redressal mechanism.

The SIA study reveals that the project locations does not fall in to scheduled areas and existence of tribal families are "dispersed" in nature. However, the project will adopt inclusion and equity strategy to ensure that the tribal people are benefitted from the project interventions.

8.5 **Key Principles of Tribal Inclusion**

The project will follow below mentioned principles to ensure that tribal development issues are amicably addressed within the scope of the project and in line with the tribal development principles of the government.

- 1. Proactive initiatives for convergence with tribal development schemes of Government, based on the feasibility;
- 2. Equal opportunity to dispersed tribal (living in a mixed community) for accessing project benefits, as per the plan for beneficiary coverage;
- 3. Ensuring greater participation of tribal community in activities / sub-activities taken up under each component / sub-components of the project;
- 4. Taking measures, adhering to the scope of the project, to build the capacity of tribal farmers in agricultural technologies, marketing, institution management etc., as per the project requirements;
- 5. Monitoring of actions taken under the project for inclusion of tribal by project component / subcomponents and initiating corrective measures accordingly;

8.6 **Inclusion of Tribal in Project Activities**

As irrigation and flood management activities are equally beneficial for both tribal and non-tribal, certain activities which need exclusive focus for tribal inclusion and having the potential of benefitting the tribal families directly are discussed in following sections. The project will take inclusion strategy, focusing appropriate inclusion and representation of tribal in project locations and their active association in project interventions. The inclusion strategy to be followed is presented below.

Tribal Encroacher and Squatters: The SIA study identify insignificant presence of tribal families near the identified working zones. However, the project will take all required measures to ensure that their interest is fully protected during project execution. If no other alternative is available and their eviction is highly essential from the identified work zones, they should be compensated appropriately as per the entitlement provisions of the Government. Government will take all required measures to ensure that their entitlements are addressed and their livelihood is restored through schematic convergence and related measures.

Temporary Acquisition / Use of Tribal Holdings: In no case, project will acquire or use cultivated agricultural land, own by tribal or their association as a legal / registered share cropped. In certain activities, such as temporary stocking of desilted materials, placing of machineries, construction of haul roads, setting up of work camps etc. the land under the possession of tribal families should not be used.

Compensation for Damage to Standing Crop: Because of the project activities, if any damage occurs to the standing crop, grown by tribal family in his/her legal land or share cropped land, project will compensate the tribal family for the extent of damage caused due to project activity in consultation with the Agriculture / Horticulture Department.

Compensation for Residential / Non-Residential Structures: The Government of West Bengal has taken a policy decision to compensate all encroachers and squatters, treating them equally, irrespective of the size of the structure. The replacement cost of the structures, to be affected due to project intervention, will be compensated as per the provision of Gitanjali scheme of govt. of west Bengal. However, if government wishes, additional assistance may be provided to the tribal families who are likely to be affected due to project works.

Work Participation: Any person from tribal family, interested to work as a skilled / unskilled / semiskilled labour / worker, should be given priority in work engagements.

Providing subsidy for area expansion and planting material to promote less water consuming fruits and vegetables: The project will take an inclusive approach and will give priority to ensure that interested tribal farmers access these benefits. Subsidy norms applicable to tribal, at par with other schemes and schematic provisions should be adhered to in finalising subsidy component. The tribal farmers should be educated on the benefit of horticultural crops and expansion of its area in terms of economic return and allied benefits.

Providing subsidy for construction of Shade-net house: During finalisation of farmers to access subsidy for construction of shade net houses, tribal families of the area would be consulted and their interest would be taken care. The subsidy norms, normally applicable for the tribal would be considered for the construction of shade net houses. The tribal families would be given required training on protected cultivation and crop management in shade nets.

Providing subsidy for infrastructure development for promotion of vermi compost, protected cultivation and post-harvest infrastructure: The project will ensure that tribal families are educated and mobilised to avail the benefit of such project measures. The subsidy norms, as stipulated by the government for the tribal beneficiaries will be adhered to. In case of group approach, it will be ensured that the tribal families, who are member of such groups should have equal access to the benefits.

Construction of aggregation centre / pack house for temporary / intermediate storage of farm produces: While construction of such infrastructure on tribal owned land should be avoided, emphasis would be given to ensure their accessibility to the facility and services. In the aggregation and product packaging, FPOs should ensure that produces of tribal also equally treated and storage house is also accessed and utilised by them.

Transport subsidy to each FPC for procurement of motorized van: The FPCs will give equal opportunity to use the transportation means for the transportation of commodities grown / produced by the tribal families who are the members of the FPCs. The local FPCs will be encouraged to include left out tribal farmers in the FPCs following the group norm and inclusion procedures.

Providing cages with appurtenant to SHG/ FPGs: Tribal women SHGs/ FPGs (SHGs / FPGs having more than 50.0 % tribal member) / would be given priority in cage culture and appropriate training and orientation would be given to them on different aspects of managing cage culture.

Providing fish seed, fish feed etc. to SHG / FPGs as onetime sustenance support: Tribal women SHGs/ FPGs (SHGs / FPGs having more than 50.0 % tribal member) / would be given priority and appropriate training and orientation would be given to them on fishery and aquaculture.

Capacity Building: The project will take all required measures to develop the capacity of the tribal farmers in different project framed activities, such as water management, crop planning and diversification, agricultural technology, aquaculture, management of pressurised irrigation system, post-harvest management etc. It will be supportive to the tribal farmers to have enhanced knowledge on these aspects and helping them to adopt such practices. Apart from training and orientation, hand holding and escorting support would also be provided to the tribal farmers on these aspects for enhanced adoption.

8.7 Implementation Arrangement

The overall responsibility of the implementation of the TPP rests with the SPMU. The social and gender expert at the DPMU level will be responsible to see that TPP is implemented and inclusion criteria are met in project activities. Detail inclusion plan by project location and activity will be prepared by the social and gender expert at the DPMU level and will monitor accordingly. The Social and Gender expert at the SPMU will also conduct periodic monitoring and evaluation. Disaggregated data by beneficiary coverage, worker engagement, compensation disbursement etc. will be prepared reflecting percentage coverage of STs in different activities, apart from women participation. The PMC will also conduct periodic monitoring and supervised by the Social and Gender Development Expert at the SPMU level. A competent person with a long experience in Bank safeguard

policies will be hired as the Safeguard Coordinator who will ensure a full compliance of all actions taken at the central as well as village levels, and supervise the third-party service provider. A tribal capacity development plan will also be prepared, based on the identified needs and capacity building measures will be initiated by the experts at the DPMU level.

8.8 Monitoring and Evaluation

Throughout the implementation of the project, the PMC along with the social and gender experts of SPMU and DPMU will monitor the project compliance with Bank safeguard policies. The social expert of PMC will visit on a monthly basis to project locations and discuss with the affected tribal households and project beneficiaries and those who do not directly receive project benefits. Upon the completion of a TPP, the IWD, under the assistance of the concerned expert of the PMU, will carry out an TPP completion assessment to confirm that all measures under this TPP have been fully implemented and that the negative impacts on tribal communities have been adequately addressed. The project MIS will collect key data on TPP such as the presence and absence of tribal community in the command areas of respective irrigation system, the number of tribal population and their name of ethnicity, enrolment of tribal in different project activities etc.

Chapter 9: Pest Management Plan

The project interventions on improved irrigation may lead to agricultural intensification and associated use of agro-chemicals such as pesticides and fertilizers. In order to minimise the level of impact, the project will promote Integrated Pest and Nutrient Management (IPNM) sensitizing farmers and educating them on scientific application of fertilizer and pesticides along with the application of organic farming methods. Effective implementation of IPNM practices will reduce the risk of water pollution through leaching of chemicals from farmlands to water sources, both surface and sub-surface. This section discusses about Pest Management Plan (PMP) in line with the project activities. All the project framed activities do not give rise to requirement for PMP. There are specific agricultural promotion activities that requires pest management plan such as crop diversification. It is worth mentioning that use of pesticides, including WHO enlisted pesticides of category 1a, 1b and II are already identified in different project sites and has been a practice of the farmers. The use of pesticides is already in a higher stage but its management is essential as a part of environment and health improvement measures.

The project intends to adopted appropriate strategies to minimize the environmental impact of pesticides and promotion of IPM in project locations. IPM combines different approach to control the pests, minimize the economic loss and protect the environment. While the importance of chemical pesticides in controlling pests and its use by the farmers cannot be fully denied, better management approach can be promoted to ensure that its adverse impact on the environment is minimized. IPM is a broad ecological approach of pest control (insects, diseases, weeds, rodents etc.) employing different appropriate and suitable methods and techniques in an integrated manner to keep pest population below Economic Threshold Level (ETL) and also reduces the residual effects of chemicals on both plants and animals. The project will adopt Integrated Pest Management (IPM) as the key strategy to combat pests and diseases in the project and regulate its environmental impact. However, appropriate strategy to be adopted for its promotion among the farmers like sensitization on environment, awareness on environmental impact of indiscriminate use of pesticides, educating farmers on restricted and banned pesticides, regular orientation training and follow up, providing hand holding / field guidance and monitoring the implementation of IPM.

9.1 The World Bank Operational Guidelines

The World Bank & IFC pesticide guidelines aims to ensure that;

- 1. It should have negligible adverse human health effects
- 2. Should be effective against target pests and minimal effect on non-target species
- 3. Development of pest resistance to be kept in view
- 4. Public health pesticides must be safe for inhabitants and animals
- 5. Integrated pesticide management specifically identifies the following as the key in pest control.
- 6. A categorical preference for bio control methods along with institutional and capacity building for the same.
- 7. Reducing reliance on synthetic chemical pesticides and only if approved by IPM approach.
- 8. Does not permit under any circumstance the use IA, IB and II classified pesticides (WHO Classified).
- 9. Recommends the use of Participatory IPM along with specific investment components for the same.
- 10. Permits WHO enlisted category III type chemicals as a part of the IPM strategy.

9.2 Objectives of IPM Plan

The objective of IPM Plan is to promote and support safe, effective and environmentally sound pest management under the project. Along with regulating the use of synthetic pesticides (based on prescribed doses and type of pesticides to be used), the objective of IPM is to promote the use of biological and environmental control methods and the reduction in reliance on synthetic chemical pesticides. Promotion of IPM is objectively driven to achieve the followings.

- 1. Minimize crop loss, augment farm production with scientific application of synthetic pesticides;
- 2. Reduce environmental pollution caused due to the application of synthetic pesticides;
- 3. Introduction and adoption of biological and cultural methods and managing pests below ETL;
- 4. Reduction in health hazards arising due to chemical pesticides during handling;
- 5. Minimizing pesticide residues through the application of appropriate doses;
- 6. Promotion of bio pesticides

9.3 Salient Features of the Project Approach

- 1. Popularising IPM approach among farming community through demonstration, awareness, training and exposure;
- 2. Organising regular pest surveillance and monitoring to assess pest/disease situation and study agro-eco-system to advise timely IPM control measures in a convergence mode;
- 3. Encourage farmers to rear biological control agents for their field use and conservation of naturally occurring biological control agents for control of crop pests;
- 4. Promoting use of bio-pesticides, neem based pesticides, bacillus based bio-pesticides, insect pathogen as alternative to chemical pesticides;
- 5. To play a catalytic role in transfer of innovative IPM skills/methods/ techniques to farmers through extension services, training and awareness.
- 6. Issuing insect-pest and disease related information and control measures to farmers.

9.4 Integrated Pest Management Approach

Alternative pest control strategies such as IPM that deploys a combination of different control measures such as cultural control, use of resistant genotype, physical and mechanical control, and rational use of pesticide would reduce the number and amount of pesticide applications. Sensitization, awareness and extension support would educate and encourage farmers to adopt the innovative IPM strategies that would be key to reduce the harmful impact of pesticides on life and environment.

SN	Standard Pest Control Measures	Integrated Pest Management					
1	Use of synthetic pesticides is common and widespread	More knowledge intensive					
2	Less emphasis on preventive approach	Emphasis on prevention of pest problems					
3	More reactive to pest outbreaks	Systematic approach for long-term pest control					
4	Pesticide application is more chemical intensive	Change in field conditions that prevent pest attack					
5	Use of synthetic pesticides focus more on killing pests directly	Regular inspection / monitor and taking recommended actions					
6	Use of Higher Doses	Doses and type of pesticides use as per need					

 Table 90: Integrated Pest Management Approach

The project will adopt the suggested steps for IPM implementation. Specific IPM measures that the project will promote / encourage farmers to adopt are;

- Deep summer ploughing (only in suitable cases).
- Recycling and appropriate disposal of crop residues, weeds etc.
- Seed treatment.
- Growing pest and disease resistant/tolerant varieties.
- Timely and synchronous sowing operation.

- Maintaining optimum plant spacing.
- Post-sowing cultural operations.
- Balanced use of fertilizers.
- Proper water management.
- Timely weed control.
- Use of light, yellow, sticky and pheromone traps for monitoring of pests.
- Regular monitoring on pests and their natural enemies.
- Conservation of crop defenders (parasites, predators and pathogens).
- Use of bio-pesticides against crop pests.
- Observation of pests and defenders ratio (2:1) before taking control action.
- Need based and judicious use of the pesticides on the basis of ETL as a last resort.

The IPM strategy will cover (1) identification of pests & diseases for the crop in the area through regular monitoring, (2) assessment of ETL for major pests/diseases for different crops, (3) promotion of physical / mechanical / cultural / biological control methods, (4) facilitating use of bio-pesticides and (5) prescribing appropriate use of synthetic pesticides with recommended doses.

9.5 Identification Process

Field monitoring helps to keep track of the pests and their potential damage, which forms the base of IPM. So, the process starts with monitoring, which includes inspection and identification, followed by the establishment of ETL (crop specific). This provides knowledge about the current pests and crop situation and is helpful in selecting the best possible combinations of the pest management methods. Identification of minor and major pests, diseases in the project areas will be conducted regularly for the purpose. Package of practices developed by the State Agriculture Universities can be adopted accordingly.

9.6 Assessment of Economic Threshold Level

The ETL differs by pest and also by crop types. Pest population is expected to be maintained at levels below those causing economic loss. It is generally assumed that pest tolerant capacity of different crops is limited and when it exceeds or approaching the ETL, chemical control methods can be used. Different pest / disease control methods of IPM will be applied, based on the determination of ETL and pest density. A priority list of different control methods of IPM is presented below.

IPM Procedures	Methods of Executing	Priority in Application
Cultural	Avoidance of monoculture;	To be given preference as
	Improved disease resistant varieties;	preventive mechanism
	Summer ploughing; Optimum plant densities;	
	Avoiding excessive irrigation;	
	Avoiding high nitrogenous fertilization; Trap crops	
Biological	Conservation / promotion of bio agents like birds, parasites &	Second Priority
	pathogens for biological control of pests.	
Mechanical	Damage/Destroying all the eggs of the insect;	Third Priority
	Destroy any material infested by insect, pest and diseases.	
Chemical	Chemical Control when the loss is beyond ETL	Last Priority when crop
	Use of recommended chemicals only	loss is beyond ETL

Table 91: Adoption of IPM Methods and its Priority

9.7 **Pest and Disease Surveillance**

As part of IPM strategy, a pest and disease surveillance will be undertaken electronically. Pest surveillance is an effective tool as an information system, which renders all pest control methods more effective. It aims at monitoring and forewarning of likely build-up of pests in order to facilitate planning and adoption of suitable control strategy based on ETL. It acts as a guiding principle in determining the areas and time needing the pest control. The existing pest and disease surveillance system of the Government will be inbuilt in to the project.

9.8 Major Activities under IPM Strategy

Key Activities	Execution Strategy
Training of project officials on IPM (all levels)	
Training of Farmers and FPCs	Crop specific orientation on IPM in phased manner
Developing IEC materials and distribution with list of banned / WHO enlisted / restricted pesticides	IEC materials (crop specific IPM) in local language with visual
Organizing awareness camps at village level	Awareness camps covering IPM concept, safe use, handling and
(crop specific during seasons)	disposal of insecticides / pesticides, IPM methods, vermi- composting etc.
Demonstration of IPM in demonstration plots / FFS (Crop Specific IPM Practices)	Involving farmers, irrespective of land holding size
Extending technical inputs and support to farmers	Inputs support, i.e., bio-pesticides, bio-weedicides, bio- fungicides, bio-fertilizers, bio-control agents (predators) etc.; Converge with relevant departments and schemes
Conduct study and preparing checklist of pests/pathogens by crop types	As part of pest surveillance for adopting appropriate IPM by crop type
	Encouraging farmers for inter-cropping / planting of legume plants; technical support for vermi-compost establishment.
Providing / supporting farmers with bio- control agents	Collaboration with other agencies / state bio-control labs.
Process monitoring and documentation of learning cases / best practices	Periodic on-field assessment and documentation of economic gain.

Table 92: IPM Strategy and Key Activities

9.9 Associated Risks and Mitigation Measures

The plan for implementation of IPM may be constrains due to various factors which are discussed below. However, the project will take multi prong remedial measures to minimize the associated risks, in collaboration with different other research institutions, agricultural universities and technical support organizations.

Table 93: Risks and Mitigation Measures

Constraint/Risks	Mitigation
Availability of prescribed / selective pesticides,	Making available selective bio-pesticides to farmers, as
effective against pests but not against natural enemies	per their requirements through linkage and collaboration.
of pests.	
	Support participatory research programs with farmers and
location specific characteristics, pest species and pest	research organizations to work out ETL for various pests
density.	within different project districts
Potential of bio-control agents to deal with different	Use of only duly approved bio-control agents.
insects / pests / diseases.	
1 0 0	Fostering collaboration / convergence with different
still not well developed.	institutions / universities for timely supply of bio-agents
	to farmers.
Limited access to new technologies may result with	Ensuring availability of technologies at village / farmer
non-adoption of technology.	end as per the demonstrations conducted in FFS or their
	exposure to such technologies.
On field guidance and providing hand holding	
• • • • •	who are trained in IPM for extending support. Apart from
seasons through extension services.	this, the existing extension mechanism of ATMA will be
	useful for supporting farmers in adopting IPM.

9.10 Criteria for Pesticide Selection and Use

The criteria to be followed for the selection and use of pesticides are (1) they must have negligible adverse human health effects, (2) they must be shown to be effective against the target species and (3) they must have minimal effect on non-target species and the natural environment, (4) must not be in the 1a, 1b and II category as enlisted by WHO, (5) must not be banned or proposed for restricted use in the country.

9.11 Pesticide Storage, Handling and Disposal

9.11.1 Precautionary Measures

The farmers will be educated / sensitised on the following general precaution measures when administering synthetic pesticides.

- 1. Wearing protective body cover by the operator, use of personal protection equipment (PPE);
- 2. While applying pesticide, restraining from taking food items, drink or smoke;
- 3. Washing hands, face and other body parts with soap after spraying;
- 4. Wash overalls and other protective clothing at the end of every working day in soap and water and keep them separate from the rest of the family's clothes.
- 5. In case if any part of the body is exposed and come in contact with the pesticide, it should be washed-off immediately;
- 6. Change clothes immediately after spray and cleaning body properly.
- 7. Visit to doctor in case of feeling unwell.

9.11.2 Storage

Farmers will be oriented to take precautions in storing the pesticides, such as (1) keeping the place of storing of pesticides away from human and animals, (2) keeping away from water sources, (3) keeping at a height which should be out of reach of children, (4) keeping away from exposure to sunlight and moisture, (5) well ventilated place of storing, (6) well stacking to avoid of spillage, (7) the place of storage should be out of reach of children.

9.11.3 Transportation

The farmers will be advised to take protective measures during transportation of the synthetic pesticides, like (1) transportation in well-sealed and labelled containers, (2) should be transported separately, i.e. not with any other consumable items, cloths, drugs etc., (3) proper stacking to prevent leakage, (4) display of warning notice on the vehicle transporting pesticides, if transported in bulk with regular checking during transportation.

9.11.4 Disposal System

Appropriate disposal of the containers / unused remains is essential to prevent contamination of soil, water or its adverse impact on human health. Farmers will be oriented on these aspects covering following disposal systems.

- 1. At the end of the day's work, the inside of the spray pump should be washed and any residual pesticides should be flushed out.
- 2. The rinsing water should be collected and carefully contained in clearly marked drums with a tightly fitted lid. This should be used to dilute the next day's tank loads or disposed properly at disposal sites like pits or digs.
- 3. Pour the remaining pesticides into surface water sources like stream, *nala*, rivers, wells or any drinking-water sources is strictly prohibited.
- 4. Decontaminate containers where possible. For glass, plastic or metal containers are used, this can be achieved by triple rinsing, i.e. part-filling the empty container with water three times and emptying into a bucket or sprayer for the next application.

- 5. All empty packaging should be kept away from common approach space and should be returned to the designated organisation / individual for safe disposal. Re-use of empty insecticide containers will be prohibited. The used packages shall not be left outside to prevent their re-use. Used packages shall be broken and buried away from habitation.
- 6. While purchasing, date of manufacture and date of expiry will be reviewed, as per the print;
- 7. In case the stock remained unutilised and crossed the date of expiry, it should be returned to the supplier.

9.12 Capacity Building on IPM

Under the promotion of IPM, it is important that farmers understand its importance and adopt it in their field, following the prescribed procedures. To improve the understanding of farmers, it is essential to develop their knowledge base through training, exposures, handholding and extension services. While the Farmer's Field School (FFS) will be a good place for exposure of farmers for practical learning (demonstration of IPM), classroom teaching and field level support is also essential. For the capacity building of farmers, the project will adopt training and extension support services in a convergent mode with the existing government schemes. The extension service providers, operating at the local level will also be trained and exposed to IPM initiatives. They will be providing hand holding support to farmers at the time of need in consultation with the department.

9.13 PMP Implementation Arrangement

The PMP implementation will be the primary responsibility of the Department of Agriculture and Department of Food Processing Industries and Horticulture. They will organize required training and awareness drive to make people understand about the importance of IPM, including other methods of pest control. Different IEC materials will be developed and distributed by them along with providing required extension and hand holding support to the farmers. Selection of crop and pest / disease specific appropriate pesticides and personal safety measures will also be a part of the promotion of IPM and PMP implementation strategy. The concerned departments will also facilitate promotion of bio-control agents and bio-pesticides so that farmers can have this control mechanisms. The SPMU and DPMU of IWD will assess the PMP implementation with the support of the M&E agency (concurrent monitoring, mid-term review and end-line assessment) and PMC. The M&E agency and PMC will look in to the implementation of PMP and they will submit periodic report (quarterly during Kharif, Rabi and Boro season) to the SPMU for review and onward reporting. The DPMU will also monitor the PMP implementation process from time to time, specifically during cropping seasons and report to IWD-SPMU.

9.14 Monitoring and Supervision

The IPM approach adopted for different crops in project locations will be monitored on regular intervals by the executing entities and the farmers. The participatory monitoring system will help to understand the key challenges and emerging good practices. The challenges will be taken up for amicable solution at implementation level, with the support of technical institutions / SAUs whereas the learning will be replicated in different other areas. The project will also evaluate the impact of adopting IPM approaches (change in use of different IPM methods, incidence of pest attack, application of pesticide vis-a-vis pollination, economic damage, success of the package of practices including IPM, crop production and productivity etc.), with the support of technical institutions / SAUs. Key monitoring indicators covering both adoption as well as knowledge of IPM among the farmers will be assessed periodically as part of internal monitoring and periodic monitoring by the SPMU, DPMU, DPIUs and PMC.

1	Activity Development of IPM	Monitoring Areas Learning materials	Responsibility	Time Frame
	Related Learning Materials and its	cover crop specific IPM practices	DPIU, Agriculture / Horticulture Dept.	6 Months from project inception (printed materials)
	Distribution to Farmers / FPCs	Availability of reading / reference materials with the farmers (distributed at village level)	Ground force of Agriculture / Horticulture Dept.	1 month from printing of documents Monitoring of adoption by farmers during field visits
2	Promotion of Cultural Procedures	Availability of resistant varieties of seeds, plant density maintenance etc.	Ground force of Agriculture / Horticulture Dept.	Extending support (physical / technical) prior to sowing; Regular monitoring
3	Promotion of Bio- Control Agents	Support to farmers in getting bio-control agents	Agriculture / Horticulture Dept.	During initial identification of pest / disease, within 7-10 days of such identification
		Application of bio- control agents by the farmers	Ground level Staff with Cluster Coordinator	Regular field visit and preparation of report
4	Purchase and use of Pesticides	Purchase and use of banned pesticides	Agriculture / Horticulture Dept.	Periodic field visits
		Use of pesticides as per the crop specific prescription of doses.	Agriculture / Horticulture Dept.	Periodic field visits
5	Use of Bio-fertilizers and vermi-compost	Awareness inputs Extension of Required Technical Support Use of bio-fertiliser / pesticides / vermi- compost	Agriculture / Horticulture Dept.	Periodic field visits, physical observation and consultations
6	Training and awareness creation	Organisation of Training on IPM; Understanding of farmers on IPM Organisation of	Agriculture / Horticulture Dept.	Periodic field visits, consultation with farmers and FPCs Assessment of application of training inputs

Table 94: Monitoring of IPM

Chapter 10: Environmental and Social Monitoring Plan

The project will take up monitoring and evaluation of the ESMP implementation covering process, output and outcome indicators in different intervals during the life of the project. The Monitoring (M&E) of ESMP implementation shall be conducted in continuous basic to assess the progress and achievements made in line with the identified risks and mitigation measures. By providing a feedback loop, the M&E will enable decision makers to take up mid-course corrections if required. The M&E framework is designed to measure the impacts that have taken place; evaluate the performance of mitigation measures proposed; suggest improvements in management plan, if so required; achievement of benefits expected from the implementation of safeguard measures; and ensure compliance with the legal obligations. The M&E is to be undertaken at two levels as below.

Monitoring and Evaluation of the ESMP implementation of the project as a whole: The application and effectiveness of ESMP elements including preparation of Contract Package ESMPs, preparation and implementation of Contractor's ESMPs, monitoring, capacity building and institutional arrangements will be monitored. Mid-term and end-term audit of the environmental and social management aspects of the project will also be undertaken by engaging third party M&E agency.

Monitoring of Mitigation Measures and Environmental Quality: This will monitor the effectiveness of implementation of the identified mitigation measures and the environmental quality parameters relevant to each project activity.

To ascertain the implementation of the project activities in a socially and environmentally acceptable manner and in line with the acts / policies of Government and World Bank, periodic monitoring will be conducted by SPMU (PMC), DPMUs and DPIUs. It will help to assess the progress made in implementation of social and environmental safeguards and measures required for its improvement. It will provide necessary feedback for project management for timely decision making and achieving the objectives.

10.1 Monitoring of Statutory Compliances

For every contract under the project, statutory compliances of the contractor will be monitored. The statutory compliances include availability of (1) Consent to Establish (CtE) and Consent to Operate (CtO) for erection of batching plants, diesel generator, hot mixing plant etc., (2) Approval of local government authority and IWD for sites identified for temporary storage and disposal of waste materials including de-silted material, vegetation waste, C&D waste, etc., (3) Explosive permit (In case blasting is required), (4) permission from Gram Panchayat (GP) for labour camp establishment, (5) labour license and (6) permission for tree felling etc. SPMU shall monitor status of each clearance/ permission condition before implementation of the project.

10.2 Environment and Social Aspects to be Monitored

The social, physical, biological and environmental components, which are significant impact areas at work locations, have been suggested for periodic monitoring. The following specific environmental parameters should be measured, in terms of qualitative and quantitative terms, and compared over a period of 5 years project implementation and post project implementation with the baseline figures. The impact areas of monitoring would encompass the followings.

Tabl	le 95: Monitoring of Impact Areas	
	Monitoring of Environmental Impact Areas	Monitoring of Social Impact Areas
1.	Water quality (Surface & Ground)	11. Resettlement and Compensation for Acquisition
2.	Air quality	12. Livelihood Restoration of PAFs / PAPs
3.	Noise levels around sensitive locations	13. Safety at Work
4.	Soil / Sediment Quality	14. Gender participation in works
5.	Compensatory afforestation & plant survival rate	15. Awareness program on HIV/AIDS
6.	Construction camp management	
7.	Sedimentation in the water bodies	
8.	Waste Management & Debris Removal	
9.	Pesticide Management (agricultural component)	
10.	Site Restoration	

10.2.1 Water Quality

Water quality of local water resources that is used by local community shall be monitored as per Environmental and Social Monitoring Action Plan (ES-MAP) described below. The monitoring of the water quality will be carried out at all locations identified along the project locations during construction and operation phase. Monitoring parameters will be as per IS-10500 (annexure 23) for ground water quality and for surface water quality as per CPCB guidelines on Inland Surface Water (Class C - IS: 2296-1982) (annexure 23).

10.2.2 Ambient Air Quality (AAQ) Monitoring

Ambient air quality to be monitored at selected locations such as plant and machinery sites, crusher sites, desiltation / excavation work sites, sensitive receptor area and etc. starting from the commencement of construction activity till operation. Data should be generated quarterly basis at the selected monitoring locations in accordance with National Ambient Air Quality (NAAQ) Standards 2009 (Annexure- 23).

10.2.3 Ambient Noise Level Monitoring

The measurement for monitoring the noise levels to be carried out at the work sites / desilting area/ sensitive receptor area and near dumping areas in accordance to the Ambient Noise Standards formulated by CPCB (Annexure- 2). Noise shall be recorded using digitized noise monitoring instrument. The equivalent Noise Level will be recorded for comparison with prescribed limit and baseline data.

10.2.4 Soil Quality

The soil quality of the surround fields, close to the construction site/s, plant site and nearby agricultural fields will be monitored to understand the impact on soil quality. The physical and chemical parameters shall be monitored quarterly as per (Annexure-23).

10.2.5 Sediment Quality

The sediment quality of the proposed desilted area will be tested before commencement of desilting operation to understand its impact on soil. Heavy metal parameters shall be compared with US EPA standard on sediment quality (given in Annexure- 3). The physio-chemical parameters recommended to be tested and analyzed are:

- 1. Physical Parameter: Soil Texture, Grain Size, Gravel, Sand, Silt and Clay
- 2. Chemical Parameter: pH, Conductivity, Calcium, Magnesium, Sodium, Nitrogen and Absorption Ratio.
- 3. For desilted materials, the parameters to be tested will include: PCBs, heavy metals (Arsenic, Lead, Mercury, Chromium, Cadmium), organochlorine pesticides, etc.

10.2.6 Erosion Control Measures

Inspection of work zone (during project implementation and operation), vulnerable locations such as embankment slopes, temporary staked area, etc. will be carried out on periodical basis, at-least once before and once after monsoon.

10.2.7 Flora and Fauna

Construction activities and its impacts on local flora and fauna will be monitored at least on quarterly basis during construction phase. Along with this, monitoring would also cover the afforestation / plantation works taken up under proposed project activities in different locations. The key aspects to be monitored on quarterly basis would be (1) local bio-diversity and its management, (2) water quality and its impact on aquatic flora and fauna, (3) fish species and any change in its density / availability etc.

10.2.8 Compensatory Afforestation and Plant Survival Rate

Compensatory afforestation measures and plant survival rates will be monitored to understand the measures taken for ensuring restoration of the vegetation coverage. This component will be monitored throughout the life of the project, covering all sites. Visual observation of the tree survival will be recorded at every quarter.

10.2.9 Construction Camp Management

The visual inspection of site will be done every month to check the labour standards and facilities provided in the camp and access to facilities by the workers.

10.2.10 Waste Management and Debris Removal

Clearance and disposal of construction and demolition wastes will be monitored on a quarterly basis. A record of the types and quantities of the waste generated, their clearance and disposal mechanisms will be recorded along with details of residual wastes. Monitoring will be carried out on periodical basis at quarterly frequency. Waste management registers will be maintained for each construction contract along with photographic evidence. Visual observation on management of waste and debris at different site will be made on regular basis.

10.2.11 Site Restoration

The restoration of all the temporary sites/ local village road utilized for construction such as stock yards, camp site, movement of transportation vehicle etc. will be monitored after completion of works to ensure that appropriate restoration measures are taken and it is in improved or in the same condition before its use for the works purpose. Plantation works will also be monitored if such activity is planned for the site/s. Visual observation will be made to verify the site restoration activities after completion of works.

10.2.12 Resettlement and Compensation for Asset Acquisition

Number of persons affected due to loss of assets and their coverage under compensation awards will be monitored as per RAP. The grievance redressal on compensation disbursement and other assistance will also be a part of the overall monitoring mechanism under RAP.

10.2.13 Livelihood Restoration of PAFs / PAPs

The project will support the affected persons / families for restoring their livelihood that may be affected due to acquisition of their assets. Livelihood measures taken up by the affected persons and improvement in livelihood will be monitored as per RAP. Livelihood restoration measures and its

impact will be monitored where temporary / permanent eviction / displacement is involved. There will be periodic monitoring on coverage of identified families / persons and payment of compensation.

10.2.14 Safety at Works

Regular auditing of safety at works including supply and use of PPEs, safe working conditions, first Aid facilities, incidence report, safety trainings, etc. will be carried to check the effectiveness of safety measures at site. For each construction activity, safety aspects at the work and camp sites will be supervised on day to day basis by the site supervisor/ Engineer to ascertain (1) number of labourers – men and women – working at the site, (2) percentage of workers using PPEs, (3) safe access to worksite and safe working platform, (4) availability of first-aid kit, (5) display of emergency numbers in a prominently visible place, (6) orientation of workers on safety protocols to be followed at camp and work sites, (7) periodic health check-up of workers and health issues reported, (8) number and type of safety incidents including minor injuries, major injuries requiring hospitalization, near-miss incidents, fatal injuries, etc.

10.2.15 Living Standard of Workers

Normally, camps are placed for the workers nearer to working site, especially for outside labourers. The standard of living at the camp sites will be periodically assessed to understand the provisions of basic facilities for the workers, its use and maintenance, including sanitation and hygiene.

10.2.16 Employment of Local Population

Percentage of local and migrant labour engaged for different works will be assessed periodically to indicate total employment generated verses local employment status.

10.2.17 Gender Participation in Works

Gender inclusiveness and their participation in the project activities will be assessed at each stage of the project cycle, including labour force participation. Verification of labour records followed by random checking at site will be conducted to analyze the gender participation in the work force.

10.2.18 HIV/AIDS Awareness Program

Awareness program will be taken up among the workers on HIV / AIDs periodically which will be monitored with regard to participation of number of persons, days of orientation conducted, frequency of orientation etc. Records maintained in this regard will be reviewed and verified.

10.2.19 Dam Safety

The dam safety aspects should be monitored twice a year by the dam safety panel / committee members, i.e., before monsoon and after monsoon. Dam safety report should be placed before the PD-WBMIFMP for necessary action.

An Environmental and Social Monitoring Action Plan (ES-MAP) has been framed for implementation and post implementation phases covering monitoring of major social and environmental parameters, frequency of monitoring, methods of monitoring, indicators to be measured and responsibility of monitoring.

SN	Performance Indicator	Monitoring Parameters	Standards	Locations	Frequency	Monitoring Method	Action Plan in case deviation	Monitoring Bosnonsibility
	Pre- Construction					Method	case deviation	Responsibility
1	Dissemination of information on project and social issues	 No. of consultations carried out with the community; Period and location of consultation 		Each project activity site	Once in the project cycle	Review of record on community consultation;	Consult with community immediately	DPMU
2	valuation of assets,	2. Affected person received payment	scheme and	Demolition site, material storing and handling site, construction site where any structure/ facility is affected either temporarily or permanently	Throughout the project Implementation cycle	Review of record, videography; community consultation; information from office of District Magistrate	Resolve grievance, release payment after evaluation	SPMU
3		 Number of structures affected No. of consultations carried out with the affected persons No. of PAPs compensated and assisted 	scheme and	Demolition site, material storing and handling site, construction site where any structure/ facility is affected either temporarily or permanently	Throughout the project Implementation cycle	Review of record, videography; community consultation; information from office of District Magistrate	Resolve grievance, release payment after evaluation	SPMU
4	sources of livelihood affected	 No. of affected persons re- engaged No. of affected persons assisted 	As per RAP	Demolition site, material storing and handling site, construction site where any structure/ facility is affected either temporarily or permanently	Throughout the project Implementation cycle	Consultation with community, person affected vs received compensation, package of compensation, grievance received and addressed	Resolve grievance, release payment after evaluation, consult with affected people	SPMU
5		 No. of households displaced No. of households assisted 	As per GITANJALI scheme and RAP	Demolition site, construction site where any structure/ facility is	Pre-construction phase till RAP implementation completed	Review of documents/ records on compensation;	Resolve grievance, release payment after evaluation,	SPMU

Table 96: Environmental and Social Monitoring Action Plan during different project stage

SN	Performance Indicator	Monitoring Parameters	Standards	Locations	Frequency	Monitoring Method	Action Plan in case deviation	Monitoring Responsibility
				affected either temporarily or permanently		community consultation	consult with affected people	
6	Compliance to Statutory Requirements	 Consent to Establish and Operate for erection of batching plants, diesel generator, hot mixing plant etc. Explosive permit (In case blasting is required) Permission from GP for construction of labour camp Labour License obtained 	explosive and labour act	Desk review	Before Commencement of Work and Expiry of validity	Availability and Validity of consent/ permission letter,	Stop construction work immediately, Obtain or renew consent/ permission immediately	DPMU
		7. Tree felling permission	West Bengal Compensato ry Tree Plantation act	Desk review	Before tree felling	Availability of tree felling permission letter	Restrict tree felling, Obtain tree felling permission immediately	DPMU
7	Sediment Quality	 Physical Parameter: Soil Texture, Grain Size, Gravel, Sand, Silt and Clay Chemical Parameter: pH, Conductivity, Calcium, Magnesium, Sodium, Nitrogen and Absorption Ratio. Other: PCBs, heavy metals (Arsenic, Lead, Mercury, Chromium, Cadmium), organochlorine pesticides, etc. 	Compliance with US EPA standard for sediment quality	 and 2 meter depth; location of Mundeswari River; (Starting point, middle point and end point of desiltation site) location/ each canal proposed for desiltation (41 canal) Starting point and end point of desiltation site 	Once before desiltation work/ each site	Review of Disposal plan of desilted material, Quarterly EMR, testing report	Immediate testing and modification in disposal plan accordingly (in presence of heavy metal beyond permissible limit)	Contractor, (through NABL accredited or MoEF recognized Environmental Laboratory or RRI, Mohanpur, West Bengal
	Construction							
1.	Air quality	As per Annexure- 23	National Ambient Air Quality Standard (CPCB), 2009	Total 13 Location Construction site (including sensitive receptor site), a. Flood wall & sheet pile - 3 (Balaksangha mandir located on country side toe line of damodar left	Quarterly Total 13 Location: vi	Environmental Monitoring Visual Observation	Check and modify dust control device like bag, filter/cyclones of hot mix plant, covers and water sprinklers	through NABL accredited or

S	N Performance Indicator	Monitoring Parameters	Standards	Locations	Frequency	Monitoring Method	Action Plan in case deviation	Monitoring Responsibility
				embankment at Rashpur – 1, Hurhura Left (Mastafapur Barkantala)- 1, Upper Rampur left (24-pur Bazar)- 1, b. Mundeswari desiltation -2 (Bifurcation point at Buguahana -1, Connecting point of Mundeswari and Harinkhola canal- 1) c. Desiltation of other canals – 3 (Connecting point of upper Rampur and Harinkhola Khal- 1, Connecting point of Kamaria, Roner and Madaria khal- 1, Connecting point of Maja Damodar and Kashmoli khal- 1) d. PCC Lining – 2 (Connecting point of D2, D3 & D4- 1, Connecting point of Eden Canal and branch 2 canal- 1) e. Re-sectioning of canal -3 (Connecting point of RBMC, A of MC and B of MC- 1, Connecting point of Durgapur branch canal and C of BDC- 1, Connecting point of Eden Canal, Kana Damodar and Dakatia khal- 1)	(throughout the project period of 5 years			

S	N Performance Indicator	Monitoring Parameters	Standards	Locations	Frequency	Monitoring Method	Action Plan in case deviation	Monitoring Responsibility
2		As per Annexure- 23	Inland Surface Water (Class C) Quality (IS: 2296- 1982)	Total – 18 location A. River: Damodar, -4 (Connecting point of Jarina road with Lower Damodar -1, Connecting point of Eden Canal, Kana Damodar and Dakatia khal -1, Connecting point of Enen Canal and Branch -2 canal-1, Connecting point of RBMC, A of MC and B of MC -1) and Mundeswari -2 (Bifurcation point at Buguahana -1, Connecting point of Mundeswari and Harinkhola canal- 1) B. Canal: Hurhura, and Rampur Khal and selected canals -7 (Connecting point of upper Rampur and Harinkhola Khal- 1, Connecting point of Kamaria, Roner and Madaria khal- 1, Connecting point of Maja Damodar and Kashmoli khal- 1, Near 58 vent sluice- 1, Connecting point of Godkhali and Boalia khal-1, Connecting point of Medinipur and Kultipara canal- 1, Connecting point of Gaighata and Birampur khal- 1) C. Ponds: Ponds near construction site – 5 (Connecting point of Gaighata and Birampur khal- 1,	Quarterly (excluding the monsoon period) Total – 18 location (L1 – 6, L2- 7, L3 – 5) (throughout the project period of 5 years	Environmental Monitoring Visual Observation	Check & modify Oil interceptors silt fencing devices	M&E Agency (Testing through NABL accredited or MoEF recognized Environmental Laboratory)

S	N Performance Indicator	Monitoring Parameters	Standards	Locations	Frequency	Monitoring Method	Action Plan in case deviation	Monitoring Responsibility
				Connecting point of Jarina road with Lower Damodar- 1, Connecting point of Maja Damodar and Chakghara Khal- 1, Connecting point of Durgapur branch canal and C of BDC- 1, Connecting point of Eden Canal, Kana Damodar and Dakatia khal- 1)				
3.	Ground Water quality	As per Annexure- 23	Ground Water Quality Standard as per B IS: 10500, 1991	Nearby habitations on Damodar, Mundeswari and Canal Systems Total – 13 Location (Balaksangha mandir located on country side toe line of Damodar left embankment at Rashpur – 1, Hurhura Left (Mastafapur Barkantala)- 1, Upper Rampur left (24-pur Bazar)- 1, Connecting point of Gaighata and Birampur khal- 1, Connecting point of Maja Damodar and Chakghara Khal- 1, Connecting point of Durgapur branch canal and C of BDC- 1, Connecting point of Eden Canal, Kana Damodar and Dakatia khal- 1, Connecting point of upper Rampur and Harinkhola Khal- 1, Connecting point of Kamaria, Roner and Madaria khal- 1, Connecting point of Maja Damodar and Kashmoli khal- 1, Connecting point of Godkhali and Boalia khal-1, Connecting point of Medinipur	Quarterly (excluding the monsoon period)	Environmental Monitoring	Identify Reasons and taking Measures	M&E Agency (Testing through NABL accredited or MoEF recognized Environmental Laboratory)

5	SN	Performance Indicator	Monitoring Parameters	Standards	Locations	Frequency	Monitoring Method	Action Plan in case deviation	Monitoring Responsibility
					and Kultipara canal- 1, Connecting point of Gaighata and Birampur khal- 1)				
	1.		Leq dB (A) (Day & Night) Average and Peak values	Ambient Noise Standard (CPCB)	At construction site At sensitive receptors At nearby habitations Total 13 location a. Demolition site, b. sensitive receptor site, c. Desiltation of Mundeswari, d. Desiltation of other canal, e. Flood wall construction, f. Canal Restoration, g. PCC lining	Quarterly (excluding the monsoon period) Total 13 location vii		Check and modify equipment and devices used to protect noise level	M&E Agency (Testing through NABL accredited or MoEF recognized Environmental Laboratory)
4	5.	Soil quality	As per Annexure- 23		In and around construction site.	Quarterly (excluding the	Environmental Monitoring	modify the	M&E Agency (Testing
						monsoon period)	Visual	arrangement of containment of oil,	through NABL accredited or
					Near the dumping yards. Mundeswari River,	monsoon period)	Visual Observation	arrangement of containment of oil,	

SN	Performance Indicator	Monitoring Parameters	Standards	Locations	Frequency	Monitoring Method	Action Plan in case deviation	Monitoring Responsibility
				Location near habitations. (Balaksangha mandir located on country side toe line of Damodar left embankment at Rashpur – 1, Hurhura Left (Mastafapur Barkantala)- 1, Upper Rampur left (24-pur Bazar)- 1, Connecting point of Gaighata and Birampur khal- 1, Connecting point of Maja Damodar and Chakghara Khal- 1, Connecting point of Durgapur branch canal and C of BDC- 1, Connecting point of Eden Canal, Kana Damodar and Dakatia khal- 1, Connecting point of upper Rampur and Harinkhola Khal- 1, Connecting point of Kamaria, Roner and Madaria khal- 1, Connecting point of Maja Damodar and Kashmoli khal- 1, Connecting point of Godkhali and Boalia khal-1, Connecting point of Medinipur and Kultipara canal- 1, Connecting point of Gaighata and Birampur khal- 1)			drainage to protect soil quality	recognized Environmental Laboratory)
6.	Sediment quality	 Physical Parameter: Soil Texture, Grain Size, Gravel, Sand, Silt and Clay Chemical Parameter: pH, Conductivity, Calcium, Magnesium, Sodium, Nitrogen and Absorption Ratio. 	US EPA standard on Sediment Quality (Annexure - 3)	Near the dumping yards. Mundeswari River, Bifurcation point of Mundeswari and Damodar (Amta) Canal- 1, Connecting point of Madaria and Harinkhola Khal-1, Madaria	Twice in a year (once in pre- monsoon and once in post- monsoon) Total 10 location	Environmental Monitoring	Modify disposal plan;	M&E Agency (Testing through NABL accredited or MoEF recognized Environmental Laboratory)

SN	Performance Indicator	Monitoring Parameters	Standards	Locations	Frequency	Monitoring Method	Action Plan in case deviation	Monitoring Responsibility
		3: PCBs, heavy metals (Arsenic, Lead, Mercury, Chromium, Cadmium), organochlorine pesticides, etc.		river at Arunabera- 1, Connecting point of Maja Damodar and Chakghara Khal- 1, Connecting point of upper Rampur and Harinkhola Khal- 1, Connecting point of Kamaria, Roner and Madaria khal- 1, Connecting point of Maja Damodar and Kashmoli khal- 1, Connecting point of Godkhali and Boalia khal-1, Connecting point of Medinipur and Kultipara canal- 1, Connecting point of Gaighata and Birampur khal- 1)				
7	Erosion Control Measures	Removal of cross bund and ramps, cleaning and levelling of desilted/ re-sectioned site		Each river (Mundeswari)/ canal (41 drainage) desilted site; Canal section where Re- sectioning done under irrigation modernization component	month; after completion of desiltation/ each	assessment of	Immediately adopt mitigation measures as per plan; remove all cross bund/ ramp; clean each desilted/ resectioned site specially before monsoon	DPIU/ DPMU
8.	Safety at Work Place	Use of PPE, Health conditions, First aid and ambulance, Training Awareness program on HIV/AIDS, Incidents including minor & injuries, major injuries, fatal injuries, etc.	Compliance with worker Safety Standards	Work site; Labour Camps	Daily observations for PPEs and Safe access and working platform, and first-Aid Kits. During construction period. Training on health, safety, HIV/AIDS	PPE purchase records Daily safety records Issue records Visual observation	Immediate supply of adequate numbers of PPEs, Mandatory / Enforcement of use of PPEs; First aid kits with prescribed item details	DPIU- Daily/ DPMU- Weekly

SN	Performance Indicator	Monitoring Parameters	Standards	Locations	Frequency	Monitoring Method	Action Plan in case deviation	Monitoring Responsibility
					awareness program			
9	Plant Survival Rate	No. of Plants Planted and No. of Plants Survived; Plant Growth R ate	80% Survival Rate	Alongside of the embankment / canal and available degraded areas	Quarterly till 5 years	Analysis Reports Visual Observation	Replacement of dead plants with healthy saplings of same species, Strengthening / Repairing tree fencing	Dept. of Forest
10.	Public Safety and Security	Fitness of the used vehicles and certificates, PUC Certificates Driving license of the Driver, Safety Signages, Barricading in construction sites		Village roads adjacent to project site and near habitation area	Weekly during Construction Period	Record Review; Checking Safety / caution signboards, Barricading around work zones, Grievance of Public and its redressal	Valid Fitness Certificate; Road Permit; PUC Certificate Replacement of damaged signboards and barricading	DPIU
11.	Disposal of C&D Waste	 Quantity of construction and demolition waste generated Quantity and percentage of construction and demolition waste disposed as per the approved Waste Management Plan Generated desilted material quantity Quantity and percentage of desilted material disposed as per the approved Waste Management Plan Clean and hygienic conditions at worker's campsite (visual observation) 	removal of debris and other waste	Demolition site; construction work site	Weekly during construction period	Vehicle log book; Site observation; Stock taking of debris	Removal of Debris to disposal sites / reusing to the possible extent	DPIU- weekly / DPMU- fortnightly

SN	Performance Indicator	Monitoring Parameters	Standards	Locations	Frequency	Monitoring Method	Action Plan in case deviation	Monitoring Responsibility
12.	Women Participation	Involvement of women worker / Agriculturist / Horticulturist		Work site	Monthly	Muster roll; Wage Payment Register; Report of Coverage by Agriculture / Horticulture Dept.	Wages as per Minimum Wages Act	DPIU / DPMU
13.	Labour Standards (Camp Site Facility)	Basic Facility at labour camp & general hygienic conditions	As per BOCW Act, 1996	Labour Camp	Weekly/ Monthly	Visual observation		DPIU – Weekly / DPMU- Monthly
14.	Employment	 Number of local/ migrant labour engaged, Average days of engagement, Average income from project association, No. of SC/ST engaged; Skill development (No. trained) etc. Reduction in out-migration 		Labour camp and work site	Quarterly	Review of record, EMR, Labour license, consultation with contractor and workers	Employ local labour as well as women labour and migrant labour	DPMU
15.	Gender issues	 No. of women engaged; Proportional engagement of women to total human resource engagement; No. of women engaged from women headed / vulnerable households; Income from engagement; Days / period of engagement; Safety measures for women; Health and hygiene facilities 		Camp and work site	Once in every two months	Visit of camp and work site, review of EMR, consultation with contractor and women workers	Engage women labour from different caste/ class; provide equal remuneration; provide separate toilet facilities for women workers	DPMU
16.	Site Restoration	Restoration of all temporary sites to its pre-project or improved conditions		Compensatory plantation site, camp site, local village road and other construction sites		Record checking; Visual observation,	Restoration to be completed for all the sites before issuance of completion certificate	DPIU / DPMU

SN	Performance Indicator	Monitoring Parameters	Standards	Locations	Frequency	Monitoring Method	Action Plan in case deviation	Monitoring Responsibility
17.	HIV/AIDS Awareness Program	Awareness program	As per the Schedule	Project site/s	Once in 6 months (initially once during camp establishment)	Visual observation Record		DPIU / DPMU
18.	Integrated Pest Management			Review of record in agriculture and horticulture practice	During Cropping Seasons (Kharif, Rabi and Boro)	Review of record; consultation with farmers	Implement plan as per IPM plan	Dept. of Agriculture and Food Processing Industries and Horticulture (FPI&H)
19.	Functioning of GRC			Entire project location; all related stakeholders	Quarterly	Consultation with affected community/ person; Number of grievances received and addressed; Time taken to address grievance; No. of litigation at court;	Address all grievance	SPMU
	Operation Stage							
1.	Surface Water quality	As per Annexure- 23	Inland Surface Water (Class C) Quality (IS: 2296-1982)	Total – 18 location A. River: Damodar, -4 (Connecting point of Jarina road with Lower Damodar -1, Connecting point of Eden Canal, Kana Damodar and Dakatia khal -1, Connecting point of Enen Canal and Branch -2 canal-1, Connecting point of RBMC, A of MC and B of MC -	Twice a year (once in pre- monsoon and once in post- monsoon)	Analysis Reports Visual Observation	Clearing of all drains and vents. Regulating the water flow into the ponds/ reservoir.	IWD (Testing through NABL accredited or MoEF recognized Environmental Laboratory) (two years from project completion)

SN	Performance Indicator	Monitoring Parameters	Standards	Locations	Frequency	Monitoring Method	Action Plan in case deviation	Monitoring Responsibility
				 and Mundeswari -2 (Bifurcation point at Buguahana -1, Connecting point of Mundeswari and Harinkhola canal- 1) B. Canal: Hurhura, and Rampur Khal and selected canals -7 				
				(Connecting point of upper Rampur and Harinkhola Khal- 1, Connecting point of Kamaria, Roner and Madaria khal- 1, Connecting point of Maja Damodar and Kashmoli khal- 1, Near 58 vent sluice- 1, Connecting point of Godkhali and Boalia khal-1, Connecting point of Medinipur and Kultipara canal- 1, Connecting point of Gaighata and Birampur khal- 1)				
				C. Ponds: Ponds near construction site – 5 (Connecting point of Gaighata and Birampur khal- 1, Connecting point of Jarina road with Lower Damodar- 1, Connecting point of Maja Damodar and Chakghara Khal- 1, Connecting point of Durgapur branch canal and C of BDC- 1, Connecting point of Eden Canal, Kana Damodar and Dakatia khal- 1)				
2.	Ground Water Quality	As per Annexure- 23	Ground Water Quality Standard as per BIS: 10500, 1991	Nearby habitations on Damodar, Mundeswari and Canal Systems Total – 13 Location	Twice a year (once in pre- monsoon and once in post- monsoon)	Analysis Reports Visual Observation	Removal of water logging conditions.	IWD (Through NABL accredited or MoEF recognized

SN	Performance Indicator	Monitoring Parameters	Standards	Locations	Frequency	Monitoring Method	Action Plan in case deviation	Monitoring Responsibility
				(Balaksangha mandir located on country side toe line of Damodar left embankment at Rashpur – 1, Hurhura Left (Mastafapur Barkantala)- 1, Upper Rampur left (24-pur Bazar)- 1, Connecting point of Gaighata and Birampur khal- 1, Connecting point of Maja Damodar and Chakghara Khal- 1, Connecting point of Durgapur branch canal and C of BDC- 1, Connecting point of Eden Canal, Kana Damodar and Dakatia khal- 1, Connecting point of upper Rampur and Harinkhola Khal- 1, Connecting point of Kamaria, Roner and Madaria khal- 1, Connecting point of Maja Damodar and Kashmoli khal- 1, Connecting point of Godkhali and Boalia khal- 1, Connecting point of Godkhali and Boalia khal- 1, Connecting point of Medinipur and Kultipara canal- 1, Connecting point of Gaighata and Birampur khal- 1)				Environmental Laboratory) (two years from project completion)
3.	Soil Quality	As per Annexure- 23		In and around construction site. Near the dumping yards. Mundeswari River, Location near habitations. (Balaksangha mandir located on country side toe line of Damodar left embankment at Rashpur – 1, Hurhura Left (Mastafapur Barkantala)- 1, Upper Rampur left (24-pur Bazar)- 1, Connecting point of Gaighata and Birampur khal- 1,	Quarterly (excluding the monsoon period)	Environmental Monitoring Visual Observation	Check and modify the arrangement of containment of oil, drainage to protect soil quality	IWD (Testing through NABL accredited or MoEF recognized Environmental Laboratory) (two years from project completion)

SN	Performance Indicator	Monitoring Parameters	Standards	Locations	Frequency	Monitoring Method	Action Plan in case deviation	Monitoring Responsibility
4.	Sediment quality (during	Texture, Grain Size, Gravel, Sand, Silt and Clay 2. Chemical Parameter: pH,	US EPA standard on Sediment Quality	Connecting point of Maja Damodar and Chakghara Khal- 1, Connecting point of Durgapur branch canal and C of BDC- 1, Connecting point of Eden Canal, Kana Damodar and Dakatia khal- 1, Connecting point of upper Rampur and Harinkhola Khal- 1, Connecting point of Kamaria, Roner and Madaria khal- 1, Connecting point of Maja Damodar and Kashmoli khal- 1, Connecting point of Godkhali and Boalia khal-1, Connecting point of Medinipur and Kultipara canal- 1, Connecting point of Gaighata and Birampur khal- 1) Bifurcation point of Mundeswari and Damodar (Amta) Canal- 1, Connecting point of Mundeswari River and	Twice in a year (once in pre- monsoon and once in post-	Environmental Monitoring	Modify disposal plan;	IWD (Through NABL accredited or MoEF
	periodic desiltation for maintenance)	 Conductivity, Calcium, Magnesium, Sodium, Nitrogen and Absorption Ratio. 3: PCBs, heavy metals (Arsenic, Lead, Mercury, Chromium, Cadmium), organochlorine pesticides, etc. 	(Annexure- 3)	Harinkhola Khal-1, Madaria river at Arunabera- 1	monsoon) Total 3 location of Mundeswari River			recognized Environmental Laboratory) (two years from project completion)
5.	Water Logging and Drainage	Visual inspection as well as measurement of groundwater level.		Construction site Ponds Waste disposal areas	Twice a year (once in pre- monsoon and once in post- monsoon)	Visual observations; Photographic record of drain cleaning; Water level record	Removal of water logging conditions.	Operating Contractor during DLP (two years from project completion)

SN	Performance Indicator	Monitoring Parameters	Standards	Locations	Frequency	Monitoring Method	Action Plan in case deviation	Monitoring Responsibility
6.	Survival of Plantations	Visual inspection		Plantation area near embankment, fallow / degraded land / other places	At least one year of gestation period	Survival Record	Replacement of dead plants Guard repairing, application of	IWD
							application of manures etc.	

Note: Future Monitoring Locations are shown in Map provided in Annexure- 24.

DO: Dissolved Oxygen; BOD: Bio-Chemical Oxygen Demand; COD: Chemical Oxygen Demand; TDS: Total Dissolved Solid; TSS: Total Suspended Solid

10.3 Budget for Environmental Monitoring

This budget for environmental monitoring by M&E agency has already been integrated into the overall ESMP budget presented in Chapter 15. One-time sediment quality testing will be responsibility of implementing contractor and cost is included in work package.

SI.	Parameter	Items to be monitored	No. of locations	Frequency per annum	Rate per location / Sample (Rs.)	Amount (Rs.) per annum
No.						
A.	Construction F					
i.	Air quality	Parameters as per Annexure No. 23	13	3; Quarterly (Except rainy season)	20,000/-	7,80,000.00
ii.	Surface water quality	Parameters as per Annexure No. 23	18	3; Quarterly (Except rainy season)	30,000/-	16,01,700.00
iii.	Ground water quality	Parameters as per Annexure No. 23	13	3; Quarterly (Except rainy season)	30,000/-	1170000
iv.	Noise level	Noise level as per Table 96	13	3; Quarterly (Except rainy season)	7,000/-	2,73,000.00
v.	Soil quality	Parameters Annexure No. 23	13	3; Quarterly (Except rainy season)	30,000/-	11,70,000.00
vi.	Sediment Quality	As per section 10.2.5 and Table 96	85 (contractor)		30000	2550000
			10 (M&E Agency)	3; Quarterly (Except rainy season)	30000	4500000
	2 Other Performance Indicators	 Survival rate of plants Debris clearance Safety arrangement for workers Gender participation 				40,00,000
Sub T						1,60,44,700.00
	B Post-Implement					
(i)	Surface water quality	Parameters as per Annexure No. 23	18	2	30,000/-	10,67,800.00
(ii)	Soil quality	Parameters as per Annexure No. 23	13	2	30,000/-	7,80,000.00
(iii)	Sediment Quality	As per section 10.2.5 and Table 96	3	2	30,000/-	3,60,000.00
(ii)	Ground water quality	Parameters as per Annexure No. 23	13	2	30,000/-	7,80,000.00
Sub T	fotal					29,87,800.00
Cron	d Total					1,90,32,500.00

Note: In post implementation phase the air quality monitoring has not been considered because of its insignificant effect. The water quality and soil quality monitoring may be continued for at least two years to ascertain change of quality. In case pollution is noticed at any time during this period then necessary remedial measures will be taken up.

10.4 Reporting System of Environmental and Social Monitoring

The reporting system will be bottom-up and feedback mechanism will be in a top-down approach in the implementation frame. The Contractor will prepare report on environmental and social safeguards implmentation, making it a part of the monthly progress report (Annexure- 25(a)). The Environment / Social Expert at the DPMU level will review the reports and prepare the action taken report on monthly basis and appraise to the APD-DPMU. The APD-DPMU, based on the review of the environment and social safeguard measures taken at the project level, should discuss with the PD-WBMIFMP at SPMU on critical issues for decision. The experts at the DPMU level will prepare quarterly environmental and social monitoring reports (as per Annexure- 25(a)) for onwards submission to SPMU. SPMU, after review of the report, may seek further clarification from DPMU on critical aspects, whichever it feels appropriate. The report submitted by the PMC would be examined by the SPMU along with the report of the DPMU. The environment / social expert at the SPMU will compile the quarterly report and submit half-yearly progress report (as per Annexure 25(b)) to the World Bank.

10.5 Mid-term and end-term audit

The Third-Party M&E Agency hired by the SPMU will undertake an mid-term and end-term audit of the ESMP implementation in order to identify issues, good practices and make recommendations for strengthening E&S management. The audit will be undertaken twice in the project duration – at mid-term and at the end of the project. Mid-term audit shall be carried out only after implementation of 40% -45% of project activities or after 2.5 years but before 3.5 years from the date of Loan Agreement with The WB; whichever is prior. The audit reports will be shared by the SPMU with the DPMUs, the DPIUs, other implementing agencies and the World Bank. The audit of the ESMF will cover the following aspects.

Preparation of Package Specific ESMP:

- Has the package specific ESMP, contractors EHS been prepared within stipulated time period?
- Was ESMP and contractors EHS conditions were included in bid documents and contractor agreement documents?
- Was cost for ESMP implementation considered in contractors contract packages or BoQ documents?

Preparation of Plan Before Implementation:

- Has contractor prepared OHS plan and vetted it from implementing agency?
- Was testing of silted material done by contractor before initiation of desiltation of Mundeswari river and other 41 drainage channel?
- Was detail disposal plan prepared and implemented accordingly?

Regulatory Compliance:

- Has contractor/ implementing agency has obtained and regularly updated all regulatory permissions?
- Does project violate any related environmental or social laws of State Govt. of West Bengal or Govt. of India
- Has contractor obtained permission from Gram Panchayat or Local Governance before establishment of Camp or storing of waste material?

Implementation of ESMPs:

- Whether all ESMP measures were followed during project implementation?
- Whether EHS measures are adopted as per plan?
- Was equipment/ machineries maintained properly and pollution testing (PUC) done regularly?

Monitoring of E&S aspects in project activities:

- Is the SPMU/ DPMU/ DPIU undertaking periodic and regular monitoring of the E&S implementation in the project activities?
- Has contractor prepared and submitted all monthly report on ESMP implementation on time?
- Has DPMU & SPMU prepared and submitted monthly and quarterly report?
- Was half-yearly assessment was done by SPMU on ESMP implementation?
- Was testing of environmental parameters carried out on regular basis?

Institutional arrangements for management of E&S aspects:

- Are the E&S Specialists at the SPMU and DPMU available?
- Whether M&E agency was engaged for entire project implementation?

Capacity building arrangements for management of E&S aspects:

- What training programs on E&S aspects have been organized for the SPMU and DPMU staff?
- What training programs on E&S aspects have been organized for the contractors?

The format for the 'Audit Report on ESMP Implementation' is provided in Annexure- 25(b).

Chapter 11: Stakeholder Consultation

11.1 Approach

Stakeholder consultation is an integral part of the environmental and social assessment which provides inputs for the preparation of Social and Environment Management Plan (ESMP). The overall objective of such consultations was to document the concerns of the stakeholders with specific reference to the project planned interventions. The consultation meetings were organized basically for two important purposes, i.e., (1) to share project objectives and proposed project interventions with the identified stakeholder groups and (2) to consult with the stakeholders and document their concern, with particular reference to social and environmental impacts of the proposed project interventions. During the field assessment, community consultations were taken up as an integral part of social and environmental assessment process of the project. Public participation has been viewed as a continuous two-way process, i.e., developing people's understanding on the project, activities and process of ESIA and capturing their opinion on expected environmental and social concerns / issues.

To understand the expected project benefits / risks and people's perception on the project, field visits were conducted to different places within the planned project jurisdiction. In the process of assessment, mapping of stakeholders was done in the visited areas to understand how the project is going to impact upon the stakeholders. The field visit and stakeholder consultations were conducted in five project districts, namely Bankura, Bardhhaman (E), Bardhhaman (W), Hooghly and Howrah. The interaction with different stakeholders covered farmers of different social and economic categories, women group like SHG, fisherman, people / households expected to be affected due to the project, local service providers etc. in project districts to understand their concerns.

11.1.1 Project Area Coverage under Assessment

In the process, stakeholder consultations were carried out in all the five project districts, covering different stakeholders such as farmers of different holding category, local service providers, state and district level line departments and agencies, extension institutions (for example, ATMA and Krishi Vigyan Kendra) etc. Consultation was also held with Local office of WWF to confirm presence of vulnerable/ endangered flora and fauna species within project area. Potential impact as well as mitigation measures for each identified vulnerable species also were discussed thoroughly. Detail discussion was held with West Bengal Bio-diversity Board and Dept. of Fishery in the process of impact assessment. The details of consultations held in the five districts are given in Table 98.

11.1.2 Consultation with Potential PAFs / PAPs:

The consultation meetings were conducted with the encroachers / squatters who have the establishment near the left embankment of Damodar, Mundeswari, Hurhura and Rampur Khal and right embankment of Damodar. Discussion was primarily on project planned improvement and strengthening measures and its anticipated impact on their livelihood, accessibility to utilities and services. District level workshop/s were conducted in each project district during finalization of project activities. Environmental and social concerns of each project activities were thoroughly discussed to find out suitable project alternatives. Generic environmental and social concerns of each alternatives were disseminated among all stakeholders to bring out baseline environmental and social concerns.

11.1.3 Focus Group Discussion

A number of Focused Group Discussions (FGD) were conducted with the villagers residing adjacent to the aforementioned embankment and in different project locations in the DVC command area to understand their opinion on the project dimensions. Opinion of SHG / FPO local CBOs were also noted during FGD. Discussions were conducted at different points of time during the assessment phase. The

discussions were primarily related to the project and its activities, people's current livelihood engagement and expected environmental and social implications of the project. Project activity wise generic environmental and social issues were discussed with different people / groups and location as well as activity specific environmental concern were captured. However, people/ community were much more interested about project activities without enough environmental and social concern. The details of community consultations/ FGD held in the five districts are given in the below table.

District	Date	Place	No. of Participant	Name of Participant
Bankura	20 th March, 2018	Vill Kendra Bedia, G.P Kharari, Bargora	7	 Mrs. Riju Datt, 2. Thulikala Dutta, Mrs. Mita Roy, 4. Mrs. Susma Roy, Prodeep Roy, 6. Sanjib Dutta, Rathin Rakshit
	21st March, 2018	Vill Patrasayer, GP Patrasayer, Block- Patrasayer	8	Female: 1. Simanti Murmu, Male: 1. Sk. Imam, 2. Siraj Mallik, 3. Ajizul Mallik, 4. Sushanta Murmu, 5. Akbar Midda, 6. Sk Hafijul, 7. Nur Alam Midda
	21st March, 2018	Vill. – Baganpara, GP Patrasayer, Block- Patrasayer	7	 Mrs. Sukhir Hansda, 2. Mrs. Sakuntala Murmu, 3. Mrs. Putul Baski, 4. Mrs. Keya Hembrom 5. Mrs. Krishna Murmu, Mongal Baske, 7. Kanchan Hansda,
Purba Bardhhaman	11 th March, 2018	Vill Bizara, GP Amodpur, Block- Memari-I	6	 Mrs. Bhabna Sadhukha, 2. Mrs. Fatema Bibi, Nilanjan Rudra, 4. Mafik Mahammad, Seikh Ysuf, 6. Seikh Ansar Ali
	11 th March, 2018	Vill Shajpur, GP Shamsundar, Block- Raina-1	7	 Mrs. Chandana pandit, 2. Mrs. Suchitra Dutta, 3. Samar Dutta, 4. Dilip Mandal, 5. Sunil Mallick, 6. Madhu Sudan Bag, 7. Chanchala Majumdar
	22nd March, 2018	Vill Tilkoria, GP Jarugrame, Block- Jamalpur	9	 Atanu Mandal, 2. Somnath Ghosh, Raghupati Ghosh, Chinmay Ghosh, 5. Tanmay Ghosh, 6. Mahadeb Bhumik, Debashis mondal, 8. Kuntal Ghosh, Bimalendu Dey
	22nd March, 2018	Vill Kaligram, GP Belkash, Block- Bardhhaman- 1	11	 Tina Ghosh, 2. Buddhadev Gorai, Joydev Gorai, Saif Ahammed Mirza, Sahalom Mirza, 6. Sk Robiul Alam, Samir Pandit, 8. Jaydeb Ghorui, Naba Ghoroi, 10. Sanat Majhi, Jagai Loher
Paschim Bardhhaman	21st March, 2018	Vill Malandighi, GP Malandighi, Block- Kanksa	7	 Female: 1. Mrs. Ila Mukherjee Male: 1. Tapan Kesh, 2. Avijit Garai, 3. Mr. Prahlad Chandra, 4. Mr. Parimal Kumbhakar, 5. Monasa Ruidas, 7. Uday Badyakar
	21st March, 2018	Vill Kuldiha, GP Molandighi, Block- Kanksa	6	 Mrs. Sabita Mallik, 2. Mrs. Chandana ruydas, Sannasi Hazra, 4. Ajit Hazra Bhujanga Roy, 6. Nitai Mondal
Hooghly	13th March, 2018	Vill Nandanpur, GP Jagatpur, Block- Khanakul- II	10	 Female: 1. Tukun Kar 1. Sasanka Shekhar Dolui, 2. Prasanta Majhi, 3. Sishir Dolui, 4. Bhaskar Dolui, 5. Rabibdranath Mandal, 6. Ashok Bera, 7. Bibhutibhusan Kar, 8. Ashok Kumar Samanta, 9. Utpal Bera

Table 98: FGD with stakeholder community

District	Date	Place	No. of	Name of Participant
			Participant	-
	13th March, 2018	Vill Fatepur, GP Chilidangi, Block- Pursura	7	 Shyam Sundar Mandal, Sushanta Sasmal, Ganesh Chandra Dhank, Mrinmoy Bera, 5. Gopinath Ghosh, Subhendu Adhikary, Raghudeb Mondal
	13 th March, 2018	Ratanpur, Kather Pool, Singur II, Singur II	6	 Mrs. Sita Soren, 2. Mrs. Kabita Soren, Mrs. Tusumani Saran, 4. Bappa Hembram, Bapi Dule, 6. Srikanta Kisku
	14th March, 2018	Vill Ratanpur, GP Singur-II, Block- Singur	8	 Mamoni Soren, 2. Mrs. Sita Soren Ganesh Nayek, Sandip Jana, 3. Kartik Nayek, Ashok Rui Dash, 5. Susanta Manna, Mr. Srikanta Kisku,
	10 th May, 2018	Vill Kashipur, Samaspur II, Dhania Khali	5	 Kripa Sindhu Ghosh, 2. Madan Mohan dey, Narayan Santra, 4. Lakshan Santra, Nishapati Ghosh
	14 th May, 2018	Vill Kulgachia, Ghospur, Khanakul I	6	 Mita Jana, 2. Bharat Maity, 3. Satya Pramanik, 4. Sankar Pramanik, 5. Asit Jana, Rabindra Duari
	14 th May, 2018	Vill Kulat, Ghospur, Khanakul I	6	 Padmalochon Sasmal, 2. Sital Roy, Debendo Dayari, 4. Narayan Manna, Ganteswar Parui, 6. Subrata Manna
Howrah	11th March, 2018	Vill Sarpai, GP Banichak, Block- Amta-I	9	 Kanika Dalui, 2. Mamuni Dalui, Dipa Paramanik, 4. Dipali Dalui, Aruti Dalui, 6. Animesh Roy, Raj Kumar Patra, 8. Tapan Dalui, Raghunath Dalui
	11th March, 2018	Vill Kankari, GP Pancharul, Block- Udayanarayanpur	7	 Sujala Koley, 2. Gita Santra, Mohali Baruai, 4. Sanat kabati, Nakul hazra, 6. Kirtik Khanran, Modhon Karti
	12th March, 2018	Vill Rajapur, GP Bonibon, Block- Uluberia-II	7	 Sampa Mondal, 2. Pramila Patra, Aparana Mandal, 4. Ranjan Ghorui, Alaka Mondal, 6. Dipika mondal, Gora chand Gohri
	17 th March, 2018	Baidyanathpur, BB Pur, Bagnan-II	7	 Kajal Khanar, 2. Promila Pattna, Kaplana Dhak, 4. Susanta Jashu, Abhijit Garami, 6. Surajit Maji, Atanu Mondal
	8 th September, 2018	Dihivursut, Bus Stand, Block- Udayanarayanpur	7	 Prasanta Kara, 2. Adhir Samai, Mohananda Dhok, 4. Ranjit Samanta, Raju Adhikari, 6. Pradip Roy, Radha Dhok
	8 th September, 2018	Dihivursut, Bus Stand, Block- Udayanarayanpur	5	 Biswanath Kara, 2. Dilip Bhakta, Ratikanta Maiti, Subhas Maiti, Gunadhar Kara

11.1.4 Consultation Meeting with Govt. Departments

A range of consultation meetings were organized with local officials of different departments to understand their views on different aspects of the project. Stake-holders departments who have specific interest / stake in proposed project from environmental and social dimensions are listed below.

- 1. Department of Agriculture
- 2. Dept. of Agri-marketing

- 3. Dept. of Fisheries
- 4. Water Resources Investigation & Development Department
- 5. Department of Horticulture and Food Processing
- 6. Department of Irrigation
- 7. West Bengal Pollution Control Board
- 8. State Water Investigation Directorate
- 9. West Bengal Biodiversity Board
- 10. Department of Forest
- 11. Institute of Environmental Studies & Wetland Management (IESWM)
- 12. West Bengal State Electricity Distribution Corporation Limited (WBSEDCL)
- 13. West Bengal State Watershed Development Agency
- 14. University of Calcutta

11.2 Stakeholder's Concerns / Opinion

The ESMP addresses all such issues that are identified to have potential for adverse impact. The plan takes care of encroachment and land alienation issues building upon avoidance principles. Involvement of small and marginal holders is ensured through inclusion and equity norms in different project activities. Further, women participation and their safety and security are addressed in the camp (labour camp) establishment and management plan. Pollution and environment related issues are taken care in the ESMP under environment management plan.

Local communities are much more concerned about project activities and infrastructure facilities to be provided under this project. Communities focus were mainly concentrated on encroachment related issues, land acquisition, loss of agricultural land and agricultural land pollution due to stocking of construction material on agricultural land. Majority of local peoples are expecting improvement of road infrastructure and construction of bridge along with flood management and irrigation modernization. Very negligible percentage of people are concern about environmental pollution during project implementation. All concerned govt. departments were very much active in their respective domain in terms of environmental pollution prevention and mitigation aspects. Stakeholder wise environmental and social issues and are tabulated below.

Component/ Stakeholders	Issues	Issue Addressed in ESMP
Community	Ũ	Desilted materials are mainly having sand, which can be used for backfilling of road, filling of low laying area. Silt test carried out by River Research Institute (RRI) has recommended safe use of desilted material.
	÷ • •	Desilted material will be used in filling of low- lying area, sold directly to different end users.
	elevation of a selected area of village so	Raising low land area using desilted material will not be a problem. It will reduce burden of desilted material disposal. Possibility will be explored before commencement of desiltation.
	· · ·	Possibility shall be explored during desiltation operation and dumped on agricultural land only after quality testing on interest of farmer.
	Damodar Left & Right, Hurhura Left may	Desilted material will temporarily be stored on setback zone and sold directly from there. However proper lining arrangement will be provided in case of temporary stocking in agricultural land. Crop

 Table 99: Environmental and social concern by different stakeholders

Component/ Stakeholders	Issues	Issue Addressed in ESMP	
Stakenoiders		compensation will be provided for any crop damage.	
	Many portions of Upper Rampur Canal are filled up due to human activity shall be desilted and connected with main stream.	Possibility will be explored under state funded	
		Based on the requirement, Government may enhance sand mining activity. Specialised contractor with previous experience of river desiltation will be engaged for Mundeswari desiltation.	
	Community facilities live bus stop, bridge will be damaged which may impact on people on a short term.	List of community properties expected to be damaged are already identified. Avoidance principle will be followed and required precautions will be taken during construction. However, in unavoidable situation, all such facilities will be relocated / re-constructed by the implementing entity / concerned department. WBMIFMP will ensure reconstruction or shifting of such facilities.	
	either side of embankment shall not be	Temple/ burning ghat will be avoided with design alternative. Strengthening and protection work will be carried out on opposite site of such	
	of water in Upper Rampur Khal. Rotting		
	There exists one sacred grove (300 years old Banyan Tree) on Upper Rampur left Embankment at <i>Bhut Bhanga More</i> .	This portion is not coming under proposed work zone.	
	Contractor shall not store construction	Construction material will be stored on side of embankment keeping enough space for local commuters. Haul road will be provided for material transfer. Contractor shall obtain consent of land owner before stocking construction or demolition material for temporary period on agricultural land. Crop compensation will be provided in case of crop damage.	
	Construction labour shall not throw away any plastic bag/ materials to nearby agricultural field.	-	
	Operator shall be engaged at each outlet point to control irrigation structure	Automated gate operation at level 1 & 2 canal is considered under this project.	
	No private land shall be acquired	Project is not intended to acquire any private land However, RAP is proposed for encroachmen related issues, limiting to 5 m. on both sides of the embankment where flood wall with sheet pile and embankment strengthening work is proposed.	
	during construction and operation	bur Contractor will be appropriately oriented to engage local labour force in the work to the possible exten based on the required skill base. It will be a part of the contractor's obligation.	
		of Improvement in irrigation structure and system ro along with promotion of conjunctive water use will improve water availability.	

Component/ Stakeholders	Issues	Issue Addressed in ESMP	
Stakenoluers	season in current scenario which need to		
	on embankment of Upper Rampur Khal at	Eviction of encroachers is minimised by alternate design alternatives. However, compensation will be provided to all encroachers / squatters.	
		-	
		Only river desiltation activity is proposed for Mundeswari river. River desiltation activity will not affect tree located on embankment.	
	Ponds located on country side of Damodar left embankment may be affected due to strengthening work.	Protection wall will be provided against all such pond located on country side toe line.	
	Bamboo bridge located on Hurhura channel shall be converted to pucca bridge	This is not in line with project objective. Possibility will be explored under state funded projects.	
	location for use in summer season	Alternative measures are proposed under Irrigation Modernization, where there is precedence of Boro band construction.	
	construction of flood wall / embankment	Eviction of encroachers is minimised by alternate design alternatives. However, compensation will be provided to all encroachers / squatters.	
		12 km. of Rampur canal will be desilted. There are almost 110 canals flowing in Howrah and Hooghly district. 41 canals are considered for desiltation on priority basis. Possibility of Rampur canal desiltation will be explored under state funded project/s.	
	Horal) to connect with Mundeswari river.	There are almost 110 canals flowing in Howrah and Hooghly district. 41 canals are considered for desiltation on priority basis. Possibility will be explored under state funded projects.	
	Banstala.	Possibility will be explored under state funded project/s.	
	diversion with Madaria canal	Item has been dropped to avoid land acquisition issue.	
	Desiltation of Dakatia diversion channel	There are almost 110 canals flowing in Howrah and Hooghly district. 41 canals are considered for desiltation on priority basis. Possibility will be explored under state funded projects.	
	has been affected by Arsenic. The safe drinking water facilities shall be provided to all community and workers.		
	down to DPMU/ SPMU office each time. He suggested to include Panchayet Samiti	Bottom level of PRI system i.e Gram Panchayat is given 1st tier responsibility for grievance redressal. This is very common practice in West Bengal. GP member may resolve any grievance in consultation with other PRI members at higher	
		level. Canal resectioning, slope lining and renovation of	
		existing irrigation structures are proposed to improve irrigation facility.	

Component/	Issues	Issue Addressed in ESMP
Stakeholders	receive sufficient irrigation during non-	
	monsoon period.	
	•	Irrigation division has nothing to do with elephant attack. Matter may be placed before forest department.
		Entire stretch can't be PCC block lined with available fund. Critically affected portions are selected for PCC block lining.
Women	Contractor shall engage woman workers from nearby community including <i>Adivasi</i> community	Inclusion principles are made a part of the ESMP.
	Contractor shall provide equal wage for women workers and shall not force them to work during night time.	Equal wage for equal work will be followed and included in the plan.
		Included in ESMP as a part of labour camp and work site management plan.
	trafficking, sexual harassment in the work place during project implementation.	Workers camp site is proposed at least 500 meters away from nearby habitation. Contractor will provide separate toilet facility for women workers. Security guard will be posted at each camp site to restrict movement of local people within camp site.
River Research Institute	Sand mining from Mundeswari and other	Matter does not fall within jurisdiction of IWD. However, matter will be placed before State Environmental Department or State Level Environmental Impact Assessment Authority (SEIAA).
		All location for flood wall construction with sheet pile and desiltation were arrived using MIKE 11, MIKE 21, MIKEFLOOD and MIKE 21FM software.
	No activity shall be carried out during monsoon season and night time	All activity proposed under WBMIFMP project will be carried out only during non-monsoon season.
		Alternative measures are proposed under Irrigation Modernization, where there is precedence of Boro band construction.
		All such cross bund shall be removed and cleaned
Dept. of Agriculture	decreasing day by day. Taro root cultivation was predominant in Thaliya, Joypur, Dihivursut and Udainarayanpur & Janghipara block. Taro root cultivation requires huge water.	Embankment breaching and inundation will reduce due to Armouring of Damodar Right Dwarf Embankment. This will help in increasing agriculture practice during Monsoon season. Crop diversification and promotion of hybrid cultivation is proposed under this project. Matter may be considered under activities proposed by Dept. of Horticulture and Food processing industries.
	Howrah and Kolkata to work in industry.	This may attract agri-labour to work in local region.
	cultivation due to regular occurrence of flood at Howrah and Hooghly district.	
	left, right gets water-logged for 3-4 times	Proposed re-sectioning or canal and flood management activities will increase water bearing capacity of river/ canal which in turn will reduce probability of flooding/ inundation. Desiltation of

Component/ Stakeholders	Issues	Issue Addressed in ESMP		
		Mundeswari and other 41 canal is proposed under this project to increase water bearing capacity of these canal/ river.		
	predominated in Kumar Chak, Sim Chak area of Damodar Left embankment, has decreased due to regular inundation.			
West Bengal Pollution Control Board (WBPCB)		Project authority or contractor will contain all kind of consent from WBPCB before commencement of any such work.		
	be carried out during implementation.			
	finalised before commencement of desilting operation.	Site suitable disposal plan will be prepared by contractor. Desilting operation will be commenced only after approval of disposal plan by SPMU.		
	ratios against felling of 744 nos. tree with more than 50cm GBH shall be prepared along with implementation mechanism.	Responsibility of afforestation is given to implementing contractor. Avenue plantation will be done alongside of earther embankment where there is no PCC block lining. However, contractor will prepare site specific plan in consultation with local people and IWD and engage Forest Dept. for compensatory plantation.		
Dept. of Fishery	Livelihood of many local fisherman are dependable on Damador river may affected due to proposed project.	Work will be carried out mainly in non-monsoon season- when river/ canal remains dry. However, cage based pisciculture will be promoted under this project.		
	Fisher community will be affected during restoration, desiltation activity.	Desilting activity will be carried out only during non-monsoon season, when canal/ river remains almost dry. Cage based pisciculture will be promoted under this project.		
	predominant in Howrah district, has	Construction of flood wall, embankment strengthening will reduce occurrence of flood, which in turn may help in motivating prawn cultivation.		
	No natural fish breeding hot-spot is recorded on Damodar or Mundeswari river. However, fish breeding is observed mainly at meandering and confluence points. Fish breeding may be affected due to re-sectioning/ cross band for dewatering purpose/ river desilting operation.	Any of project activities will not be undertaken during monsoon period. Any adverse impact is not anticipated due to any of project activities. Increased river flow due to re-sectioning/ desilting may improve the environmental condition of fish breeding.		
Dept. of Forest	river/ canal embankment will be felled during construction activity. Compensatory tree plantation shall be done in local villages/ along embankment.			
	permission shall be obtained for tree	Contractor in association with project authority will carry out tree count survey and respective DPMU will obtain permission from dept. of forest. Compensatory tree plantation will be carried out along the embankment.		

Component/ Stakeholders	Issues	Issue Addressed in ESMP
West Bengal State Electricity Distribution Company Limited		Lamp/ electric post will be shifted by concerned electric department before or during construction work.
(WBSEDCL)	Electric supply will be discontinued during shifting of electric pole.	Impact will be temporary in nature.
Central Ground Water Board (CGWB)		Increase in surface irrigation system will help to reduce ground water exploitation and promote conjunctive water use.
	Rabi & Boro season. However, irrigation from pond is costlier than mini tube well.	Increase in surface irrigation system will help to reduce ground water exploitation and promote conjunctive water use. Artificial recharge will be promoted only in semi-
		critical blocks. Initially Jamalpur (Jogram) and Memari is considered for promotion of artificial recharge. However, final location will be selected after yield testing.
State Water Investigation Directorate	Upper Rampur Khal due to Jute rotting activity in canal water.	Jute farmers may adopt ribbon retting, a method of rotting the plants with less water and in shorter time. This will reduce canal water pollution.
(SWID)	pollution, posing threat to fish and other aquatic creatures specially in Upper	Jute farmers may adopt ribbon retting, a method of rotting the plants with less water and in shorter time. This project does not intend to enhance any kind of pollution. Cage based pisciculture will be promoted under this project.
West Bengal Bio- diversity Board, GoWB	Endangered or Threatened species like Fishing Cat, Mongoose, Asian Small	Impact on these endangered/ threatened species are identified and mitigation plan is proposed accordingly.
	Monitor Lizard, etc., in addition to several species of birds including the White-eyed Pochard are found in lower Damodar	implemented during day time. Vibration arrangement to be made by contractor to allow species to come out from cave and migrate to
	be adopted specially during desiltation of Mundeswari river. Dept. also suggested to	Mixed plantation with locally grown tree species is proposed for afforestation. Improved verities of locally grown high value crop will be promoted under this project.
		Desiltation activities will be carried out only during non-monsoon period. However, consultation with Dept. of Fishery has revealed non-presence of any such natural breeding point on Mundeswari river as it remains almost dry even during monsoon period, until the discharge is more than 40,000 cusec.
WWF India, West Bengal State Office	Possibility of dolphin's seedling in Damodar river during monsoon shall be examined properly. In general, Dolphin gets badly injured during their movement	
	in the sluice gate.	Consultation with Bio-diversity board has not revealed any such possibility of Dolphine in Damodar river.

Component/ Stakeholders	Issues	Issue Addressed in ESMP		
		Moreover, dry desiltation will be adopted only during non-monsoon period.		
Sand Miners	desiltation may be carried out to reduce burden of disposal of desilted material. Sand layer and soil mixed sand layers may be segregated in this way at source itself. Soil mixed sand material will be used in filling purpose and sand material will be used for construction purpose. Phase wise	 Possibility of layer wise desiltation was already discussed during project formulation stage and discarded owing to non techno-economic feasible option. However, matter will further be discussed during meeting with interested bidding contractor. If contractors can come up with feasible techno-economic solution, matter will be considered and included in bidding condition. 5 – 19 km. chainage of Mundeswari River will be desilted in 1st phase and remaining portion in 2nd phase. 		

A state level consultation workshop was conducted to share ESMP documents. Attendance sheet and summary report of findings are attached in Annexure- 19.

11.3 Opinion Categorization

Table	100.	Concerns	10	ninion	of	Stakeholders
rubie	100.	concerns,		pinion	<i>U</i> J	Siukenoiuers

	Project Stage	Environmental	Social
1	Pre- Implementation	land is common phenomenon at	No land shall be acquired under the project; Compensation shall be provided for any kind of relocation or loss of assets as per GITANJALI Scheme of Govt. of West Bengal;
			Spreading of water borne diseases after flood is commonly observed which need to be addressed;
2	Implementation	Avenue plantation shall be done on entire stretch of canal/ river;	No activity shall be carried out during monsoon season and night time;
		embankment without disturbing road transportation;	Contractor shall engage woman workers from nearby community;
			Contractor shall provide equal wage for women workers and shall not force them to work during night time;
		Construction labour shall not through away any plastic bag/ materials to nearby agricultural field;	Separate toilet block shall specifically be provided for women workers;
		Mud / clay portion of desilted material shall be used for filling up, strengthening	Small temple located on embankment shall not be disturbed at any circumstances;
		and raising of embankment and village road network;	Non-availability of sufficient agricultural value chain actors for different crop may not support project component on crop diversification. So, a

		Sand mining from Mundeswari and other canals shall strictly be restricted;	suitable mechanism should be developed for agribusiness promotion (Agriculture).
		other canais shall strictly be restricted,	agriousmess promotion (Agriculture).
		All meandering pond shall also be	
		desilted to increase storage capacity;	
3	Post-		Proper water delivery schedule and mechanism
	Implementation	nearby park, picnic spot may be done;	shall be developed and maintained to equally distribute water among tail as well as head users;
		Operator shall be engaged at each outlet	
		point to control irrigation structure;	Spreading of water borne diseases after flood is commonly observed which need to be addressed
		Construction of Boro band shall not be	appropriately;
		permitted within river bed, it aggravates	
		flood damage;	Loss of standing crop in Bankura district by periodic attack by the wild elephants for which
		Ground Water table is depleting rapidly due to excessive use of shallow tube	
		well;	Modernisation of irrigation infrastructure will ultimately lead to more agriculture coverage
		There is regular occurrence of pump failure during summer season.	which could trigger excess use of pesticide and fertilizer. Practice of vermi-compost may be introduced;
			Less or almost non-availability of irrigation water during Rabi & Boro season in current scenario which need to be focused upon;
			Emphasis should be given for agribusiness promotion

11.4 Issues addressed in ESMP

The ESMP addresses all such issues that are identified to have potential for adverse impact. The plan takes care of encroachment and land alienation issues building upon avoidance principles. Involvement of small and marginal holders is ensured through inclusion and equity norms in different project activities. Further, women participation and their safety and security are addressed in the camp (labour camp) establishment and management plan. Pollution and environment related issues are taken care in the ESMP under environment management plan. Further, to mitigate the adverse impact of the use of pesticides, project may support in promoting IPM with focus on adoption of other means of treatment when crop loss is above economic threshold level.

Environmental Issues	Addressed in ESMP	Social Issues	Addressed in ESMP
Addressing water logging in	This is a major component	No private land shall be	Project is not intended to
agriculture land	of the project to restrict	acquired	acquire any private land.
	water logging / flooding.		However, RAP is proposed
	Implementation of		for encroachment related
	measures in an		issues, limiting to 5 m. on
	environment friendly		both sides of the
	manner is covered in the		embankment.
	ESMP.		
Avenue plantation shall be			
done through entire stretch	*	-	is elaborated in detail in
of canal/ river	e e	relocation or loss of	RAP which will be as per
	biodiversity.	assets	the State Govt. norms.
	The plan restricts mono		Note: Compensation shall
	species plantation and		be provided for any kind of
	gives importance to		relocation or loss of assets

Table 101: Issues Addressed in ESMP

Environmental Issues	Addressed in ESMP	Social Issues	Addressed in ESMP	
	consultation with the local		as per GITANJALI Scheme	
	people during plantation.		of GoWB;	
Any construction or waste material generated during construction shall not be stored on nearby agricultural field, rather it shall be stored	for disposition of debris /	borne diseases after flood is commonly observed which need to be addressed		
on inner side of embankment without disturbing road transportation Desilted sand materials shall	Reuse / disposal plan	appropriately No activity shall be	Periodic health check-up camps to be organized for workers staying in labour camps. ESMP suggests specific	
not be stored or thrown away to nearby agricultural field	suggested for desilted material	carried out during monsoon season and night time	activities which will not be taken up during night and monsoon period.	
Construction labour shall not throw away any plastic bag/ materials to nearby agricultural field	covers labour camp management including sensitisation of workers on this aspect.	construction and operation	appropriately oriented to engage local labour force in the work to the possible extent based on the required skill base. It will be a part of the contractor's obligation.	
desilted material shall be	done after soil testing and its usability in such works.	where encroachment has occurred, shall be avoided from	Avoidance as one of the principles and in cases, where it is highly necessary for the project and cannot be avoided, RAP will be followed.	
Mundeswari and other river shall strictly be restricted	capacity and flood control is part of the project intervention and ESMP suggests scientific management of sediments and its disposal	woman workers from nearby Adivasi community	made a part of the ESMP	
All meandering pond shall also be desilted to increase storage capacity	project. However, measures will be taken to restore / rehabilitate the ponds that are falling within the working zone.	equal wage for women workers and shall not force them to work during night time	will be followed and included in the plan.	
embankment and nearby park, picnic spot may be done	measures for ROW is made a part of the environment restoration and improvement plan.	shall specifically be provided for women workers	management plan.	
Operator shall be engaged at each outlet point to control irrigation structure	structures, no manual operator will be required.	embankment shall not be disturbed at any circumstances	envisaged to get affected by the project.	
schedule and mechanism shall be developed and	structures and scientific regulatory mechanisms	organisation / Gram	For water management, local farmers organisation will play a role along with GP.	

Environmental Issues	Addressed in ESMP	Social Issues	Addressed in ESMP
Construction of Boro band			
shall not be permitted within	· •		1 7
river bed, it aggravates flood			-
damage	will reduce.	70% subsidy	irrigation promotion is made a part of the ESMP.
		-	Crop diversification will
depleting rapidly due to			
excessive use of shallow	-		-
tube well. There is regular occurrence of pump failure		introduced	suggests adoption of IPM to minimize pesticide related
during summer season	conjunctive water use		impact.
			Improvement in irrigation
			structure and system along
		water during Rabi &	1
			conjunctive water use will improve water availability.
		be focused upon	improve water availability.
		•	Agribusiness promotion is
		-	one of the interventions of
		promotion	the project.

11.5 Information Disclosure

The draft ESMP will be disclosed for public knowledge through the website of the IWD and the World Bank. The Executive Summary of the ESIP will also be disclosed in both Bengali and English languages in the web. Following information shall be displayed / disclosed / disseminated, wherever applicable.

- i. Project specific information need to be made available at each project site (hard / soft / display);
- ii. Project information brochures shall be made available at all the construction sites as well as the office of SPMU / DPMU / DPIU and the office of Engineer in charge.
- Reports and publications, as deemed fit, shall be expressly prepared for public dissemination e.g., English versions of the ESIA, EMP and RAP and Executive Summary of ESIA, EMP and RAP in local language.
- iv. Wherever civil work will be carried out a board will be put up for public information which will disclose all desired information to the public, as a part of pro-active and Suo-motto disclosure, transparency and accountability.
- v. All information will be translated into local language and will be disclosed to the public through the Panchayat, District Magistrate's office, concerned project offices, websites of IWD.

Chapter 12: Capacity Building

Effective implementation of the safeguard measures requires proper understanding of the implementing entities and their capacity to manage these aspects in an acceptable manner. The project will take proactive measures to improve the understanding of the project personnel at SPMU, DPMU and DPIU level and building the capacity of the contractor/s engaged to carry out the activities. The IWD, through its SPMU will organize training and workshops for the project implementing entities, i.e., SPMU, DPMU, DPIU, Contractor and other Govt. agencies associated in the project execution. Apart from inhouse training, the design of capacity building would also include field / site visit and interaction. The key stakeholders to be covered under capacity building measures are;

- 1. Training of the IWD team at State and district level, including the field personnel of the project;
- 2. Training of the PMC staff
- 3. Training of the DPMU and DPIU Staff
- 4. Training of the Contractor and its staff
- 5. Training of officials of other line depts. such as Agriculture and Agri-marketing dept.

12.1 Strategy for Capacity Building

The project will adopt following strategy for building capacity of the associated implementing institutions / agencies.

- 1. The training and capacity building strategy will form as integral part of the project management procedure at the SPMU / DPMU level.
- 2. There will be Capacity Need Assessment (CNA) of the officials and contractors on current understanding of environment and social management and safeguard measures;
- 3. The training curriculum will be designed based on the findings of the CNA;
- 4. Training will be organized for the identified stakeholders, covering practical issues and challenges, in line with the designed training module;
- 5. The capacity building will involve training in-house and field / site visit and consultation;
- 6. Experts from different institutions may be engaged to conduct training. In case of requirement, IWD may collaborate with National / State level institutions for organizing / imparting training;
- 7. Capacity building will be taken up from the inception of the project activity till the end of implementation stage;
- 8. A schedule for capacity building activities will be prepared and executed during the life of the project.

12.2 Capacity Building Plan

The SPMU-WBMIFMP may collaborate / engage with different National and State level institutions to facilitate the training program to be organized at the State and district levels.

SN	CB Theme	Training / Orientation / Workshop Aspects	Periodicity	Duration	Project Level	Participant Category
1	Concept and Contextual Relevance of ESIA / ESMP	 National and State Environmental Acts / legislations World Bank's safeguard Policies Implementation, Monitoring and Supervision Mechanism 	Inception of the Project	3 Days	State Level	SPMU DPMU DPIU

Table 102: Capacity Building Plan

SN	CB Theme	Training / Orientation / Workshop Aspects	Periodicity	Duration	Project Level	Participant Category
		 Social and Environmental Audit Provision made in Contract Documents 				
2	Implementation of ESMP	 Salient Features of ESMP Identification of Environmental and social issues Addressing environmental and social impacts Preparing mitigation plans Implementation Mechanism Monitoring Mechanism Roles and Responsibilities of different Stakeholders 	Pre- Construction Stage	3 Days	State Level	SPMU DPMU DPIU
3	Implementation of ESMP	 Identification of Environmental and social issues Addressing environmental and social impacts Preparing mitigation plans Implementation Mechanism Monitoring Mechanism Roles and Responsibilities of different Stakeholders 	Construction Stage	2 Days	District Level	Contractor and its Officials
4	Good Practices and Learning Workshops	Good Practices and Learning by Project Components on Environment and Social Management	Once per year for Five Years	2 Days	State Level	SPMU DPMU DPIU Contractors
(SPM		g programme on regular interval to raise	e awareness of co	onstruction w	orkers on I	EHS aspect
and W		 Sources of health and fire hazard List of flammable items Mock drill on fire fighting Mitigation measures to deal with occurrence of fire Use of PPE Training on first- aid facilities Reporting of accident Waste Management Camp and work-related sanitation 	two months	1 day	Contract package wise/ or camp site wise	All workers
6.	workers on Code of Conduct	 Dealing with local community Dealing with local community Respecting culture of local community and migrant labour Restricted practices like fishing, hunting Non-permitted items under WBMIFMP Reporting system on siting of endangered / wild animals and "Chance finding" Waste management plan Description must here 		1 day	Contract package wise/ or camp site wise	

* Note: Training Plan on ESMP Implementation must be included in the Contract Package Specific ESMPs

Chapter 13: Grievance Redressal Mechanism

Effective grievance redressal mechanism gives an opportunity to the organization to implement a set of specific measures to ensure good governance accountability and transparency in managing and mitigation of environmental and social issue of a particular project. This consists of defining the process for recording/receiving complaints and their redressal in respect of environmental and social matters.

An integrated system will be established with Grievance Redressal Cell (GRCs), with necessary officers, officials and systems, at the SPMU-IWD level. Grievances, if any, may be submitted through various mediums, including in person, in written form to a noted address, e-mail, or through direct calls to concerned official/s. The Social / Environmental Expert in the concerned agency shall be responsible for coordination of grievance/complaints received.

The grievance redress mechanism would be in place since the inception of the project till its life. A platform for grievance redressal should be organized and its regular meetings will be conducted so as to allow people to put forth their grievances, if any. It will help the appropriate authority to find solutions and amicably address the issues. The project, apart from web-based system, will also have three-tire grievance redressal mechanism, i.e., (1) at the project site level (up to DPMU level), (2) State level (SPMU level) and (3) Judiciary level.

Web based grievance mechanism¹⁰: In case of grievances received through toll free number or webbased system, a person will be made in-charge of screening and resolution of the same/communicating with the concerned divisions for resolution of the same. The person in-charge based on nature of complaint, will forward the same to the concerned official. A receipt or a unique number will be generated for all such complaints. The complainant will follow up based on that unique number. All calls and messages will be responded within two weeks. If response is not received within 15 days, the complaint will be escalated to project head.

Tier I: Under this project, the local Gram Panchayat and Community level organizations will serve as the first-tier mechanism to handle complaints and grievances. The local Sarpanch of the Gram panchayat will be the focal point who will receive, address, and keep record of the complaints and feedbacks. The grievance focal point will first review the grievances submitted. If grievances or disputes cannot be solved at the GP level within 30 days of the submission of the grievances, the issue will be brought to DPMU level for mediation. DPMU is expected to inform aggrieved persons or parties to disputes of the resolution in 30 days.

Tier II: If the aggrieved person is not satisfied with the verdict of site level grievance cell, he or she can escalate the grievance to state level grievance cell. The tier II cell will be under the Chairmanship of Secretary, Department of Water Resources. The other members will include Chief Engineer; Project Director and Environmental and Social Officer of the Project. The second level of grievance cell will provide its view within 30 days of receiving the grievance.

Tier III: The aggrieved person if not satisfied with the verdict given by State level grievance cell, will have the right to approach the Judiciary. Project will help the aggrieved person in all respect if person wants to approach the judiciary.

¹⁰ IWD website will include a link where affected person(s) can register their complaints online. A telephone number will also be on the website of IWD and the project sites, so that the general public can register their complaint with the SPMU office.

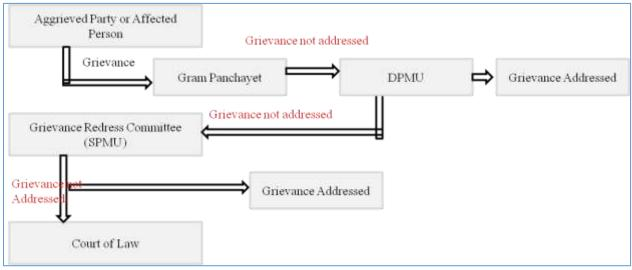


Figure 32: Overall project grievance redress mechanism

Table 103: Grievance Redressal Plan

SN	Grievance Redressal Measures	Duration (D)	Action Authority
Α	Web Based Grievance Redressal		
A.1	Receipt of grievance (Recording as per Code)	D1	Designated Person, SPMU
A.2	Scrutiny of grievance for action in terms of available	D1+3	Designated Person, SPMU
	Law/Act		
A.3	Forwarding the grievance to appropriate section for action	D1+4	Designated Person, SPMU
A.4	Examination of grievance by the section	D1+7	Designated Person, SPMU
A.5	Discussion with DPIU / DPMU / Contractor on grievance	D1+9	Designated Person, SPMU
A.6	Verification of authenticity of complaint by site visits and	D1+14	Designated Person, SPMU
	discussion with the person concerned.		
A.7	Address the grievance with an intimation to the compliant	D1+15	Designated Person, SPMU
B	General Grievance Redressal Route		
B.1	Receipt of grievance (GP Level)	D1	Sarpanch, GP Level
B.2	Discussion of the Sarpanch with the complaint	D1+2	Sarpanch, GP Level
B.3	Submission of grievance to Contractor for solution	D1+3	Contractor
B.4	Contractor resolves the issue if within its reach	D1+5	Contractor
B.5	Contractor forward the grievance to DPIU for Examination	D1+6	In-Charge, DPIU
B.6	DPIU examines the issue as per the applicable Law / Act	D1+9	In-Charge, DPIU
B.7	Verification of authenticity of complaint by site visits and	D1+12	In-Charge, DPIU
	discussion with the person concerned.		
B.8	Address the grievance with an intimation to the compliant	D1+14	In-Charge, DPIU
B.9	DPIU Forward the grievance to DPMU if out of reach	D1+15	APD-DPMU
B.10	DPMU examines the issue as per the applicable Law / Act	D1+18	APD-DPMU
B.11	Verification of authenticity of complaint by site visits and	D1+22	APD-DPMU
	discussion with the person concerned.		
B.12	Address the grievance with an intimation to the compliant	D1+23	APD-DPMU
B.13	DPMU Forward the grievance to SPMU if out of reach	D1+24	PD-SPMU
B.14	SPMU examines the issue as per the applicable Law / Act	D1+27	PD-SPMU
B.15	Verification of authenticity of complaint by site visits and	D1+34	PD-SPMU
	discussion with the person concerned.		
B.2	Address the grievance with an intimation to the compliant	D1+35	PD-SPMU

Chapter 14: Institutional Arrangement for Implementation of ESMP

Irrigation & Waterways Department (IWD) would be the nodal department for the implementation of West Bengal Major Irrigation and Flood Management Project (WBMIFMP). To manage and oversee implementation of the project, a dedicated State Project Management Unit (SPMU) and two District Project Management Units (DPMUs) will be constituted. The SPMU will be headed by a Project Director in the rank of Chief Engineer and the DPMUs will be headed by Additional Project Directors in the rank of Superintending Engineers (Civil). In addition to the dedicated SPMU and two (2) DPMUs, four Irrigation Divisions (i.e. Howrah Irrigation Division, Hooghly Irrigation Division, Bardhhaman Irrigation Division and Right Bank Irrigation Division) under the Irrigation & Waterways Directorate will be constituted for implementing field works of the project exclusively, and these Divisions will be designated as District Project Implementation Units (DPIUs) of the Department¹¹. The overall institutional arrangement for the implementation of the project is outlined in the diagram (Figure 33).

SPMU will be responsible for overall planning and implementation of the entire project. The SPMU and DPMUs will have different sub-units for their effective functioning. The SPMU and DPMUs will be staffed with the engagement of consultants, experts and various other categories of contractual staff to support the project.

IWD will be responsible for overall planning and implementation of the entire project. It will ensure that ESMP is followed during project implementation. The project management consulting (PMC) firm to be engaged under the proposed loan will have one experienced Senior Environmental and one Senior Social cum Gender development specialist at SPMU level and two (2) Environmental (Junior) and two (2) Social cum Gender development specialist (Junior) at DPMU level. Sr. Environmental and Social cum Gender development specialist will directly report to PD and Jr. Safeguard specialists placed at DPMU level will report to respective APD at DPMU level as well as Sr. Safeguard specialist placed at SPMU level. These experts will assist SPMU and DPMU in implementing and monitoring environmental and social mitigation measures as per ESMP. Safeguard specialist together will also assist SPMU in preparing semi-annual safeguards monitoring reports as required by the World Bank.

¹¹Orders for opening of new SPMU and DPMUs, manning of the Department staff in the said SPMU, DPMUs and also in DPIUs along with restructuring and redistribution of jurisdiction of these DPIUs have since been brought out in the Notification on Restructuring of the Irrigation & Waterways Department, vide No.12-W/2017-18 dated 8th August 2017 (Para-7 and Annex - 10 & 11 of the said Notification)

208

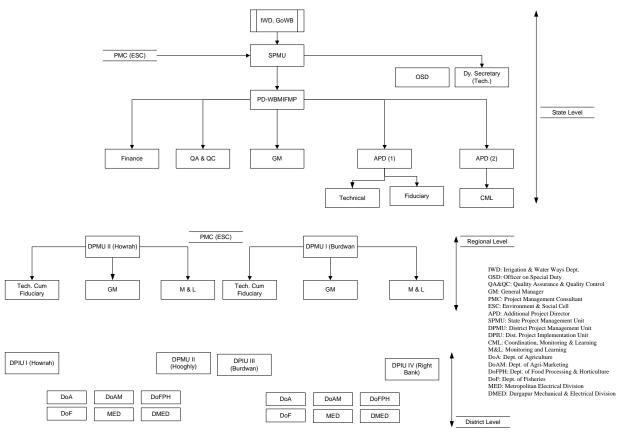


Figure 33: ESMP Implementation Structure

14.1 **Project Management Consultant (PMC)**

The Project / State Project Management Unit (SPMU) will engage a consulting firm, as Project Management Consultant (PMC) for providing technical support to the project and facilitate implementation of project framed activities. SPMU will ensure that ESIA is conducted and ESMPs are prepared and that the contract package specific Environmental and Social Management Plan and E&S Monitoring Plan is followed during project implementation. SPMU will make required institutional arrangement to ensure compliance of the project components as per the E&S Monitoring Plan. The project management consulting (PMC) firm to be engaged under the proposed loan will have one experienced Senior Environmental and one Senior Social cum Gender development specialist at SPMU level and 2 Environmental (Junior) and 2 Social cum Gender development specialist (Junior) at DPMU level. The environmental and social safeguard experts of the PMC will assist SPMU in updating/ modifying ESIA (including ESMP) and preparing contract package specific ESMP and its inclusion in bid document. Environmental and social safeguard experts will work closely with the SPMU, DPMUs and DPIUs, different institutional partners, facilitating agencies, project implementing agencies / line departments that are associated with the project from time to time. Safeguard experts will ensure that the project interventions are consistent with the agreed strategies and framework. These safeguard experts will assist SPMU and DPMU in implementing and monitoring environmental and social mitigation measures as per contract package specific ESMP and E&S Monitoring Plan. Safeguard specialist together will also assist SPMU in preparing semi-annual safeguards monitoring reports as required by the World Bank.

Specific roles of the PMC with regard to ESMP implementation would include the followings.

Preparatory Stage:

1. Preparing activity schedule in line with the ESMP;

- 2. Initial field visit to project sites and assessment of environmental and social aspects of project activities;
- 3. Discussion with different stakeholders, including implementing agencies (Dept. of agriculture, Food Processing and Horticulture, Fishery and Agri-Marketing) on safeguard measures and their expected role;
- 4. Finalizing TOR of the contractors incorporating safeguard measures to be taken;
- 5. Facilitate / organize training / workshops on safeguard measures for the stakeholders;
- 6. Designing study / assessment tools for periodic assessment, its piloting and finalization.

Implementation Stage:

- 1. Conducting periodic site visits and observe the measures taken as per the safeguard norms;
- 2. On the spot guidance to contractor / implementing agencies on safeguards;
- 3. Preparation of site-specific reports and sharing with SPMU-WBMIFMP;
- 4. Documentation of learning cases for sharing and dissemination;
- 5. Visual documentation of site-specific safeguard measures;
- 6. Tracking activity specific environmental and social monitoring indicators;
- 7. Organizing / facilitating refresher training courses for stakeholders;
- 8. Monthly and quarterly progress report preparation and submission to SPMU-WBMIFMP.

Post-Implementation Stage:

- 1. Consolidation of periodic monitoring reports;
- 2. Support in conducting environment and social audit;
- 3. Consolidation of good practice documents and its submission to SPMU-WBMIFMP;
- 4. Final sharing workshop on environment and social safeguard practices and its outcome.

14.1.1 Senior Safeguard Specialist at SPMU level (under PMC)

Environmental Specialist: The Environmental specialist at the SPMU level will look after environment issues in line with the ESIP. He/ she will guide the project team on environmental aspects and support in building environmental parameters to be built in the bids. He/ she will also guide the contracts and monitor their works with regards to ESMP implementation from time to time. In case of requirement, he/ she will prepare a detail environment management plan for different activities to be executed by the project. The expert will be guided by the Project Director and reporting to the Project Director directly. The detailed Terms of Reference for the Environment and Social cum gender development specialist is provided in Annexure-26.

Social cum Gender Development Specialist: The Social cum Gender development specialist at the SPMU level will be the responsible person to guide the overall process related to social and gender aspects. The district / sub-district level implementing agencies will execute and monitor the social / gender components in consultation with the Social cum Gender development specialist. She / he will be associated in the screening process of such activities that require eviction of encroachers/ squatters and/or involvement of women and/or need special focus on tribal involvement. She/he will monitor the social processes followed in execution of the planned activities and realisation of the social / gender inclusion parameters. She / he will be looking after social / gender aspects of the project, including monitoring of social / gender indicators and coordinating with different agencies / institutions. The expert will be guided by the Project Director and reporting to the Project Director directly.

14.1.2 Junior Safeguard Specialist at DPMU level (under PMC)

In the similar fashion like SPMU, there will be one Environmental Expert (Junior) and one Social cum Gender expert (Junior) at each DPMU level to facilitate and support in implementation of ESMP.

14.2 M&E Agency

Along with PMC, one M&E agency will be engaged to monitor and periodic evaluation of project implementation work. M&E agency will evaluate implementation of ESMP along with other monitoring activities. Agency will be responsible for conducting quarterly monitoring of environmental parameters for Air, Surface Water, Ground Water, Soil and Noise quality and mid-term as well as end-term evaluation of ESMP implementation.

14.3 Role of IWD Staff in Implementation of EMP

The concept of PMC is inculcated in to the project delivery design to support the SPMU in monitoring, supervision, reporting and documentation. So, primary role of PMC will be providing planning and monitoring support to the SPMU as per the project design. The PMC will play a major role in ensuring the effective implementation of the ESMP. The PMU officials, including the Project Director will play a crucial role in terms of ensuring the adherence of the project to the ESMP, taking periodic stock of the progress in this direction and amicable settlement of issues, if any with regard to environment and social aspects. Role and responsibility of key officials of the SPMU is discussed below.

The Project Director: The Project Director is having the overall responsibility of the project with regard to its planning, execution, monitoring and evaluation. The implementation of ESMP will be guided by him and will be the point person for reporting to the World Bank on environment and social safeguard measures and its outcome. He/she will take review of the progress periodically and discuss with the safeguard specialists from time to time on issues and its amicable solution. The grievance redressal mechanism at the State level will be steered by him/her. He/she will conduct periodic monitoring to assess the execution of safeguard measures and advising on required improvement, if any. He/she will also be coordinating with different relevant institutions / organization and Govt. departments for support and services.

APD-Technical: The Additional Project Director, Technical is responsible for preparation of bidding documents for works, supply of goods, consultancy & non-consultancy services, invitation of bids, acceptance and agreement. He will oversee the construction related mitigation measures, as per the ESMP such as management of construction waste, adherence of contractor to proposed safeguard measures during construction etc. He/she will advise the contractor to adhere to the environmental and social norms.

The APD-CML: The Additional Project Director, responsible for Coordination, Monitoring and Learning (CML) will support in monitoring and supervision of environmental and social safeguard measures from time to time and report to PD-WBMIFMP. She/he will coordinate with the safeguard specialists of the SPMU and DPMU and take stock of the situation.

14.4 Institutional arrangements by contractor

Each implementing contractor will appoint an Environment, Health and Safety (EHS) officer with graduate qualifications in Civil or Environmental Engineering with specialization and/or additional qualification in Occupational Health and Safety, and, at least 7 years of relevant experience. EHS officer will primary be responsible for compliance of workers EHS aspects at Camp as well as work site. He will also be responsible for implementation of EHS measures for different kind of allied project activities like material transportation, vehicular movement and etc. Summary of EHS compliance report shall also be included with "Monthly compliance report on ESMP implementation" submitted by contractors.

Table 104: Institutional Arrangement for ESMP Implementation

	Staff Position	Responsibility	Reporting To
State (SPMU)		Planning:	PD-
	Specialist	1. Review of site-specific plans from project perspective on environmental aspects;	WBMIFMP
	$(\mathbf{U}_{1}, 1_{2}, \mathbf{D})$	2. Review of DPMU / SPMU level plans and assessing the environment safety measures in planning;	
	(Under PMC)	 Providing inputs to DPMU and DPIUs on environmental planning and monitoring; Providing inputs to contractors on environmental safeguard measures; 	
		4. Providing inputs to contractors on environmental safeguard measures,	
		Capacity Building:	
		1. Facilitate in designing State level training programmes, preparing discussion notes and curriculum;	
		2. Preparation of training modules / manuals, if any, required for imparting capacity building training;	
		3. Imparting training / facilitating training / capacity building of different stakeholders;	
		4. Facilitate seminars / symposium / workshops etc. and appraising the audience on project specific environment management practices, key learning lessons etc.	
		Documentation:	
		1. Preparing guiding principles on case documentation and reviewing key learning documents prepared at DPMU / DPIU level;	
		2. Facilitate in developing different IEC materials on environment management and project specific safeguard measures;	
		3. Facilitate thematic studies / research on environmental aspects;	
		4. Finalizing learning cases for publication / reporting;	
		5. Conducting periodic field monitoring and assessing implementation of ESMP / mitigation measures by intervention category;	
		Monitoring, Supervision & Evaluation:	
		1. Monitoring the works of the contractors on environment safeguard measures and execution of mitigation measures;	
		2. Ensuring environmental monitoring in terms of soil testing, water testing, ambient air quality test, ambient noise quality	
		test etc. and compare the changes;Facilitate in conducting environment management audit during mid-term and end-line assessment;	
		 Facilitate in conducting environment management audit during ind-term and end-interassessment, Coordinating with Environment Specialist of DPMUs and reviewing the progress from time to time; 	
		 Liaison with relevant Govt. agencies and addressing their quarries, if any; 	
		Reporting:	
		1. Compilation of environmental reports of DPMU and DPIUs;	
		2. Preparing environment monitoring report for the project and its submission to PD-WBMIFMP / SPMU for onward	
	~	sharing with the World Bank;	
		Planning:	PD-
	Gender	1. Review of site-specific plans from project perspective on social aspects;	WBMIFMP

	Development Specialist	2. Review of DPMU / SPMU level plans and assessing the social inclusion and social safety measures;	
	Specialist		
	1	 Reviewing annual and segregated evacuation / resettlement plans; Providing inputs to DPMU and DPIUs on social planning and monitoring; 	
	(Under PMC)	 Providing inputs to Drive and Drives on social safeguard measures and inclusion aspects, focusing on tribal issues; 	
	(Under PMC)	 Providing inputs to contractors on social safeguard measures and inclusion aspects, focusing on tribal issues; Capacity Building: Facilitate in designing State level training programs, preparing discussion notes and curriculum; Preparation of training modules / manuals, if any, required for imparting capacity building training; Imparting training / facilitating training / capacity building of different stakeholders; Facilitate seminars / symposium / workshops etc. and appraising the audience on project specific social management practices, key learning lessons etc. Documentation: Preparing guiding principles on case documentation and reviewing key learning documents prepared at DPMU / DPIU level; Facilitate in developing different IEC materials on social safeguard measures; Facilitate thematic studies / research on social aspects (inclusion, work participation etc.); Finalizing learning cases for publication / reporting; 	
		 Monitoring, Supervision & Evaluation: 1. Conducting periodic field monitoring and assessing implementation of ESMP / mitigation measures by intervention 	
		 category; Monitoring the works of the contractors on social safeguard measures and execution of mitigation measures; Ensuring social monitoring in terms of inclusion, implementation of RAP, livelihood of the affected families, worker's condition etc. and compare the changes; 	
		 Support in developing disaggregated database and its analysis to track periodic changes; Facilitate in conducting social management audit during mid-term and end-line assessment; Coordinating with Social and Gender Specialist of DPMUs and reviewing the progress from time to time; Liaison with relevant Govt. agencies and addressing their quarries, if any; 	
		 Reporting: 1. Compilation of social development reports of DPMU and DPIUs; 2. Preparing social monitoring report for the project and its submission to PD-WBMIFMP / SPMU for onward sharing with the World Bank; 	
District (DPMU)	Environmental Specialist (Under PMC)	 Planning: 1. Preparation of site-specific plans on environmental aspects taking the nature of work in to account; 2. Providing inputs to contractors on environmental safeguard measures; 	APD- WBMIFMP

Project Level	Staff Position	Responsibility	Reporting To
		 Capacity Building: Facilitate in designing district level training programs, preparing discussion notes and curriculum; Preparation of training modules / manuals, if any, required for imparting capacity building training; Imparting training / facilitating training / capacity building of different stakeholders; Facilitate seminars / symposium / workshops etc. and appraising the audience on project specific environment management practices, key learning lessons etc. Documentation: Preparing case studies and learning lesson documents based on field visits; Developing different IEC materials on environment management and project specific safeguard measures; Conducting / support in conducting thematic studies / research on environmental aspects; Finalizing learning cases for publication / reporting; Monitoring, Supervision & Evaluation: Conducting field monitoring and assessing implementation of ESMP / mitigation measures by intervention category; Monitoring the works of the contractors on environment safeguard measures and execution of mitigation measures; Ensuring environmental monitoring in terms of soil testing, water testing, ambient air quality test, ambient noise quality test etc. and compare the changes; Support in conducting environment management audit during mid-term and end-line assessment; Coordinating with Environment Specialist of SPMUs and appraising the progress from time to time; Liaison with relevant Govt. agencies and addressing their quarries, if any; 	
		Preparing environment monitoring report for the DPMU and its submission to SPMU for review and finalization.	
	Social and Gender Development Specialist (Under PMC)	 Planning: Preparation of site-specific plans on social aspects taking the nature of work in to account; Providing inputs to contractors on social safeguard measures, inclusion of tribal, female works and their safety measures etc.; Discussing with RAP implementing agencies (DLC / BLC) and ensuring coverage of all the project affected families; 	APD- WBMIFMP
		 Capacity Building: Facilitate in designing district level training programs, preparing discussion notes and curriculum; Preparation of training modules / manuals, if any, required for imparting capacity building training; Imparting training / facilitating training / capacity building of different stakeholders; Facilitate seminars / symposium / workshops etc. and appraising the audience on project specific social safeguard measures, key learning lessons etc.; Documentation: 	

Project Level	Staff Position	Responsibility	Reporting To
		1. Preparing case studies and learning lesson documents based on field visits;	
		Developing different IEC materials on social safeguard measures of the project;	
		3. Conducting / support in conducting thematic studies / research on social issues, project benefits in addressing social	
		development etc.;	
		4. Finalizing learning cases for publication / reporting;	
		Monitoring, Supervision & Evaluation:	
		1. Conducting field monitoring and assessing implementation of ESMP / mitigation measures by intervention category;	
		2. Development and management of disaggregated database by sex, social groups, economic groups etc.	
		3. Monitoring the works of the contractors on social safeguard measures and execution of mitigation measures;	
		4. Coordinating with Social cum Gender Development Specialist of SPMUs and appraising the progress from time to time;	
		5. Liaison with relevant Govt. agencies and addressing their quarries, if any;	
		Reporting:	
		Preparing social monitoring report for the DPMU and its submission to APD-WBMIFMP and to SPMU for review and	
		finalization.	

Chapter 15: Budget for ESMP Implementation

SN Budget Heads	Unit	Qt.	Unit	Qt.	Unit Cost	Total Cost	Reference
A Regulatory Clearance							
Consent for establishment of diesel generator and etc. (to b			Lumpsum			18,00,000	Built into project cost
Permission for tree cutting		······································	Lumpsum			6,40,000	Built into project cost
B Workers Safety and Construct	ion Camp						
Camp establishment						40,00,000	Built into project cost
(to be built into Contractor's c	ontract specifications)						
Workers EHS Measures						67,50,000	Built into project cost
C Compensatory plantation		3720	Nos.		3,000	1,18,20,000	Included in Provisional Sum
D Waste Management							
Disposal of desilted material (Except Mundeswari River)	4290236	Cum		113	48,47,96,668	
Vegitation waste			Lumpsum				Built into project cost
Disposal of C&D Waste		558863	Cum		111	6,20,33,793	Built into project cost
E Environmental Quality Monit	oring by Contractor		Lumpsum			25,50,000	Built into project cost
Environmental Quality Monit	oring by M&E agency	3	Times		10,74,833		Built into M&E cost
EQM of other parameters			Lumpsum			40,00,000	Built into project cost
Post Project EQM (2 Years)		2	Times/ Year	47	30,000	28,20,000	
F Human Resource							
SPMU-Social & Gender Expe	rt No.	-	Month	60	y y		
SPMU-Environment Expert	No.		Month	60	1 1		
DPMU-Social & Gender Asst			Month	60	,	, ,	
DPMU-Environment Asst.	No.	2	Month	60	75,000		
Sub-Total						3,60,00,000	
G Capacity Building							
Training with Refresher							
SPMU	Days		Person	6	-)		Built into project cost
DPMU	Days		Person	15	/		Built into project cost
DPIU	Days		Person	25	2,000		Built into project cost
Contractors	Days		Person	75	1,000		Built into project cost
Farmers / FPO training on IPI	NM Days	3	Person	5000	500	75,00,000	Built into project cost

SN	Budget Heads	Unit	Qt.	Unit	Qt.	Unit Cost	Total Cost	Reference
	Sub-Total						82,67,500	
	Exposure							
	SPMU	Days	5	Person	6	5,000		Built into project cost
	DPMU	Days		Person	5	3,500		Built into project cost
	SPIU	Days	5	Person	5	3,500		Built into project cost
	FPOs	Days	2	Person	25	3,000		Built into project cost
	Lead Farmers	Days	3	Person	500	1,500		Built into project cost
	Sub-Total						27,25,000	
	Demonstration							
	INM	No.	25	Blocks	41	15,000	1,53,75,000	Built into project cost
	IPM	No.	25	Blocks	41	15,000	1,53,75,000	Built into project cost
	Climate Resilient Farming Tech.	No.	50	Blocks	41	15,000	3,07,50,000	Built into project cost
	Sub-Total						6,15,00,000	
Η	Awareness Drive							
	Workers / Labour Force	No.	2	Camps	41	15,000	12,30,000	Built into project cost
	Villages / Community	No.	5	Blocks	41	25,000		Built into project cost
	IEC Materials	No.	3	Сору	50,000	10	15,00,000	Built into project cost
	Sub-Total						78,55,000	
Ι	EMR report preparation	Quarter	2	Year/ Package	5	1,20,000	2,40,00,000	
	Environment & Social Audit	No.	2	Times		80,00,000	1,60,00,000	
	Sub-Total						4,00,00,000	
	Grand Total						74,77,52,661	

Note: Budget for disposal of desilted material of Mundeswari river, dewatering of desilted material is not included as cost already included in main project cost